Authorities and References

This section lists references used to prepare the Fulton County HMP. Existing plans and studies were reviewed and integrated into the HMP.

Federal

- Bureau of Land Management (BLM). "Abandoned Mine Site Inventory." Accessed 2014. <u>http://www.blm.gov/wo/st/en/prog/more/Abandoned_Mine_Lands/abandoned_mine_site.ht</u> <u>ml</u>.
- 2. Bureau of Transportation Statistics. <u>http://www.bts.gov</u>.
- 3. Federal Aviation Administration. <u>http://www.faa.gov</u>.
- 4. Federal Emergency Management Agency (FEMA). <u>http://www.fema.gov</u>.
- 5. FEMA. Disaster Mitigation Act of 2000. Public Law 106-390, 106th Congress. October 30, 2000.
- 6. FEMA. FEMA's Local Hazard Mitigation Plan Review Crosswalk.
- 7. FEMA. Multi-Hazard Identification and Risk Assessment Report.
- 8. FEMA. *National Flood Insurance Program*. Federal Insurance and Mitigation Administration. Program Description. August 1, 2002. <u>www.fema.gov/business/nfipl</u>.
- 9. FEMA. Planning for Post-Disaster Recovery and Reconstruction (American Planning Association).
- 10. FEMA. Post-Disaster Hazard Mitigation Planning Guidance for State and Local Governments.
- 11. FEMA. "Robert T. Stafford Disaster Relief and Emergency Assistance Act of 1988." Amended by Public Law 106-390. October 30, 2000.
- 12. FEMA. State and Local Mitigation Planning How-to Guide (FEMA 386-Series).
- Federal Energy Regulatory Commission. "Dam Safety Performance Monitoring Program." January 1, 2005. Accessed January 20, 2015. <u>http://ferc.gov/industries/hydropower/safety/guidelines/eng-guide/chap14.pdf</u>.
- 14. National Highway Traffic Safety Administration (NHTSA). *Fatality Analysis Reporting System* (*FARS*). Accessed 2014. <u>http://www.nhtsa.gov/FARS</u>.
- National Oceanic and Atmospheric Administration (NOAA). "The Online Tornado FAQ." Storm Prediction Center (SPC). Last Modified 25 January 25, 2015. Accessed 2015. <u>http://www.spc.noaa.gov/faq/tornado/#The %20Basics</u>.
- NOAA. "Annual Average Number of Tornadoes by State." Storm Prediction Center (SPC) Warning Coordination Meteorologist (WCM) Page. Last Modified January 12, 2015. Accessed 2015. <u>http://www.spc.noaa.gov/wcm/</u>.



- 17. NOAA. Enhanced F Scale for Tornado Damage. SPC. Date Unknown. Accessed 2014. <u>http://www.spc.noaa.gov/faq/tornado/ef-scale.html</u>.
- 18. NOAA. National Climatic Data Center. http://www.ncdc.noaa.gov/oa/ncdc.html.
- 19. National Transportation Safety Board (NTSB). Data and Statistics. 2012. Accessed 2014. <u>http://www.ntsb.gov/data/index.html</u>.
- 20. National Weather Service (NWS). "Remnants of Hurricanes and Tropical Storms that have brought Rainfall to the Region." Pittsburgh, PA Service Forecast Office. December 4, 2012. Accessed 2014. <u>http://www.erh.noaa.gov/pbz/hurricane.htm</u>.
- 21. NWS. National Oceanic and Atmospheric Administration (NOAA). *Flood Safety*. Last Modified July 5, 2011. Accessed 2014. <u>http://www.nws.noaa.gov/floodsafety/</u>.
- 22. U.S. Army Corps of Engineers (USACE). *Ice Jam Database, Bulletins and Surveys*. Cold Regions Research and Engineering Laboratory (CRREL). Last Modified 2014. Accessed 2014. <u>https://rsgis.crrel.usace.army.mil/icejam/</u>.
- 23. U.S. Census Bureau. *Fulton County Quick Facts.* <u>http://quickfacts.census.gov/qfd/states/42/42057.html</u>.
- 24. U.S. Census Bureau. Selected Economic Characteristics American Community Survey 5-Year Estimates, Fulton County. <u>www.census.gov</u>.
- 25. U.S. Census Bureau, Summary File 1 (SF 1) and Summary File 3 (SF 3), Fulton County. www.census.gov.
- 26. U.S. Department of Agriculture (USDA). Cause of Loss Historical Data Files. 2014. Accessed 2014. <u>http://www.rma.usda.gov/data/cause.html</u>.
- 27. U.S. Department of Homeland Security, National Infrastructure Protection Plan, 2006.
- 28. U.S. Environmental Protection Agency (EPA). http://www.epa.gov.
- 29. U.S. Department of Commerce. Bureau of the Census. http://www.census.gov.
- 30. U.S. Forestry Service. <u>http://www.fs.fed.us/</u>.
- 31. U.S. Geological Survey (USGS). www.usgs.gov.
- 32. USGS. Earthquake Hazards Program. "Did You Feel It?" Last Modified February 5, 2014. Accessed 2014. <u>http://earthquake.usgs.gov/earthquakes/dyfi/</u>.
- 33. USGS. Earthquake Hazards Program. Earthquake Glossary. Last Modified July 18, 2012. Accessed 2014. <u>http://earthquake.usgs.gov/learn/glossary/</u>.
- 34. U.S. Department of Transportation. http://www.dot.gov/.



State

- Pennsylvania Department of Community and Economic Development. 2005 Land Use and Growth Management Report, Community and Regional Profiles, Fulton County. <u>http://www.newpa.com/get-local-gov-support/community-planning/land-use-reports/state-land-use-report-and-05-report</u>.
- 2. Pennsylvania Department of Conservation and Natural Resources. http://www.dcnr.state.pa.us.
- 3. Pennsylvania Department of Conservation and Natural Resources. *Pennsylvania Groundwater Information System*. <u>http://www.dcnr.state.pa.us/topogeo/groundwater/pagwis/index.htm</u>.
- 4. Pennsylvania Department of Environmental Protection (PADEP). <u>http://www.depweb.state.pa.us/dep/site/default.asp</u>.
- PADEP. Drought Archive. 2014. Accessed 2014 <u>http://www.portal.state.pa.us/portal/server.pt/community/archives/21267.</u>
- 6. PADEP. Manure Spill Complain in Ayr Township. General Inspection Report. 15 July 2004.
- PADEP. Guidelines for Developing an Emergency Action Plan for Hazard Potential Category 1, 2, & 3 Dams. January 2009. Accessed 2014. <u>http://www.elibrary.dep.state.pa.us/dsweb/Get/Document-85725/3140-BK-DEP1956.pdf</u>.
- 8. Pennsylvania Department of Transportation (PENNDOT). http://www.dot.state.pa.us/.
- PENNDOT. 2006 Pennsylvania Crash Facts and Statistics; Pennsylvania County Crashes. Bureau of Highway Safety and Traffic Engineering. <u>http://www.dot.state.pa.us/Internet/Bureaus/pdBHSTE.nsf/InfoFb06</u>.
- 10. PENNDOT. 2013 Pennsylvania Crash Facts and Statistics; Pennsylvania County Crashes. Bureau of Highway Safety and Traffic Engineering. http://www.dot.state.pa.us/Internet/Bureaus/pdBHSTE.nsf/InfoFb13.
- PENNDOT. 2035 Intercity Passenger and Freight Rail Plan. Pennsylvania Bureau of Rail Freight, Ports, and Waterways. Accessed 2014. <u>http://www.dot.state.pa.us/Internet/Bureaus/pdBRF.nsf/RailFreightHomepage?OpenFrame Set&frame=main&src=RailPlan2035</u>.
- 12. PENNDOT. Pennsylvania Bureau of Aviation. <u>http://www.dot.state.pa.us/Internet/Bureaus/pdBOA.nsf/AviationHomepage?openframe set</u>.
- 13. Pennsylvania Emergency Management Agency (PEMA). http://www.pema.state.pa.us.
- 14. PEMA. Commonwealth of Pennsylvania's All-Hazard Mitigation Planning Standard Operating Guide. October 2013. <u>http://www.pema.pa.gov/responseandrecovery/Disaster-Assistance/Documents/PA%20HMP%20Standard%20Operating%20Guide.pdf</u>.
- 15. PEMA. *Pennsylvania 2013 Standard State All-Hazard Mitigation Plan*. October 2013. <u>http://www.pema.pa.gov/responseandrecovery/Disaster-</u>



Assistance/Documents/General%20Mitigation%20Forms%20and%20Information/Pennsylvania %20State%20Hazard%20Mitigation%20Plan%20-%20Oct%2031%202013.pdf.

- 16. PEMA. Pennsylvania Emergency Incident Reporting System (PEIRS). <u>https://www.peirs.state.pa.us/</u>.
- 17. Pennsylvania Emergency Management Services Code. Title 35, Pa C.S. Section 101.
- 18. Pennsylvania General Assembly. *Pennsylvania Municipalities Planning Code of 1968*, Act 247 as reenacted and amended by Act 170 of 1988.
- 19. Pennsylvania State Data Center. Pennsylvania Stormwater Management Act of October 4, 1978. P.L. 864, No. 167. <u>http://www.pasdc.hbg.psu.edu</u>.

Local

- 1. Fulton County Board of Commissioners. "Fulton County Hazardous Materials Transportation Commodity Flow Study." February 28, 1997.
- 2. Fulton County Emergency Management Agency. "Hazard Vulnerability Analysis." March 2004.
- 3. Fulton County Planning Commission. "Fulton County, Pennsylvania Comprehensive Plan: A Planning Guide for the 21st Century." May 16, 2000.
- 4. Fulton County Planning Commission. "Moving Fulton Forward: A Joint Comprehensive Plan for Fulton County." January 2007.

Other

- 1. Association of State Dam Safety Officials. Dam Safety 101. 2013. http://www.damsafety.org/.
- 2. Belisle, Richard F. *Extent of Damage Uncertain from Manure Spill*. Herald-Mail.com. 4 April 2002. <u>http://articles.herald-mail.com/2002-04-04/news/25115272_1_manure-spill-pit-environmental-protection-officials</u>.
- 3. Center for Rural Pennsylvania. "Fulton County Profile." <u>http://www.ruralpa2.org/county_profiles.cfm</u>.
- 4. Cowans Gap Dam Emergency Action Plan (EAP). October 24, 2008.
- 5. Cova, T.J. and Conger S. *Handbook of Transportation Engineering*. "Transportation Hazards." M. Kutz (ed.), McGraw Hill, New York, pp. 17.1-17.24. 2004.
- 6. Henry, Greg. Valley Rural Electric. Interview. April 7, 2003.
- 7. Hixon, Christopher D. Allegheny Power. Interview. June 3, 2003.
- Hook, Jim. Manure Spill from McConnellsburg Area Farm Blamed for Killing More Than a Thousand Fish. Chambersburg Public Opinion. 25 November 2009. http://www.publicopiniononline.com/ci_13863079.



- 9. Huntingdon-Bedford-Fulton Area Agency on Aging. 2014. http://hbfaaa.org/.
- Illinois Association for Floodplain and Stormwater Management. Natural Aspects of Flooding: Part 1 Flooding and Floodplain Management. Section 1. March 2006. Accessed 2012 <u>http://www.illinoisfloods.org/documents/home_study_course/1%20Natural%20Aspects%20of%20Flooding.pdf</u>.
- 11. Interstate Commission on the Potomac River Basin. June 2004. http://www.potomacriver.org.
- 12. Knowledge Center. November 2014. http://www.knowledge-center.com/.
- 13. Krasner, H. *The Causes of Aircraft Accidents: Why do Planes Crash; What are the Common Reasons?* 2009. Accessed 2014. <u>http://www.suite101.com/content/the-causes-of-aircraftaccidents-a96858#ixzz17K9dhvFt</u>.
- 14. Kurtz, Thomas. *Intergovernmental Cooperation Handbook*. 4th ed. Pennsylvania: Department of Community and Economic Development. 1997.
- Lamont-Doherty Cooperative Seismographic Network. Lamont-Doherty Cooperative Seismographic Network. January 1, 2005. Accessed January 20, 2015. <u>http://www.ldeo.columbia.edu/LCSN/index.php</u>.
- 16. Meadow Grounds Dam Emergency Action Plan (EAP). April 2012.
- 17. National Fire Protection Association (NFPA). NFPA 1600: Standard on Disaster/Emergency Management and Business Continuity Programs. 2004.
- 18. NYCEM. New York City Area Consortium for Earthquake Loss Mitigation. January 1, 2015. Accessed January 20, 2015. <u>http://www.nycem.org/</u>.
- New York City Office of Emergency Management (NYCOEM). NYC Hazards: Coastal Storm Basics. Date Unknown. Accessed 2014. <u>http://www.nyc.gov/html/oem/html/hazards/storms_terms.shtml</u>.
- New York State Disaster Preparedness Commission (NYSDPC). "Draft 2011 New York State Standard Multi-Hazard Mitigation Plan." New York State Emergency Management Office (NYSEMO). 2011.
- 21. Northern Virginia Regional Commission (NVRC). "Northern Virginia Regional Hazard Mitigation Plan." March 2006. Accessed 2012. <u>http://www.novaregion.org/index.aspx?NID=661</u>.
- 22. Piggott, R.J. and P. Eynon. "Ground Movements Arising from the Presence of Shallow Abandoned Mineworkings." Large Ground Movements and Structures. 1978. London: Pentech Press, pp. 749-780.
- 23. Replogle, William. PENNDOT. Interview. May 9, 2003.
- Rotz-Mountz, Chanin. Fines Levied for Fish Kill, Water Contamination. Fulton County News. 11 March 2010. <u>http://www.fultoncountynews.com/news/2010-03-</u> <u>11/Front_Page/Fines_Levied_For_Fish_Kill_Water_Contamination.html</u>.



- 25. Shedlock and Pakiser. "Earthquakes." January 1, 1997. Accessed January 1, 2015. <u>http://pubs.usgs.gov/gip/earthq1/</u>.
- Shortle, J. et al. Environment and Natural Resources Institute The Pennsylvania State University. "Pennsylvania Climate Impact Assessment Report to the Department of Environmental Protection." 2009.
- 27. Smith, Richard. Frontier Communications. Interview. April 16, 2003.
- 28. So, Frank S., and Judith Getzels, eds. *The Practice of Local Government Planning*. 2nd ed. Washington, D.C.: International City Management Association, 1988.
- 29. South Central Mountains Counter Terrorism Task Force. "Regional Response Plan." 2002.
- 30. Southern Alleghenies Planning and Development Commission. "Long Range Transportation Policy Document for Bedford, Huntingdon, and Fulton Counties." 2003.
- 31. Sprint. Interview. April 3, 2003.
- 32. Strait, Doris. McConnellsburg Sewerage Authority. Interview. April 3, 2003.
- 33. Susquehanna River Basin Commission. "2003 Annual Report." June 2004.
- 34. Susquehanna River Basin Commission. June 2004. www.srbc.net.
- 35. Temple University, University of Pittsburgh, Pennsylvania State University. *The Atlas of Pennsylvania*. Temple University Press: Philadelphia, 1989.
- 36. Toll-Free Airline. "Airports by State: Pennsylvania." http://www.tollfreeairline.com/.
- 37. The Tornado Project. *The Fujita Scale*. Date Unknown. Accessed 2012. <u>http://www.tornadoproject.com/fscale/fscale.htm</u>.
- University of Wisconsin Madison (SILVIS Lab). The Wildland Urban Interface (version 3). Date Unknown. Accessed July 2012. <u>http://silvis.forest.wisc.edu/maps/wui</u>.
- 39. Valentine, Doug. *Conservation Corner*. Fulton County News. 19 November 2009. <u>http://www.fultoncountynews.com/news/2009-11-19/Features/Conservation_Corner.html</u>.
- 40. Valley-Hi Dam Emergency Action Plan (EAP). October 18, 2010.



LOCAL MITIGATION PLAN REVIEW TOOL

The *Local Mitigation Plan Review Tool* demonstrates how the Local Mitigation Plan meets the regulation in 44 CFR §201.6 and offers States and FEMA Mitigation Planners an opportunity to provide feedback to the community.

- The <u>Regulation Checklist</u> provides a summary of FEMA's evaluation of whether the Plan has addressed all requirements.
- The <u>Plan Assessment</u> identifies the plan's strengths as well as documents areas for future improvement.
- The <u>Multi-jurisdiction Summary Sheet</u> is an optional worksheet that can be used to document how each jurisdiction met the requirements of the each Element of the Plan (Planning Process; Hazard Identification and Risk Assessment; Mitigation Strategy; Plan Review, Evaluation, and Implementation; and Plan Adoption).

The FEMA Mitigation Planner must reference this *Local Mitigation Plan Review Guide* when completing the *Local Mitigation Plan Review Tool*.

Jurisdiction: Fulton County, Pennsylvania	Title of Plan: Fulton County Hazard Mitigation Plan		Date of Plan: August 2015	
Local Point of Contact:		Address:		
Mary K. Seville		219 N. Second St., Suite 102		
Title:		McConnellsburg, PA 17233		
Planning/Mapping Director				
Agency:				
Fulton County Planning Commissi	on			
Phone Number:		E-Mail:		
717-485-3717		mkseville@co.fu	lton.pa.us	

State Reviewer:	Title:	Date:
Ernest Szabo	State HM Planner	25 June 2015

FEMA Reviewer: Tess Grubb	Title: Lead Community Planner	Date:
Date Received in FEMA Region 3		
Plan Not Approved		
Plan Approvable Pending Adoption		
Plan Approved		

SECTION 1: REGULATION CHECKLIST

INSTRUCTIONS: The Regulation Checklist must be completed by FEMA. The purpose of the Checklist is to identify the location of relevant or applicable content in the Plan by Element/sub-element and to determine if each requirement has been 'Met' or 'Not Met.' The 'Required Revisions' summary at the bottom of each Element must be completed by FEMA to provide a clear explanation of the revisions that are required for plan approval. Required revisions must be explained for each plan sub-element that is 'Not Met.' Sub-elements should be referenced in each summary by using the appropriate numbers (A1, B3, etc.), where applicable. Requirements for each Element and sub-element are described in detail in this *Plan Review Guide* in Section 4, Regulation Checklist.

ELEMENT A. PLANNING PROCESS A1. Does the Plan document the planning process, including how it x was prepared and who was involved in the process for each X jurisdiction? (Requirement \$201.6(c)(1)) X A2. Does the Plan document an opportunity for neighboring x communities, local and regional agencies involved in hazard x mitigation activities, agencies that have the authority to regulate X development as well as other interests to be involved in the x planning process? (Requirement \$201.6(b)(2)) X A3. Does the Plan document how the public was involved in the x s201.6(b)(1)) X A4. Does the Plan describe the review and incorporation of existing X plans, studies, reports, and technical information? (Requirement X s201.6(b)(3)) X A5. Is there discussion of how the community(ies) will continue X public participation in the plan maintenance process? (Requirement X s201.6(c)(4)(iii)) X A6. Is there a description of the method and schedule for keeping X mitigation plan within a 5-year cycle? (Requirement \$201.6(c)(4)(i)) X	Location in Plan		Not
A1. Does the Plan document the planning process, including how it was prepared and who was involved in the process for each jurisdiction? (Requirement §201.6(c)(1))XA2. Does the Plan document an opportunity for neighboring communities, local and regional agencies involved in hazard 	(section and/or	Met	Met
was prepared and who was involved in the process for each jurisdiction? (Requirement §201.6(c)(1))XA2. Does the Plan document an opportunity for neighboring communities, local and regional agencies involved in hazard mitigation activities, agencies that have the authority to regulate development as well as other interests to be involved in the planning process? (Requirement §201.6(b)(2))XA3. Does the Plan document how the public was involved in the planning process during the drafting stage? (Requirement \$201.6(b)(1))XA4. Does the Plan describe the review and incorporation of existing plans, studies, reports, and technical information? (Requirement \$201.6(b)(3))XA5. Is there discussion of how the community(ies) will continue public participation in the plan maintenance process? (Requirement \$201.6(c)(4)(iii))XA6. Is there a description of the method and schedule for keeping the plan current (monitoring, evaluating and updating the mitigation plan within a 5-year cycle)? (Requirement §201.6(c)(4)(i))X			
communities, local and regional agencies involved in hazard mitigation activities, agencies that have the authority to regulate development as well as other interests to be involved in the planning process? (Requirement §201.6(b)(2))XA3. Does the Plan document how the public was involved in the planning process during the drafting stage? (Requirement \$201.6(b)(1))XA4. Does the Plan describe the review and incorporation of existing plans, studies, reports, and technical information? (Requirement \$201.6(b)(3))XA5. Is there discussion of how the community(ies) will continue public participation in the plan maintenance process? (Requirement \$201.6(c)(4)(iii))XA6. Is there a description of the method and schedule for keeping the plan current (monitoring, evaluating and updating the mitigation plan within a 5-year cycle)? (Requirement \$201.6(c)(4)(ii))X		х	
planning process during the drafting stage? (Requirement §201.6(b)(1))XA4. Does the Plan describe the review and incorporation of existing plans, studies, reports, and technical information? (Requirement §201.6(b)(3))XA5. Is there discussion of how the community(ies) will continue public participation in the plan maintenance process? (Requirement §201.6(c)(4)(ii))XA6. Is there a description of the method and schedule for keeping the plan current (monitoring, evaluating and updating the mitigation plan within a 5-year cycle)? (Requirement §201.6(c)(4)(i))X		х	
plans, studies, reports, and technical information? (Requirement X §201.6(b)(3)) X A5. Is there discussion of how the community(ies) will continue X public participation in the plan maintenance process? (Requirement X §201.6(c)(4)(iii)) X A6. Is there a description of the method and schedule for keeping X the plan current (monitoring, evaluating and updating the X mitigation plan within a 5-year cycle)? (Requirement §201.6(c)(4)(i)) X		х	
public participation in the plan maintenance process? (Requirement §201.6(c)(4)(iii))XA6. Is there a description of the method and schedule for keeping the plan current (monitoring, evaluating and updating the mitigation plan within a 5-year cycle)? (Requirement §201.6(c)(4)(i))X		х	
the plan current (monitoring, evaluating and updating the mitigation plan within a 5-year cycle)? (Requirement §201.6(c)(4)(i))X		х	
		х	
ELEMENT A: REQUIRED REVISIONS			
ELEMENT A: REQUIRED REVISIONS			Plan (section and/or Met X X X X X X X X X X X X X X X X X X

1. REGULATION CHECKLIST Regulation (44 CFR 201.6 Local Mitigation Plans)	Location in Plan	Mat	Not Met
ELEMENT B. HAZARD IDENTIFICATION AND RISK ASSESS	(section and/or	Met	Met
B1. Does the Plan include a description of the type, location, and extent of all natural hazards that can affect each jurisdiction(s)? (Requirement §201.6(c)(2)(i))			Х
B2. Does the Plan include information on previous occurrences of hazard events and on the probability of future hazard events for each jurisdiction? (Requirement §201.6(c)(2)(i))		х	
B3. Is there a description of each identified hazard's impact on the community as well as an overall summary of the community's vulnerability for each jurisdiction? (Requirement §201.6(c)(2)(ii))		х	
B4. Does the Plan address NFIP insured structures within the		NA,	
jurisdiction that have been repetitively damaged by floods? (Requirement §201.6(c)(2)(ii))		not rep loss in county	

ELEMENT B: REQUIRED REVISIONS

- 1. Clarify what local GIS data layers were used for this plan update.
 - a. Additional information on local layers has been added to the "Tools" section, beginning on p. 4.1-1, in Section 4.1 "Methodology and Tools."
- 2. Page 2-10 indicates Growth Areas in the county related to hazard areas, suggest mapping these areas to visually show mapped hazard areas relative to defined growth areas.
 - a. Figures 2-6 to 2-12 (pages 2-12 to 2-18) show the growth areas in the County, with the hazard areas overlayed on top. Figure 2-6 is a County level map, and the rest of the figures are focused on each growth area in the County. The flood hazard area is easier to see in the more detailed growth area maps due to the small amount of floodplain land in Fulton County.
- 3. Page 2-15, clarify number of beds for each shelter noted on the page.
 - a. Added capacity for each shelter and clarifying language on pages 2-21 and 2-22.
- 4. Page 2-17, clarify if schools are also used as shelters.
 - a. Added language to clarify. The Township school districts are used as shelters (p. 2-21 and 2-22, section 2.5.1.3).
- 5. Determine resources at school when used as shelters. For example have resources and facilities to feed X number, resources to sleep X number of people when used as a shelter. Or include general paragraph to incudes information on facility used during a disaster.
 - a. Added language to clarify beginning on p. 2-21, section 2.5.1.3.
- 6. Page 2-16, clarify number of beds or residents in nursing homes.
 - a. Added language to clarify. Only have capacity/bed number for two facilities (p 2-23).
- 7. In the drought section, include number of customer for each municipal water supply company.
 a. Added to Page 6, Table 4.3.2-1.
- 8. Clarify the backup supplies for municipal water systems.
 - a. Added to Page 6, Table 4.3.2-1.
- 9. For the dam profile, include inundation maps for high hazard dams.
 - a. Added clarifying language to page 4.3.1-2 of the Dam Failure profile (under the PA DEP subsection. County only has paper copies, not digital ones. A related mitigation action has been added to Section 6 and Appendix I.
- 10. Include vulnerable population information for dam failures.
 - a. Addressed in second paragraph under Section 4.3.1.5 Vulnerability Assessment (p.7).
 - b. The number of vulnerable structures/homes and residents based off EAP inundation estimates is included here.
- 11. For the drought section include acres of crops in the county
 - a. Addressed in Table 4.3.2-9, which includes acres and market value of crops.
- 12. For the drought section, include animal herd operation information.
 - a. Addressed in introductory text (next to introductory crop loss table text) and in Table 4.3.2-10. Includes information on livestock in County and market value.
- 13. Clarify the drainage areas for the Potomac and Juniata River, and map these watersheds.
 - a. Clarifying language and mapping has been added to the Flood profile. Text begins on bottom of page 4.3.5-1, and figure is on following page.
 - b. Figure 4.3.5-1 contains an overlay of the subwatersheds with the outline of the two major watersheds (Potomac and Juniata/Susquehanna) laid on top. It also contains the critical facilities in the County.
- 14. Clarify the flood vulnerable structures based on watershed and jurisdictional boundaries.
 - a. Please refer to Tables 4.3.5-9 and 4.3.5-10 for this information (page 4.3.5-20 in the Flood profile). The first table contains information by watershed and the second table contains information by municipality/jurisdictional boundary.
- 15. Appendix f, should be placed in the flood section of the plan.
 - a. Completed. This is included in both the flood section and as a separate appendix for ease of reference.

1. REGULATION CHECKLIST	Location in		
	Plan		Not
Regulation (44 CFR 201.6 Local Mitigation Plans)16. Place vulnerable structures on the flood maps in appendix F.	(section and/or	Met	Met
a. Structures have been added to flood maps in appendix F.	e county flood man o	n nage A	3 5-7
municipal flood maps beginning on page 4.3.5-26, and		ii puge 4	.5.57,
17. Clarify table 4.3.5-5 states displaced households as 614, while t		46 displa	iced
people.		•	
 Added language to clarify difference between tables in on page 4.3.5-17. 	mmediately prior to	Table 4.3	.5-5,
 Page 4.3.5-17 has "error! Reference source not found". This of a. Addressed. 	ccurs in several place	·S.	
19. Table 4.3.5-6 indicates % of land in SFHA, if possible, determine	e % of land is SFHA in	ı designa	ted
growth areas from section 2-10.			
a. Table 4.3.5-7 in the Flood profile (on page 4.3.5-18) have requested information.	as been added and co	ontains t	he
20. Clarify why 2010 census population data was not used in the H	-		
a. Clarifying language has been added under Section 4.3.	.5.5.2 (Data and Met	hodology	/) at
the bottom of page 4.3.5-15.	dings form radon so	maling	
 In the Radon section, clarify if the EPA has specific data and reaconducted in the county. 	adings form radon sa	mpling	
a. Addressed on page 6. The only information located fro	om FPA specifically is	that the	
County exceeds 4 pCi/L.			
b. The 2013 PA HMP state map for radon hazard areas w	ith Fulton County hi	ghlighted	l is on
page 4.3.8-3.			
ELEMENT C. MITIGATION STRATEGY			
C1. Does the plan document each jurisdiction's existing authorities,			
policies, programs and resources and its ability to expand on and			
improve these existing policies and programs? (Requirement			Х
§201.6(c)(3))			X
			X
C2. Does the Plan address each jurisdiction's participation in the		Х	X
C2. Does the Plan address each jurisdiction's participation in the NFIP and continued compliance with NFIP requirements, as		х	x
C2. Does the Plan address each jurisdiction's participation in the NFIP and continued compliance with NFIP requirements, as appropriate? (Requirement §201.6(c)(3)(ii))			×
C2. Does the Plan address each jurisdiction's participation in the NFIP and continued compliance with NFIP requirements, as appropriate? (Requirement §201.6(c)(3)(ii)) C3. Does the Plan include goals to reduce/avoid long-term		x	×
C2. Does the Plan address each jurisdiction's participation in the NFIP and continued compliance with NFIP requirements, as appropriate? (Requirement §201.6(c)(3)(ii)) C3. Does the Plan include goals to reduce/avoid long-term vulnerabilities to the identified hazards? (Requirement			×
C2. Does the Plan address each jurisdiction's participation in the NFIP and continued compliance with NFIP requirements, as appropriate? (Requirement §201.6(c)(3)(ii)) C3. Does the Plan include goals to reduce/avoid long-term vulnerabilities to the identified hazards? (Requirement §201.6(c)(3)(i))		X	×
C2. Does the Plan address each jurisdiction's participation in the NFIP and continued compliance with NFIP requirements, as appropriate? (Requirement §201.6(c)(3)(ii)) C3. Does the Plan include goals to reduce/avoid long-term vulnerabilities to the identified hazards? (Requirement §201.6(c)(3)(i)) C4. Does the Plan identify and analyze a comprehensive range of			×
C2. Does the Plan address each jurisdiction's participation in the NFIP and continued compliance with NFIP requirements, as appropriate? (Requirement §201.6(c)(3)(ii)) C3. Does the Plan include goals to reduce/avoid long-term vulnerabilities to the identified hazards? (Requirement §201.6(c)(3)(i)) C4. Does the Plan identify and analyze a comprehensive range of specific mitigation actions and projects for each jurisdiction being		X	×
C2. Does the Plan address each jurisdiction's participation in the NFIP and continued compliance with NFIP requirements, as appropriate? (Requirement §201.6(c)(3)(ii)) C3. Does the Plan include goals to reduce/avoid long-term vulnerabilities to the identified hazards? (Requirement §201.6(c)(3)(i)) C4. Does the Plan identify and analyze a comprehensive range of		X	×
 C2. Does the Plan address each jurisdiction's participation in the NFIP and continued compliance with NFIP requirements, as appropriate? (Requirement §201.6(c)(3)(ii)) C3. Does the Plan include goals to reduce/avoid long-term vulnerabilities to the identified hazards? (Requirement §201.6(c)(3)(i)) C4. Does the Plan identify and analyze a comprehensive range of specific mitigation actions and projects for each jurisdiction being considered to reduce the effects of hazards, with emphasis on new 		X	×
 C2. Does the Plan address each jurisdiction's participation in the NFIP and continued compliance with NFIP requirements, as appropriate? (Requirement §201.6(c)(3)(ii)) C3. Does the Plan include goals to reduce/avoid long-term vulnerabilities to the identified hazards? (Requirement §201.6(c)(3)(i)) C4. Does the Plan identify and analyze a comprehensive range of specific mitigation actions and projects for each jurisdiction being considered to reduce the effects of hazards, with emphasis on new and existing buildings and infrastructure? (Requirement 		X	X
 C2. Does the Plan address each jurisdiction's participation in the NFIP and continued compliance with NFIP requirements, as appropriate? (Requirement §201.6(c)(3)(ii)) C3. Does the Plan include goals to reduce/avoid long-term vulnerabilities to the identified hazards? (Requirement §201.6(c)(3)(i)) C4. Does the Plan identify and analyze a comprehensive range of specific mitigation actions and projects for each jurisdiction being considered to reduce the effects of hazards, with emphasis on new and existing buildings and infrastructure? (Requirement §201.6(c)(3)(ii)) C5. Does the Plan contain an action plan that describes how the actions identified will be prioritized (including cost benefit review), 		x	×
C2. Does the Plan address each jurisdiction's participation in the NFIP and continued compliance with NFIP requirements, as appropriate? (Requirement §201.6(c)(3)(ii)) C3. Does the Plan include goals to reduce/avoid long-term vulnerabilities to the identified hazards? (Requirement §201.6(c)(3)(i)) C4. Does the Plan identify and analyze a comprehensive range of specific mitigation actions and projects for each jurisdiction being considered to reduce the effects of hazards, with emphasis on new and existing buildings and infrastructure? (Requirement §201.6(c)(3)(ii)) C5. Does the Plan contain an action plan that describes how the		x	×

1. REG	GULATION CHECKLIST	Location in					
	tion (44 CFR 201.6 Local Mitigation Plans)	Plan	Mot	Not			
	es the Plan describe a process by which local governments	(section and/or	Met	Met X			
	egrate the requirements of the mitigation plan into other			^			
	g mechanisms, such as comprehensive or capital						
improvement plans, when appropriate? (Requirement							
	(c)(4)(ii))						
ELEME	NT C: REQUIRED REVISIONS	•		•			
1.	Jurisdictions who have designated growth areas in SFHA sho	•	-				
	these areas. Items to consider include: higher regulatory sta			, or			
	designating alternate areas for growth areas outside the curr						
	a Appropriate mitigation actions have been added to						
2.	Actions 2.A.1 and 2.A.2 (new strategy FC-26, FC-27) are curre						
	a. Actions have been reworded to clarify compliance a						
2	District support with education and enforcement (ir						
3.	Action 2.A.3, (FC-29) manufactured homes are required to ha and building codes.	ive tie down straps as p	bart of the	FPO			
	a. Action has been reworded to clarify compliance and	t to include County/Co	ncorvation	.			
	District support with education and enforcement (ir						
4.	The Fulton County Conservation District needs to be fully pro						
	include specific examples of the program they administer.	since in the capability s		u			
	a. Information has been added to Page 9 of Section 5 ((end of the County Cap	ability sec	tion			
	and prior to the Local Capability section).						
5.	Appendix G is blank.						
	a Appropriate placeholder language and sample resol	utions have been adde	ed to this				
	section.						
6.	When the plan is updated next, include more specific mitigated	tion actions and strate	gies.				
ELEMI	ENT D. PLAN REVIEW, EVALUATION, AND IMPLEME	NTATION (applicable	e to plan				
update							
	s the plan revised to reflect changes in development?		Х				
	ement §201.6(d)(3))			x			
D2. Was the plan revised to reflect progress in local mitigation							
efforts? (Requirement §201.6(d)(3))							
D3. Was the plan revised to reflect changes in priorities? X							
	ement §201.6(d)(3))						
	NT D: REQUIRED REVISIONS			-			
1.	Updated plans need to fully describe the progress in mitigat		b years. F	EMA			
	suggest including a narrative to describe what has been done		av and				
	 Section 6.1.3 has been expanded to share additiona municipal mitigation action successes, with a focus 		-	horo			
	in the plan.	on those not documen	leu eisew	liere			
ELEMI	ENT E. PLAN ADOPTION						
	es the Plan include documentation that the plan has been			Х			
	y adopted by the governing body of the jurisdiction						
	ting approval? (Requirement §201.6(c)(5))						
	multi-jurisdictional plans, has each jurisdiction requesting			Х			
	al of the plan documented formal plan adoption?						
(Requir	ement §201.6(c)(5))						

1. REGULATION CHECKLIST Regulation (44 CFR 201.6 Local Mitigation Plans) ELEMENT E: REQUIRED REVISIONS	Location in Plan (section and/or	Met	Not Met
ELEMENT F. ADDITIONAL STATE REQUIREMENTS (OPTIO ONLY; NOT TO BE COMPLETED BY FEMA) F1.	NAL FOR STATE REV	VIEWER	S
F2.			
ELEMENT F: REQUIRED REVISIONS			

SECTION 2: PLAN ASSESSMENT

INSTRUCTIONS: The purpose of the Plan Assessment is to offer the local community more comprehensive feedback to the community on the quality and utility of the plan in a narrative format. The audience for the Plan Assessment is not only the plan developer/local community planner, but also elected officials, local departments and agencies, and others involved in implementing the Local Mitigation Plan. The Plan Assessment must be completed by FEMA. The Assessment is an opportunity for FEMA to provide feedback and information to the community on: 1) suggested improvements to the Plan; 2) specific sections in the Plan where the community has gone above and beyond minimum requirements; 3) recommendations for plan implementation; and 4) ongoing partnership(s) and information on other FEMA programs, specifically RiskMAP and Hazard Mitigation Assistance programs. The Plan Assessment is divided into two sections:

- 1. Plan Strengths and Opportunities for Improvement
- 2. Resources for Implementing Your Approved Plan

Plan Strengths and Opportunities for Improvement is organized according to the plan Elements listed in the Regulation Checklist. Each Element includes a series of italicized bulleted items that are suggested topics for consideration while evaluating plans, but it is not intended to be a comprehensive list. FEMA Mitigation Planners are not required to answer each bullet item, and should use them as a guide to paraphrase their own written assessment (2-3 sentences) of each Element.

The Plan Assessment must not reiterate the required revisions from the Regulation Checklist or be regulatory in nature, and should be open-ended and to provide the community with suggestions for improvements or recommended revisions. The recommended revisions are suggestions for improvement and are not required to be made for the Plan to meet Federal regulatory requirements. The italicized text should be deleted once FEMA has added comments regarding strengths of the plan and potential improvements for future plan revisions. It is recommended that the Plan Assessment be a short synopsis of the overall strengths and weaknesses of the Plan (no longer than two pages), rather than a complete recap section by section.

Resources for Implementing Your Approved Plan provides a place for FEMA to offer information, data sources and general suggestions on the overall plan implementation and maintenance process. Information on other possible sources of assistance including, but not limited to, existing publications, grant funding or training opportunities, can be provided. States may add state and local resources, if available.

A. Plan Strengths and Opportunities for Improvement

This section provides a discussion of the strengths of the plan document and identifies areas where these could be improved beyond minimum requirements.

Element A: Planning Process

How does the Plan go above and beyond minimum requirements to document the planning process with respect to:

- Involvement of stakeholders (elected officials/decision makers, plan implementers, business owners, academic institutions, utility companies, water/sanitation districts, etc.);
- Involvement of Planning, Emergency Management, Public Works Departments or other planning agencies (i.e., regional planning councils);
- Diverse methods of participation (meetings, surveys, online, etc.); and
- *Reflective of an open and inclusive public involvement process.*

Element B: Hazard Identification and Risk Assessment

In addition to the requirements listed in the Regulation Checklist, 44 CFR 201.6 Local Mitigation Plans identifies additional elements that should be included as part of a plan's risk assessment. The plan should describe vulnerability in terms of:

- 1) A general description of land uses and future development trends within the community so that mitigation options can be considered in future land use decisions;
- 2) The types and numbers of existing and future buildings, infrastructure, and critical facilities located in the identified hazard areas; and
- *3)* A description of potential dollar losses to vulnerable structures, and a description of the methodology used to prepare the estimate.

How does the Plan go above and beyond minimum requirements to document the Hazard Identification and Risk Assessment with respect to:

- Use of best available data (flood maps, HAZUS, flood studies) to describe significant hazards;
- Communication of risk on people, property, and infrastructure to the public (through tables, charts, maps, photos, etc.);
- Incorporation of techniques and methodologies to estimate dollar losses to vulnerable structures;
- Incorporation of Risk MAP products (i.e., depth grids, Flood Risk Report, Changes Since Last FIRM, Areas of Mitigation Interest, etc.); and
- Identification of any data gaps that can be filled as new data became available.

Element C: Mitigation Strategy

How does the Plan go above and beyond minimum requirements to document the Mitigation Strategy with respect to:

- Key problems identified in, and linkages to, the vulnerability assessment;
- Serving as a blueprint for reducing potential losses identified in the Hazard Identification and Risk Assessment;
- Plan content flow from the risk assessment (problem identification) to goal setting to mitigation action development;
- An understanding of mitigation principles (diversity of actions that include structural projects, preventative measures, outreach activities, property protection measures, post-disaster actions, etc);
- Specific mitigation actions for each participating jurisdictions that reflects their unique risks and capabilities;
- Integration of mitigation actions with existing local authorities, policies, programs, and resources; and
- Discussion of existing programs (including the NFIP), plans, and policies that could be used to implement mitigation, as well as document past projects.

Element D: Plan Update, Evaluation, and Implementation (Plan Updates Only)

How does the Plan go above and beyond minimum requirements to document the 5-year Evaluation and Implementation measures with respect to:

- Status of previously recommended mitigation actions;
- Identification of barriers or obstacles to successful implementation or completion of mitigation actions, along with possible solutions for overcoming risk;
- Documentation of annual reviews and committee involvement;
- Identification of a lead person to take ownership of, and champion the Plan;
- Reducing risks from natural hazards and serving as a guide for decisions makers as they commit resources to reducing the effects of natural hazards;
- An approach to evaluating future conditions (i.e. socio-economic, environmental, demographic, change in built environment etc.);
- Discussion of how changing conditions and opportunities could impact community resilience in the long term; and
- Discussion of how the mitigation goals and actions support the long-term community vision for increased resilience.

B. Resources for Implementing Your Approved Plan

Ideas may be offered on moving the mitigation plan forward and continuing the relationship with key mitigation stakeholders such as the following:

- What FEMA assistance (funding) programs are available (for example, Hazard Mitigation Assistance (HMA)) to the jurisdiction(s) to assist with implementing the mitigation actions?
- What other Federal programs (National Flood Insurance Program (NFIP), Community Rating System (CRS), Risk MAP, etc.) may provide assistance for mitigation activities?
- What publications, technical guidance or other resources are available to the jurisdiction(s) relevant to the identified mitigation actions?
- Are there upcoming trainings/workshops (Benefit-Cost Analysis (BCA), HMA, etc.) to assist the jurisdictions(s)?
- What mitigation actions can be funded by other Federal agencies (for example, U.S. Forest Service, National Oceanic and Atmospheric Administration (NOAA), Environmental Protection Agency (EPA) Smart Growth, Housing and Urban Development (HUD) Sustainable Communities, etc.) and/or state and local agencies?

SECTION 3: MULTI-JURISDICTION SUMMARY SHEET (OPTIONAL)

INSTRUCTIONS: For multi-jurisdictional plans, a Multi-jurisdiction Summary Spreadsheet may be completed by listing each participating jurisdiction, which required Elements for each jurisdiction were 'Met' or 'Not Met,' and when the adoption resolutions were received. This Summary Sheet does not imply that a mini-plan be developed for each jurisdiction; it should be used as an optional worksheet to ensure that each jurisdiction participating in the Plan has been documented and has met the requirements for those Elements (A through E).

	MULTI-JURISDICTION SUMMARY SHEET											
		Jurisdiction					Requirements Met (Y/N)					
#	Jurisdiction Name	Type (city/borough/ township/ village, etc.)	Plan POC	Mailing Address	Email	Phone	A. Planning Process	B. Hazard Identification & Risk Assessment	C. Mitigation Strategy	D. Plan Review, Evaluation & Implementation	E. Plan Adoption	F. State Require- ments
1												
2												
3												
4												
5												
6												
7												
8												
9												

	MULTI-JURISDICTION SUMMARY SHEET											
		Jurisdiction								ts Met (Y/N)		
#	Jurisdiction Name	Type (city/borough/ township/ village, etc.)	Plan POC	Mailing Address	Email	Phone	A. Planning Process	B. Hazard Identification & Risk Assessment	C. Mitigation Strategy	D. Plan Review, Evaluation & Implementation	E. Plan Adoption	F. State Require- ments
10												
11												
12												
13												
14												
15												
16												
17												
18												
19												
20												

Sgt. Sean Flaherty Pennsylvania State Police 23170 Great Cove Rd. McConnellsburg, PA 17233

J.R. Sigel Needmore Vol. Fire Co. P.O. Box 150 Needmore, PA 17238

Ruth Strait Fulton Co. EMA 219 N. Second St., Ste. 106 McConnellsburg, PA 17233

Donna Lynch Bethel Township 289 Long Hollow Rd. Warfordsburg, PA 17267

LuAnne Keebaugh Licking Creek Township 13064 Timber Ridge Rd. Needmore, PA 17238

Gene Mellott Thompson Township 1298 Big Cove Tannery Rd. Big Cove Tannery, PA 17212

Nelson Gothie Valley-Hi Borough P.O. Box 42 Breezewood, PA 15533

Central Fulton School Dist. 151 E. Cherry St. McConnellsburg, PA 17233

Joel Kissinger PEMA Central Area 2605 Interstate Dr. Harrisburg, PA 17110

Pat Berkstresser Fulton Co. Planning Commission 421 Back Run Rd. McConnellsburg, PA 17233 Deb Buterbaugh American Red Cross 420 N. Third St. McConnellsburg, PA 17233

Darius DeShong Hustontown Vol. Fire Co. P.O. Box 603 Hustontown, PA 17229

Denise Grissinger Ayr Township P.O. Box 212 McConnellsburg, PA 17233

Helen Layton Brush Creek Township 1792 Layton Rd. Warfordsburg, PA 17267

Jack Fields McConnellsburg Borough 112 Lincoln Way East McConnellsburg, PA 17233

Marcie Mellott Todd Township 2998 E. Dutch Corner Rd. McConnellsburg, PA 17233

Karole Barton Wells Township P.O. Box 34 Wells Tannery, PA 16691

Southern Fulton School Dist. 3072 Great Cove Rd., Ste. 100 Warfordsburg, PA 17267

Ed Mickey PennDOT 22907 Great Cove Rd. Fort Littleton, PA 17223

Dave Ocamb JLG Industries 1 JLG Dr. McConnellsburg, PA 17233 Jeremy Fletcher Fulton Co. Planning Commission 1350 Lincoln Way East McConnellsburg, PA 17233

Pete Lynch McConnellsburg Vol. Fire Co. P.O. Box 144 McConnellsburg, PA 17233

Paula Shives Belfast Township 121 Homestead Ln. Needmore, PA 17238

Dixie Henry Dublin Township 1366 Cole Rd. Hustontown, PA 17229

Monica Mellott Taylor Township P.O. Box 627 Hustontown, PA 17229

Carolyn Wills Union Township 1296 McKibbin Ln. Warfordsburg, PA 17267

Jason Hawkins FCMC 214 Peach Orchard Rd. McConnellsburg, PA 17233

Donna Welsh LEPC 382 Reservoir Rd. McConnellsburg, PA 17233

Seleen Shives Fulton Co. Conservation District 216 N. Second St., Ste. 15 McConnellsburg, PA 17233

Carl Boyer Mellott Company 100 Mellott Dr., Ste. 100 Warfordsburg, PA 17267 Fulton Co. Chamber of Commerce & Tourism 201 LWW, Suite 101 McConnellsburg, PA 17233 County Commissioners 116 W. Market St., Ste. 203 McConnellsburg, PA 17233

Forbes Road School Dist. 159 Red Bird Dr. Waterfall, PA 16689



MEMORANDUM

TO:	Municipal Officials, Fire Departments, American Red Cross, Emergency Management and Planning Commission Representatives, County Commissioners, Conservation District, PennDOT, State Police, School Districts, Fulton County Medical Center, Chamber of Commerce and Tourism, JLG Industries, and Mellott Company
FROM:	Mary K. Seville, May Planning Director & Hazard Mitigation Officer
DATE:	September 9, 2014
RE:	Hazard Mitigation Plan Five-Year Review and Update Kickoff Meeting

Many of you were involved in developing and updating the Fulton County Hazard Mitigation Plan several years ago. The time has come to review and update the plan. The County is working with the Pennsylvania Emergency Management Agency (PEMA) and consultant Tetra Tech, Inc. for this update process.

I would like a representative from your municipality/agency to be on the steering committee. The first meeting will be held at <u>7:00 p.m. on October 9, 2014</u>, in the EOC Conference Room, located in the lower level of the Services for Children Building at 219 N. Second Street in McConnellsburg. We will review the project timeline, conduct a five-year review and discuss the County's capability assessment. Please contact me at 717-485-3717 by October 6th to let me know who will be attending.

Thank you for your continued support and cooperation!



MEMORANDUM

TO:	Municipal Officials, Fire Departments, American Red Cross, Emergency Management and Planning Commission Representatives, County Commissioners,
	Conservation District, PennDOT, State Police, School Districts, Fulton County Medical Center, Chamber of Commerce and Tourism, JLG Industries, and Mellott Company
FROM:	Mary K. Seville, Muy K. Planning Director & Hazard Mitigation Officer
DATE:	December 24, 2014
RE:	Hazard Mitigation Steering Committee Meeting

The next Hazard Mitigation Steering Committee meeting will be held at <u>7:00 p.m. on January 13</u>, <u>2015</u>, in the EOC Conference Room, located in the lower level of the Services for Children Building at 219 N. Second Street in McConnellsburg. We will review the results of the risk assessment and capabilities assessment. Please contact me at 717-485-3717 by January 9th to let me know who will be attending.

Thank you for your continued support and cooperation!

Have a Merry Christmas and Happy New Year!!!



MEMORANDUM

TO:	Municipal Officials, Fire Departments, American Red Cross, Emergency Management and Planning Commission Representatives, County Commissioners, Conservation District, PennDOT, State Police, School Districts, Fulton County Medical Center, Chamber of Commerce and Tourism, JLG Industries, and Mellott Company
FROM:	Mary K. Seville, MayL Planning Director & Hazard Mitigation Officer
DATE:	February 2, 2015
RE:	Mitigation Solutions Workshop

Thank you for your continued service on the Hazard Mitigation Plan (HMP) Steering Committee. We reviewed the risk assessment in January, and now it is time to develop the updated mitigation strategy. We will be holding a mitigation solutions workshop from <u>6:30 to</u> <u>8:00 p.m. on Tuesday, February 17, 2015</u>. The workshop will be held in the EOC Conference Room, located in the lower level of the Services for Children Building at 219 N. Second Street in McConnellsburg. The purpose of this workshop is to review and update the HMP's mitigation goals and objectives, and to identify mitigation actions to include in the updated HMP.

Please contact me at 717-485-3717 by Friday, February 13th, to let me know who will be attending. Thank you again for your continued support and cooperation!

Subbio, Tony

From:	Mary K. Seville <mkseville@co.fulton.pa.us></mkseville@co.fulton.pa.us>
Sent:	Monday, February 02, 2015 11:51 AM
То:	Donald Schwartz; Mark Colussy; ptarquino@franklincountypa.gov; sgoodrich@washco- md.net; ddorsey@allconet.org
Cc:	Subbio, Tony
Subject:	Fulton County Hazard Mitigation Plan Update

To Adjoining County Planning Directors:

We are updating the Fulton County Hazard Mitigation Plan (HMP). We will be holding a public meeting to identify possible mitigation actions to include in our HMP. The meeting will be held from 6:30 to 8:00 p.m. on Tuesday, February 17, 2015, in the EOC Conference Room, located in the lower level of the Services for Children Building at 219 N. Second Street here in McConnellsburg. We would really appreciate your input into our county's HMP, so that we might be able to identify actions that can help both of our counties.

A website has been set up for the project and additional information can be found at <u>www.fultonhmp.com</u>. Please let me know if you have any questions.

Thanks, Mary K.

Mary K. Seville

Fulton County Planning Commission Planning & Mapping Director 219 N. Second St., Suite 102 McConnellsburg, PA 17233 Phone: 717-485-3717 Fax: 717-485-6863 e-mail: mkseville@co.fulton.pa.us

Subbio, Tony

From:	Ruth Strait <rstrait@co.fulton.pa.us></rstrait@co.fulton.pa.us>
Sent:	Friday, February 06, 2015 1:51 PM
То:	Dave Cubbison; David Donohue; Adam Miller; vbrown@washco-md.net; slee@alleganygov.org
Cc:	Subbio, Tony

To Adjoining County Emergency Management Agency Directors:

We are updating the Fulton County Hazard Mitigation Plan (HMP). We will be holding a public meeting to identify possible mitigation actions to include in our HMP. The meeting will be held from 6:30 to 8:00 p.m. on Tuesday, February 17, 2015, in the EOC Conference Room, located in the lower level of the Services for Children Building at 219 N. Second Street here in McConnellsburg. We would really appreciate your input into our county's HMP, so that we might be able to identify actions that can help both of our counties.

A website has been set up for the project and additional information can be found at <u>www.fultonhmp.com</u>. Please let me know if you have any questions.

Ruth

Ruth A. Strait Fulton County EMA/911 Director 219 N Second St., Suite 106 McConnellsburg, PA 17233 Phone: 717-485-3201 Cell: 717-816-6191 Fax: 717-485-3767



MEMORANDUM

 TO: Municipal Officials, Fire Departments, American Red Cross, Emergency Management and Planning Commission Representatives, County Commissioners, Conservation District, PennDOT, State Police, School Districts, Fulton County Medical Center, Chamber of Commerce and Tourism, JLG Industries, and Mellott Company
 FROM: Mary K. Seville, MayL Planning Director & Hazard Mitigation Officer
 DATE: March 31, 2015
 RE: Hazard Mitigation Steering Committee Meeting

We are nearing the end of the process to update the Fulton County Hazard Mitigation Plan (HMP). The full draft will soon be finished and ready for your review. Many sections are available already, and you can find them in the "Draft Documents for Review" page of <u>www.fultonhmp.com</u>. We will be holding a Steering Committee meeting from 6:30 to 8:00 p.m. on <u>Wednesday, April 29, 2015</u> to review the Steering Committee's comments on the draft plan. Please review the plan thoroughly prior to the meeting.

The meeting will be held in the EOC Conference Room, located in the lower level of the Services for Children Building at 219 N. Second Street in McConnellsburg. This meeting will be limited to Steering Committee members. Please contact me at 717-485-3717 by Friday, April 24th, to let me know who will be attending. Thank you!

Subbio, Tony

From:	Mary K. Seville < mkseville@co.fulton.pa.us>
Sent:	Thursday, April 16, 2015 12:19 PM
То:	drg@pa.net; belfasttwp@frontier.com; betheltwp@frontiernet.net;
	brushcreektownship@gmail.com;
	lickingcreek01@frontiernet.net; monicamellott@yahoo.com; Gene; Todd Township;
	union_township@frontier.com; Wells Township; ebr189@aol.com; Buterbaugh, Debra;
	seleen_fccd@pa.net; Sue Cauffman; emickey@pa.gov; jmsharpe@jlg.com
Cc:	Ruth Strait; Subbio, Tony; Stehli, Alysse
Subject:	Draft chapters available for Hazard Mitigation Plan

All,

The draft documents for the Hazard Mitigation Plan are available for review on the website – <u>http://www.fultonhmp.com</u>

We will be reviewing the draft plan at the meeting on April 29th.

As always, let me know if you have any questions.

Thanks, Mary K.

Mary K. Seville

Planning & Mapping Director Fulton County Planning Commission 219 N. Second Street, Suite 102 McConnellsburg, PA 17233 Phone: (717) 485-3717 Fax: (717) 485-6863 e-mail: <u>mkseville@co.fulton.pa.us</u>

Subbio, Tony

From:	Mary K. Seville <mkseville@co.fulton.pa.us></mkseville@co.fulton.pa.us>
Sent:	Wednesday, May 06, 2015 8:57 AM
То:	drg@pa.net; belfasttwp@frontier.com; betheltwp@frontiernet.net;
	brushcreektownship@gmail.com;
	lickingcreek01@frontiernet.net; monicamellott@yahoo.com; Gene; Todd Township;
	union_township@frontier.com; Wells Township; ebr189@aol.com; Buterbaugh, Debra;
	seleen_fccd@pa.net; Sue Cauffman; emickey@pa.gov; jmsharpe@jlg.com
Cc:	Ruth Strait; Subbio, Tony; Stehli, Alysse
Subject:	Public Meeting to review draft HMP

All,

I just wanted to send out a reminder that the draft Hazard Mitigation Plan can be found at <u>www.fultonhmp.com</u>, and will be available for public review from May 4 - June 4, 2015. There will be a public meeting to review the draft HMP and collect feedback from <u>6:30 to 8:00 p.m. on June 4, 2015</u>. The meeting will be held in the EOC Conference Room, located in the lower level of the Services for Children Building at 219 N. Second Street in McConnellsburg. All interested parties are invited to attend and provide input. This will be the final meeting in the update process.

As always, let me know if you have any questions.

Thanks, Mary K.

Mary K. Seville Planning & Mapping Director Fulton County Planning Commission 219 N. Second Street, Suite 102 McConnellsburg, PA 17233 Phone: (717) 485-3717 Fax: (717) 485-6863 e-mail: mkseville@co.fulton.pa.us



MEETING NOTES

Date	October 9, 2014	Time	7:00 – 9:00 p.m.	
Location	Fulton County Emergency Management Agency (EMA)/911, McConnellsburg, PA			
	Mary K. Seville, Fulton County Planning Comm	nission		
	Ruth Strait, Fulton County EMA/911			
	Delmas Bard, Brush Creek Township			
	Jeff Black, Hustontown Fire 57			
	Jeff Croft, Dublin Township			
	Richard Cutchall, Pennsylvania State Police (PSP)			
	Jeremy Fletcher, Fulton County Planning Com	mission		
	Denise Grissinger, Ayr Township			
	Marlin Harr, Ayr Township			
	Richard Harr, Belfast Township			
Attendees	LuAnne Keebaugh, Licking Creek Township			
Allendees	Marcie Mellott, Todd Township			
	Thomas Morton, Belfast Township			
	Murray Romig, Taylor Township			
	Erin Reckner, Thompson Township			
	Jason Sharpe, JLG Industries			
	Bob Shipley, Union Township			
	Seleen Shives, Fulton County Conservation Di	strict		
	Dwight Washbaugh, Fulton County Chamber o	of Comme	erce & Tourism	
	Carolyn Wills, Union Township			
	Randy Wills, Union Township			
	Tony Subbio, Tetra Tech, Inc.			

Purpose

The purpose of the Steering Committee Kickoff Meeting was to begin the process to update the Fulton County Hazard Mitigation Plan (HMP). The meeting provided an opportunity for stakeholders to meet Tetra Tech, Inc.'s (Tetra Tech) project manager, and to discuss the project and stakeholders' roles in the planning process.

Discussion Points

This section summarizes each discussion point addressed during the Steering Committee Kickoff Meeting.



MEETING NOTES

Welcome and Introductions

Ms. Seville welcomed attendees to the meeting and the planning process. Each attendee introduced him/herself and identified the organization he/she represented.

Planning Process

Mr. Subbio discussed the planning process that would be used to update the HMP. The process begins with examining the following hazards of concern for the County, as identified in the 2010 HMP:

- Floods, Flash Floods, and Ice Jams
- Severe Wind Storms
- Environmental Hazards
- Transportation Hazards
- Severe Winter Storms
- Drought
- Wildfires
- Subsidence and Sinkholes
- Hailstorms
- Earthquakes

Mr. Subbio described the Evaluation of Identified Hazards and Risk Worksheet that was distributed to the attendees. This worksheet captures information from each municipality regarding changes in the municipality's vulnerability to the hazards of concern, and additional hazards of concern to be considered. Mr. Subbio also discussed the specific scenarios that will be used in assessing the County's vulnerability to certain hazards. The following scenarios will be examined using the Federal Emergency Management Agency's (FEMA) Hazards U.S. (HAZUS) software:

- Earthquake: the 500-year Mean Return Period (MRP) event
- Flood: the 1-percent annual chance flood
- Severe Wind Storms: the 100-year and 500-year MRP events

Once the risk assessment has been updated, it will be shared with the Steering Committee for review. Required changes will be made based on Steering Committee members' input, and the updated risk assessment will be reviewed at a public meeting.

The next step in the planning process is to update the County's and municipalities' capability assessments. A Capability Assessment Survey was distributed to the attendees to collect information regarding their planning and regulatory, administrative and technical, fiscal, and community political capabilities. Mr. Subbio reviewed each capability category with the attendees.

Mr. Subbio next discussed updating the mitigation strategy. Updating the mitigation strategy consists of reviewing the existing goals and objectives, determining the status of mitigation actions from the 2010 HMP, and identifying new mitigation actions to include in the updated HMP. Mr. Subbio reviewed the Mitigation Strategy 5-Year Mitigation Plan Review worksheet with attendees. The worksheet collects stakeholders' input on the goals and objectives from the 2010 HMP, and provides an opportunity for municipalities to describe the progress made on implementing their mitigation actions over the last 5 years. Mr. Subbio told the attendees that there would be a mitigation strategy workshop conducted during the planning process to help stakeholders identify mitigation actions to include in the HMP.



MEETING NOTES

Mr. Subbio then discussed the layout of the HMP. The risk assessment, capabilities assessment, and mitigation strategy would each be included as a section of the HMP. Other sections include the County Profile, documentation of the planning process, and the plan maintenance section. The County Profile will be updated to include information from the 2010 Census.

The draft HMP will be presented to the Steering Committee for review and comment. Tetra Tech will incorporate any changes identified by the Steering Committee. The draft HMP will then be posted for a period of 30 days, after which there will be a public meeting to collect and review feedback on the HMP. Tetra Tech will address any suggested changes, and will submit the HMP to the Pennsylvania Emergency Management Agency (PEMA) and FEMA for formal review. Tetra Tech will make any required changes and resubmit the HMP, as necessary, until FEMA grants it "approvable pending adoption" (APA) status.

Mr. Subbio explained that the HMP cannot be formally approved by FEMA until the County and at least one participating municipality formally adopts the HMP. FEMA grants APA status to let the communities know that the HMP will be approved once it is adopted, so that the communities do not adopt the HMP only to have to re-adopt it after any changes are made.

Once the HMP secures APA status, the County and the municipalities will formally adopt the updated HMP and begin the implementation process, which will include conducting regular meetings of the Steering Committee and other stakeholders, and implementing specific actions and projects.

Schedule

Mr. Subbio reviewed the following project schedule with attendees:

- The risk assessment will be updated by January 2015.
- The capabilities assessment will be updated in October and November 2014.
- The mitigation strategy will be updated between October 2014 and February 2015.
- The HMP will be drafted by early March 2015, and submitted to PEMA for review by mid-April 2015.
- The HMP will be submitted to FEMA for review in early May 2015.
- Depending on how long the FEMA review takes, the HMP will receive APA status by mid-July 2015.

Next Steps

Ms. Seville stated that the County has most of the relevant community planning documents on the Planning Department's website, but asked that attendees send any additional documents to her for incorporation in the HMP. Municipalities will complete the three worksheets and provide them to Ms. Seville. Tetra Tech will complete the risk assessment and post the draft hazard profiles to the project website.

Ms. Seville and Mr. Subbio thanked attendees for their time and participation.



TE TETRA TECH

Fulton County Hazard Mitigation Plan (HMP) Update





Introductions

- Name
- Organization
- Focus and Concerns

Process

- Update the Risk Assessment
- Update the Capabilities Assessment
- Update the Mitigation Strategy
- Update Other Sections of the HMP
- Submit the HMP for Review
- Adopt the HMP
- Implement the HMP

Update the Risk Assessment

Hazards

Storms

Hazards

- Floods, Flash Severe Winter Floods, and Ice Jams
- Severe Wind
 Drought
 - ntal Wildfires
- Environmental
 Hazards
 Transportation
 S
 - Subsidence and Sinkholes

• Hailstorms

• Earthquakes

Evaluation of Identified Hazards and Risk Worksheet

Update the Risk Assessment HAZUS-MH Analysis Earthquake – 500-year MRP event Flood – 1-percent annual chance floodplain Wind – 100-year and 500-year MRP events Review with Steering Committee Conduct Public Meeting



Update the Capabilities Assessment

- Planning and Regulatory Capability
- Administrative and Technical Capability
- Fiscal Capability
- Community Political Capability
- Overall Self-Assessment of Capability
- Capability Assessment Survey

Update the Mitigation Strategy

- Review Goals and Objectives
- Determine Status of Mitigation Actions
- Identify New Mitigation Actions/Projects
- Mitigation Strategy Workshop
- Review with Steering Committee
- Conduct Public Meeting
- Mitigation Strategy 5-Year Mitigation Plan Review

Update Other Sections of the HMP

- County Profile
 - Update to 2010 Census
- Planning Process

 Documentation of the update process
- Plan Maintenance
 - Incorporation in other plans
 - Other plans' incorporation into the updated HMP

Submit the HMP for Review

- Review Draft with Steering Committee
- 30-day Public Comment Period
- Conduct Public Meeting to Review the Draft
- Submit for Pennsylvania Emergency Management Agency (PEMA) Review
 7-14 days
 - 7-14 uays
- Submit for Federal Emergency Management Agency (FEMA) Review
 - 45 days
- "Approvable Pending Adoption" Status

Adopt the HMP

- County and at least One Participating Municipality
- FEMA Approval
- Adoption Deadline

Implement the HMP

- Steering Committee Meetings
- Stakeholder Meetings
- Implement Mitigation Actions and Projects



Schedule

- Risk Assessment
 - October 2014 January 2015
- Capabilities Assessment
 October 2014 November 2014
- Mitigation Strategy
 October 2014 February 2015
- Plan Drafted by early March 2015
- Submit to PEMA by mid-April 2015
- Submit to FEMA in early May 2015
- "Approvable Pending Adoption" by mid-July 2015

Next Steps

- Document Request
- Complete Municipal Worksheets
- Update the Risk Assessment

Questions?

Thank you for your time!







FULTON COUNTY HAZARD MITIGATION PLAN UPDATE Steering Committee Kickoff Meeting Agenda

Thursday, October 9, 2014 | 7:00 p.m. – 9:00 p.m.

1. Introductions

2. Process

- a. Update the Risk Assessment
- b. Update the Capabilities Assessment
- c. Update the Mitigation Strategy
- d. Update Other Sections of the Hazard Mitigation Plan (HMP)
- e. Submit the HMP for Review
- f. Adopt the HMP
- g. Implement the HMP

3. Schedule

4. Next Steps

- a. Document Request
- b. Complete Municipal Worksheets
- c. Update the Risk Assessment
- 5. Questions



Evaluation of Identified Hazards and Risk

Name:	Title:

Jurisdiction: _____

PART I

Identified Hazards 2010 HMP	How has the frequency of occurrence, magnitude of impact, and/or geographic extent changed in your community? NC = No Change; I = Increase; D = Decrease (Please provide an explanation for any hazards marked I or D in the "Additional Comments" column)	Additional Comments
Drought		
Earthquakes		
Environmental Hazards		
Floods, Flash Floods, and Ice Jams		
Hailstorms		
Severe Wind Storms		
Severe Winter Storms		
Subsidence and Sinkholes		
Transportation Hazards		
Wildfires		



PART II

Other Hazards:

Do any of these hazards, not previously profiled in the County's hazard mitigation plan; have the potential to affect your municipality significantly? (If so, please check the box)

Natural

	Avalanche/Glacier		Landslides
	Coastal Erosion		Lighting Strike
	Dust, Sand Storm		Pandemic and Infectious Disease
	Expansive Soils		Radon Exposure
	Extreme Temperature		Tsunami
	Hurricane, Tropical Storm, Nor'easter		Volcano
	Invasive Species		
Hun	nan-Caused		
	Building or Structure Collapse		Fixed Nuclear Facility
	Civil Disturbance		Levee Failure
	Dam Failures		Nuclear Attack
	Disorientation		Terrorism
	Drowning		Urban Explosion
	Energy Emergencies		Utility Interruption
	Fire		War and Criminal Activity



Other Comments:



1

Capability Assessment Survey

Jurisdiction: _____

Point of Contact Name and Title: _____

Phone: ______

Email:

1. Planning and Regulatory Capability: Please indicate whether the following planning or regulatory tools and programs are currently in place or under development for your jurisdiction by placing an "X" in the appropriate box, followed by the date of adoption/update. Then, for each particular item in place, identify the department or agency responsible for its implementation and indicate it's estimated or anticipated effect on hazard loss reduction (Supports, Neutral or Hinders) with the appropriate symbol and also indicate if there has been a change in the ability of the tool/program to result in loss reduction. Finally, please provide additional comments or explanations in the space provided.

	Status			Effect on Loss	Change Since		
Tool / Program	In Place	Date Adopted or Updated	Under Develop- ment	Dept./Agency Responsible	Reduction: + Support <i>O</i> Neutral - Hinder	Last Plan: + Positive - Negative	Comments
EXAMPLE: Hazard Mitigation Plan	Х	1/1/2006		Hazard County EMA	+	+	Interim update in 2008 revised mitigation strategy; completed one action.
Hazard Mitigation Plan							
Emergency Operations Plan							
Disaster Recovery Plan							
Evacuation Plan							
Continuity of Operations Plan							
NFIP							
NFIP – Community Rating System							
Floodplain Regulations (spec. NFIP Flood Damage Prevention Ordinance)							
Floodplain Management Plan							



Capability Assessment Survey

		Status			Effect on Loss	Change Since		
Tool / Program	In Place	Date Adopted or Updated	Under Develop- ment	Dept./Agency Responsible			Comments	
Zoning Regulations								
Subdivision Regulations								
Comprehensive Land Use Plan (or General, Master or Growth Mgt. Plan)								
Open Space Management Plan (or Parks/Rec or Greenways Plan)								
Stormwater Management Plan / Ordinance								
Natural Resource Protection Plan								
Capital Improvement Plan								
Economic Development Plan								
Historic Preservation Plan								
Farmland Preservation								
Building Code								
Fire Code								
Firewise								
Storm Ready								
Other								



2. Administrative and Technical Capability: Please indicate whether your jurisdiction maintains the following staff members within its current personnel resources by placing an "X" in the appropriate box. Then, if YES, please identify the department or agency they work under and provide any other comments you may have in the space provided or with attachments.

Staff/Personnel Resources	Yes	No	Department/Agency	Comments
Planners (with land use / land development knowledge)				
Planners or engineers (with natural and/or human caused hazards knowledge)				
Engineers or professionals trained in building and/or infrastructure construction practices (includes building inspectors)				
Emergency Manager				
NFIP Floodplain Administrator				
Land Surveyors				
Scientists or staff familiar with the hazards of the community				
Personnel skilled in Geographic Information Systems (GIS) and/or FEMA's HAZUS program				
Grant writers or fiscal staff to handle large/complex grants				
Staff with expertise or training in Benefit-Cost Analysis				
Other				



3. Fiscal Capability: Please indicate whether your jurisdiction has access to or is eligible to use the following local financial resources for hazard mitigation purposes (including as match funds for State of Federal mitigation grant funds). Then, identify the primary department or agency responsible for its administration or allocation and provide any other comments you may have in the space provided or with attachments.

Financial Resources	Yes	No	Department/Agency	Comments
Capital Improvement Programming				
Community Development Block Grants (CDBG)				
Special Purpose Taxes				
Gas / Electric Utility Fees				
Water / Sewer Fees				
Stormwater Utility Fees				
Development Impact Fees				
General Obligation, Revenue, and/or Special Tax Bonds				
Partnering Arrangements or Intergovernmental Agreements				
Other				



4. Community Political Capability: Political capability in this instance is being measured by the degree to which local political leadership (including appointed boards) is willing to enact policies and programs that reduce hazard vulnerabilities in your community, even if met with some opposition. Examples may include guiding development away from identified hazard areas, restricting public investments or capital improvements within hazard areas, or enforcing local development standards that go beyond minimum State or Federal requirements (e.g., building codes, floodplain management, etc.). Rate the jurisdiction's political capability to enact policies and programs that reduce hazard vulnerabilities on a scale from 0 to 5. Generally, a higher the score corresponds to a higher degree of community political capability.

•			
5-Very Willing	3-Moderately Willing	0-Unwilling to Adopt Policies/Programs	Score:



5. Self-Assessment of Capability: Please provide an approximate measure of your jurisdiction's capability to effectively implement hazard mitigation strategies to reduce hazard vulnerabilities. Using the following table, please place an "X" in the box marking the most appropriate degree of capability (Limited, Moderate or High) based upon best available information and the responses provided in Sections 1-5 of this survey. For multi-jurisdictional plans, record the results of this section into the Self-Assessment Capability Matrix in Appendix 4.

Area	Degree of Capability					
Aled	Limited	Moderate	High			
Planning and Regulatory Capability						
Administrative and Technical Capability						
Fiscal Capability						
Community Political Capability						
Community Resiliency Capability						



Mitigation Strategy 5-Year Mitigation Plan Review

Purpose: To fulfill requirement that plan maintenance from previous plan has been completed and to obtain early feedback from the local mitigation planning committee on the plan update to incorporate into the update process.

Instructions: Complete the Goal and Objective Review Worksheet and Mitigation Action Plan Review Worksheet on the next two pages keeping the following questions in mind:

• Do the goals, objectives, and actions address current and expected conditions?

- Go through each goal and objective to determine: Should goal be carried forward into updated plan? Should goal be changed based on current conditions in community? Should goal be discontinued and if so why?
- Progress on actions should be noted. For each action the following questions should be answered: What is status? What progress has been made? Should action be continued in updated plan? Should action be discontinued and if so why?
- Has the nature or magnitude of hazard risk changed?
- Are current resources adequate to implement the Plan?
- Should additional local resources be committed to address identified hazard threats?
- Are there any issues that have limited the current implementation schedule?
- Have the implementation of identified mitigation actions resulted in expected outcomes?
- Has the Mitigation Planning Committee measured the effectiveness of completed hazard mitigation projects in terms of specific dollar losses avoided?
- Did the jurisdictions, agencies and other partners participate in the plan implementation process as proposed?

• Other?

Before completing the worksheets, the group may wish to discuss the above questions in a round robin format, using a flip chart. The questions are standard questions; however it is important to check the existing hazard mitigation plan maintenance section to see if there are additional questions that need to be considered.



Goal and Objective Review Worksheet

Instructions: Write each goal and objective identified in the existing hazard mitigation plan. Use the comment boxes to provide feedback or to suggest modification of any of the proposed goals or objectives. You may suggest additional objectives below each goal, or new goals and objectives on the last page of this exercise.

	Existing Goals and Objectives	Comments
Goal 1	Prevent hazards from impacting the community.	
Objective 1.A	Work with the municipalities to create and/or update land use regulations (e.g., zoning, subdivision, and land development).	
Objective 1.B	Complete and/or update stormwater management plans for all the watersheds in the County.	
Objective 1.C	Address areas of roadways that are vulnerable to hazard impacts.	

Goal 2	Protect the people, property, and environment in hazard areas.	
Objective 2.A	Examine property protection measures and their applicability to the community.	
Objective 2.B	Identify hazard areas in which property protection measures would be most effective.	



	Existing Goals and Objectives	Comments
Goal 3	Maintain and enhance emergency services capabilities in the co	ommunity.
Objective 3.A	Ensure adequate communications capabilities among emergency response organizations.	
Objective 3.B	Continue to train municipal Emergency Management Coordinators on hazard protection and response.	
Objective 3.C	Ensure adequate water supply to fight urban and wildland fires.	

Goal 4	Protect natural resources within the hazard areas.
Objective 4.A	Continue working with the Conservation District to ensure that the County's natural resources are protected.
Objective 4.B	Maintain environmental education programs that the conservation and extension offices conduct, and perhaps create new ones.

Goal 5	Ensure that stakeholder groups have necessary information to	mitigate against hazard impacts.
Objective 5.A	Continue StormReady program participation.	
Objective 5.B	Update and maintain the County Web site with current information from all departments.	
Objective 5.C	Maintain the linkage between the County GIS and tax assessment records to obtain information on condition, number of stories, and age of construction.	



	Suggested Additional Goals and/or Objectives	Comments
Goal		
Objective		
Objective		
Objective		

Goal	
Objective	
Objective	
Objective	

Goal	
Objective	
Objective	
Objective	



Mitigation Action Plan Review Worksheet

Instructions: List each mitigation action from the existing hazard mitigation plan and identify its status as "No Progress / Unknown," "In Progress / Not Yet Complete," "Continuous," "Completed," or "Discontinued." Include review comments for each action.

			Status			
Existing Mitigation Action	No Progress / Unknown	In Progress/ Not Yet Complete	Continuous	Completed	Discontinued	Review Comments
1.A.1: Conduct workshops and training for municipal officials on the benefits of land use regulations to protect new and existing structures and infrastructure.						
1.B.1: Create and maintain stormwater management plans for the County's watersheds.						
1.C.1: Redesign the Timber Ridge Road, Great Cove Road (US-522) intersection to provide adequate sight distance for motorists turning from Timber Ridge Road.						
1.C.2: Lower and slope the road bank at the intersection of Sipes Mill Road (SR 4001) and Palmer Road (T-383) to increase visibility when entering Sipes Mill Road.						
1.C.3: Replace three tiles on Johnstons Drive with one squash tile.						
1.C.4: Construct a bridge on Creek Road (T- 388) in Licking Creek Township over the creek fording.						
1.C.5: Replace the road tile on Back Hollow Road in Harrisonville.						
1.C.6: Increase visibility at the intersection of Great Cove Road (US-522) and Alpine Road.						
1.C.7: Increase visibility at the intersection of Great Cove Road (US-522) and Bethel Church Road.						



Existing Mitigation Action	No Progress / Unknown	In Progress/ Not Yet Complete	Continuous	Completed	Discontinued	Review Comments
1.C.8: Increase visibility at the intersection of State Route 643 and Spring Road.						
1.C.9: Increase visibility at the intersection of Stoney Break Road and Black Oak Road.						
1.C.10: Increase visibility at the intersection of Buck Valley Road and Mays Chapel Road.						
2.A.1: Obtain information on existing and proposed new structures in the areas with the highest relative vulnerability to determine						
the best property protection methods. The following information should be obtained: • Lowest-floor elevation						
 Number of stories Presence of a basement Market and/or replacement value 						
2.A.2: Obtain information for all existing and proposed new structures in the 1% chance floodplain to determine the best property protection methods to promote with individual property owners.						
2.A.3: Examine the effects of requiring anchor straps and improved roofing shingles on new and existing manufactured homes and residences of the County.						
2.B.1: Establish a Firewise Program in the County, especially around the Meadow Grounds Lake, Cowans Gap State Park, and Breezewood Park.						
3.A.1: Identify and apply for funding to enhance the County's radio system.						
3.A.2: Identify and apply for funding to upgrade the County's emergency responders' radio equipment.						

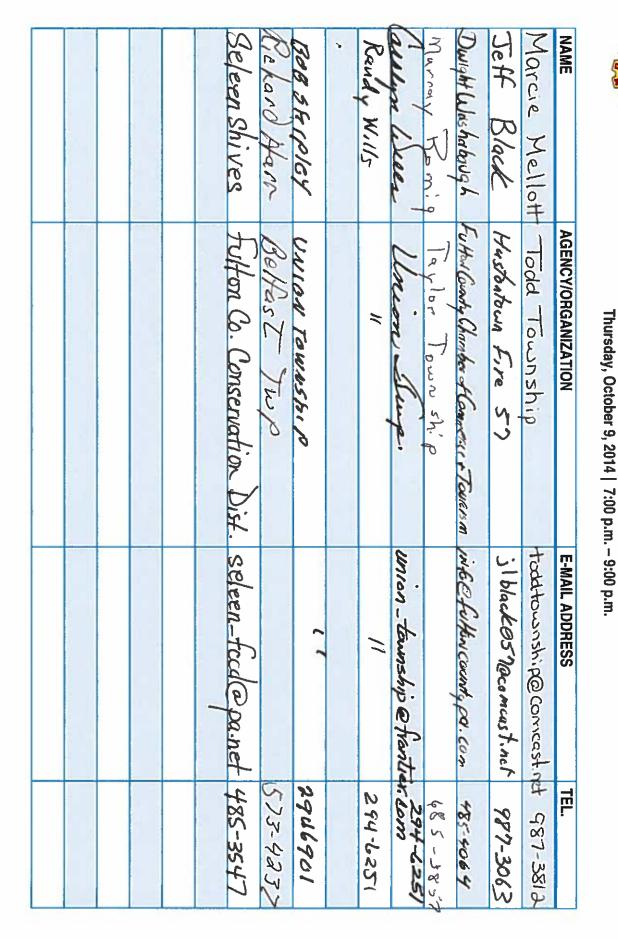


			Status			
Existing Mitigation Action	No Progress / Unknown	In Progress/ Not Yet Complete	Continuous	Completed	Discontinued	Review Comments
3.A.3: Identify and implement backup communications systems for emergency response organizations.						
3.B.1: Include hazard mitigation periodically as a topic in the Quarterly Emergency Management Coordinator Training session(s).						
3.C.1: Install dry hydrant locations along PA- 655 to assist the Needmore Fire Company.						
4.A.1: Protect natural wetlands that may absorb floodwaters.						
4.A.2: Implement programs deemed necessary by the Conservation District.						
4.B.1: Coordinate with the conservation and extension offices to provide education and training to emergency responders, managers, and municipal officials.						
5.A.1: Recruit SkyWarn Spotters in the County.						
5.A.2: Encourage major employers and other facilities to participate in the subordinate StormReady programs.						
5.B.1: Seek relevant input from all departments during the pre-impact, impact, and post-impact phases of an emergency.						
5.C.1: Identify and fill gaps in information needed to conduct vulnerability analysis in hazard areas.						
5.C.2: Evaluate GIS and other software packages to find the ideal system for the County's use.						





Page / of





Steering Committee Kickoff Meeting

FULTON COUNTY HAZARD MITIGATION PLAN UPDATE

SIGN-IN



FULTON COUNTY HAZARD MITIGATION PLAN UPDATE Steering Committee Kickoff Meeting

SIGN-IN

Thursday, October 9, 2014 | 7:00 p.m. – 9:00 p.m.

NAME	AGENCY/ORGANIZATION	E-MAIL ADDRESS	TEL.
Ruth Strat	EMAGIN	rstrait@co.fution paus	717-485-3201
JEFF CROFT	DUBLIN TWP	JCROFT 1961 @ YAHOO, COM 717-491-0676	777
RCHARD CUTENOL	PA STRAFE POWE	Reviewer P. A.Gov	117-485-2121
Manyt. Seille	Fulton G. Planning	mkseville e cu. Auton. pa. w	7117-485-3717
Alement Band	BRUSH CREEK TWO	ARBARD @ 44400. com 7172943403	717
Marlin have	12x the	1	717-485-4211
	Licking Creek Two	lickingereekol @ frontier vet. 1/7-830; 3115	1 to
Vason Shorpe	NGO	JMSHARPE@JLG. COM 717 485 6423	フィフ
Hom Motor	Belfast		301-485-8089
Lun Pallon	THOMPSON TUP	EBR 1820 ADL.COM	217-294-5922
Denise Grissinger	Aur Twp	drachanet	717-485-4907
Jeremy Fletcher	Fulbri Cc. Planning Comm.	bargment.com	117-485-5442
Tom Subbia	Teta Tech Inc	tory sublis e tehatechican 217 545-3580	CC

Page 2 of 3

片

Minutes from October 13, 2014

The 92nd Annual Convention of the Fulton County Association of Township Officials was held on Monday, October 13, 2014, at the Hustontown Fire Hall, Hustontown, PA.

The meeting was opened by the President Delmas Bard, followed by the Pledge of Allegiance.

An invocation was led by Commissioner Rodney McCray.

Roll call was given and recorded for the a.m. session.

President Bard introduced the guests and advertisers.

The morning speakers were:

Senator John Eichelberger spoke about advertising to have a centralized website somewhere in PA and have each township pay a small fee to advertise on the website.

Rep. Jesse Topper spoke about pension reform.

Tickets were drawn for door prizes throughout the day.

The tax collectors were dismissed to meet with Sherry B. Labs, Tax Collectors Association.

Kirk Montrose, PSATS Director of Human Services, introduced Marvin G. Meteer, Assistant Secretary/Treasurer PSATS. He encouraged everyone to attend the 93rd Annual Educational Conference & Trade Show at Hershey Lodge and to participate in the workshops. Kirk Montrose presented a slide presentation. He began by presenting ther services available through PSATS & legislative issues.

We broke for a thirty minute break.

Commissioner Rodney McCray, Craig Cutchall, and Irvin Dasher were next after the break. Commissioner Dasher began asking for questions. John Black inquired about money. Craig Cutchall said they were going to make an attempt to get some revenue for the township. Rodney McCray said they are looking at a 911 service. Financially Fulton County cannot afford a new plan to do their own.

John Pezze from Penn Dott informed us of things with which he would be helping the townships.

Mary Kay Seville spoke about the Hazard Mitigation Plan. She has a packet she is mailing to each township.

Greg Reineke from the Fulton County Conservation District was next. He addressed the recycling program. Our recycling rate is higher than any of the other counties. We dismissed for lunch. A prayer of thanks was given by President Delmas Bard.

John Keefer was the winner of the bridge identification contest.

SAPDC representatives were present to tell us about training that is available online.

Scott Alexander was present from the Fulton County Conservation District to talk about the Dirt and Gravel Road Program.

Selene Shives from the Fulton County Conservation District told us the county wants to focus on their relationships with townships. They want to send out their newsletter on a quarterly basis.

A business meeting was conducted next. Richard Downey made a motion to approve the minutes as read, seconded by George Black. Motion carried.

George Black made a motion to approve the treasurer's report, seconded by Carole Barton. Motion carried.

Denise Grissinger made a motion to have the election of officers remain the same as last years, seconded by George Black. Motion carried.

Denise Grissinger made a motion to nominate Ed Swope to serve as the Government Laison for the Fulton County Conservation District Board, seconded by George Black. Motion carried.

Denise Grissinger made a motion to adjourn at 1:20 p.m., seconded by George Black. Motion carried.

Respectfully submitted,

Donna J. Lynch, Assistant Sec.

Donna J. Lynch, Assistant Secretary

Township Association Convention Hustontown Firehall October 13, 2014 - 9:00 a.m.

NAME AGENCY 1. T. Las to Bruch hech Tuyb her 2. ownship) U 3. lonica ownship V 011 \cap 4. issinger enise nwnshi 5. 65 7. 8. ¢) « 9. KELLER EPGWEERS 10. 11. 12. 13. 14. 15. 16. 17. 18. 19. 20. 21. 22. 23.

Township Association Convention Hustontown Firehall October 13, 2014 - 9:00 a.m.

NAME AGENCY teefer 1. Belfast Tup ohn 2.) owell Bethel TWP E 3. Bei ari Jasz hard Twp 4. Bel Two m 77.000 dons KS 6. Rolf WP 7. Rano W. 11 Union Twp 8. 9. EMSBURG SETHEL 72J) 10. Union bai Potter ownsh 11. Pas 12. Licking Criek Gress OLAS 13. WOPR cree 14. GMORI 15. 16. Welle 17. Wells Dole 18. welks eun 19. 20. 21. 22. 23.

Township Association Convention Hustontown Firehall October 13, 2014 - 9:00 a.m.

NAME	AGENCY
1. Many K. Seville	Fulton Cs. Planning
2. MACK CLEVENGE	Todd Twg
3. MARIN HARR 4.	AYR Kup
4. STANLEY MELLOTT	TOPD TWP
5. RODNEY MCCRAY	FOLTON COUNTY COMMISSIONER
6. Craig Cutchell 7.	Fullow County Commissioner
Irvin Dasher	Fulton Co. Comm.
8. Karen Hann 9. Karen Hann	LDBG
9. Michael Doney	Taylor
10. Mensy Roma	Jaylor
11. Thurmon & herline III	AYR Fur
Mattern Dut Anna	Taylor
13. J.J. Clyde Brant	Taylor
GOORGE BLACK	Dublin
10m Jaylon	Dublin
16. John Black	124/00
17.	
18.	
19.	
20.	
21.	
22.	
23.	



MEETING NOTES

Date	January 13, 2015 Tin	me	7:00 – 8:15 p.m.				
Location	Fulton County Emergency Management Agency (E	EMA)	/9-1-1, McConnellsburg, PA				
	Mary K. Seville, Fulton County Planning Commission						
	Ruth Strait, Fulton County EMA/9-1-1						
	Jim Kerstetter, Pennsylvania Emergency Managen	ment /	Agency				
	Ed Mickey, Pennsylvania Department of Transport	tation					
	John Keefer, Belfast Township						
	Jeff Croft, Dublin Township						
Attendees	Denise Grissinger, Ayr Township						
Allendees	Gary Hopkins, Ayr Township						
	Donna Welsh, Ayr Township						
	Irvin Dasher, Ayr Township LuAnne Keebaugh, Licking Creek Township						
	Eric Reckner, Thompson Township						
	Tony Subbio, Tetra Tech, Inc. (Tetra Tech)						
	Alysse Stehli, Tetra Tech						

Purpose

The purpose of the Steering Committee Risk Assessment Meeting was to provide an update on the Fulton County Hazard Mitigation Plan (HMP) status, with a specific focus on the risk assessment and hazard profile results. The meeting provided an opportunity for stakeholders to contribute additional local-level information about hazard probability and impact on Fulton County.

Discussion Points

This section summarizes each discussion point addressed during the Steering Committee Risk Assessment Meeting.

Welcome and Introductions

Ms. Seville welcomed attendees to the meeting and the planning process. Mr. Subbio also welcomed attendees and introduced the purpose of the meeting.

Worksheet Completion Status

Mr. Subbio and Ms. Seville reviewed the municipal worksheets provided to Steering Committee representatives and identified the municipalities remaining. As of the start of the meeting, four municipalities still needed to provide completed worksheets; however, one municipal representative brought completed worksheets to the meeting. Two of the remaining three municipalities are expected to provide their completed worksheets prior to the end of January 2015.



MEETING NOTES

Risk Assessment

Ms. Stehli explained the organizational structure behind the Risk Assessment section in the HMP, including each hazard profile subsection (i.e., location and extent, range of magnitude, past occurrences, future occurrences, and vulnerability assessment), to provide the Steering Committee with a thorough understanding of the information researched and the process behind the final risk analysis.

Ms. Stehli then provided a brief overview of research results for each hazard profiled in the HMP, including the following hazards:

- Dam Failure
- Drought
- Earthquake
- Environmental Hazards (Hazardous Materials)
- Floods, Flash Floods, and Ice Jams
- Hailstorms
- Landslide
- Radon Exposure
- Subsidence and Sinkholes
- Tornados and Windstorms
- Transportation Accidents
- Wildfire
- Winter Storm

Mr. Subbio provided additional explanation to the Steering Committee regarding the process the Tetra Tech team used to estimate potential losses for the County. Specifically, he explained that Tetra Tech uses the Federal Emergency Management Agency's (FEMA) Hazards U.S. (HAZUS) software to identify specific loss numbers for the following scenarios:

- Earthquake: the 500-year mean return period (MRP) event
- Flood: the 1-percent annual chance flood
- Severe Wind Storms: the 100-year and 500-year MRP events

Steering Committee members had the opportunity to provide input and additional information to further enhance each hazard profile. Mr. Subbio and Ms. Stehli will ensure that this information is then included in the relevant hazard profile prior to completion of the draft HMP. Steering Committee attendees provided additional information on the following three hazards:

- Dam Failure Cowan's Gap is in Todd Township. The Meadow Grounds dam was drained approximately 2 years ago, and is currently dry. Tetra Tech will adjust the worst-case scenario information in the hazard profile.
- Hailstorm On or near May 26, 2010, the County experienced a severe hailstorm that caused approximately \$100,000 worth of damage. Thompson Township, in particular, was impacted by the



MEETING NOTES

hailstorm. The County will provide additional loss data and photographs of the event to Tetra Tech for inclusion in the HMP.

- Landslide Steering Committee members referenced a landslide event in Cowan's Gap that they learned about through the Pennsylvania Department of Environmental Protection (PADEP). Additional information about this event may not be available.
- Transportation Accidents/Environmental Hazards A Concentrated Animal Feeding Operations (CAFO) facility is expected to be built within the County in the near future. The construction of this facility has led to some public concern, as it will be built along U.S. Route 522 and Cove Creek. Much of the concern relates to the potential for increased truck traffic and its impact on local congestion, as well as ensuring the safe transportation of animal refuse. Although this is not the first CAFO to be built in the County, it will be one of the largest.

After summarizing the individual hazard profiles, Ms. Stehli shared the current draft risk analysis results and a handout detailing the analytical process. The Steering Committee reviewed the risk analysis and had the opportunity to ask questions about specific rankings and numbers. No major concerns with the analysis results were noted.

Next Steps

Mr. Subbio reviewed the following next steps with attendees:

- Risk Assessment Review The public Risk Assessment Review will be held on January 27, 2015, at 6:30 p.m., in the same location as the Steering Committee Risk Assessment Meeting. Steering Committee members were encouraged to attend the public meeting and to share information about the public meeting with interested stakeholders. Ms. Seville announced that the meeting had been publicly advertised in the local newspaper.
- Capabilities Assessment The Tetra Tech team is currently working on the Capabilities Assessment portion of the draft and will provide information updates or data requests to the Steering Committee, as needed.
- Mitigation Strategies Workshop Mr. Subbio and Ms. Seville will review calendar availability over the next few weeks to identify a time and date for the Mitigation Strategies Workshop. The date and time will then be shared with Steering Committee members as soon as it is confirmed.

With no further questions, Ms. Seville and Mr. Subbio thanked attendees for their time and participation.



Agenda

- Worksheet Completion Status
- Risk Assessment Results
- Next Steps
- Questions

Worksheet Completion Status

- Still need
 - Brush Creek Township
 - McConnellsburg Borough
 - Thompson Township
 - Valley-Hi Borough

Risk Assessment Results

- Dam Failure
 - 7 Dams; 3 High-Hazard
 - No history of dam failures
 - Everything within inundation zone is vulnerable





Risk Assessment Results

Drought

- History: 6 droughts since 1980
- \$1.4 million in lost crop insurance payments since 1948
- Exposure: 112,210 acres of farmland; \$53 million per year

Risk Assessment Results

Earthquake

- History: none with epicenters in the County
- Annualized Losses: \$5,117
- Losses from 500-year mean return period event: o \$420,548
 - o 603 tons of debris

Risk Assessment Results

- Environmental Hazards (Hazardous Materials)
 - 23 spills/releases since 2004
 - Entire County is vulnerable
 - Expected damage depends on the incident



Risk Assessment Results • Flood, Flash Flood, and Ice Jam (1% annual chance) - History Fulton County was declared a federal disaster area 7 times since 1954 6 major floods since 2010 - \$30,850,000 in exposed property value - Expected Losses: o \$16.9 million o 1,738 tons of debris o 614 households displaced o 37 people seeking shelter - 10



....

Risk Assessment Results

Hailstorm

- History: 11 hailstorms since 1950, up to 2.75 inches in diameter
- \$2,000 in property damage reported since 1950
- Exposure:
 - o 112,210 acres of farmland
 - o \$53 million per year

Risk Assessment Results

Landslide

- History: no recorded landslides
- Exposed Property Value: \$1.45 billion in property value over entire County
- Expected losses depend on the nature of the landslide

Risk Assessment Results

- Radon Exposure
 - High exposure potential
 - 72% of homes in the County have measured radon levels above 4 picoCuries per liter (pCi/L)
 - U.S. average is about
 1.3 pCi/L



Risk Assessment Results Subsidence and Sinkholes History: 4 recorded sinkholes and dozens of surface depressions Exposure: Over 4,000 people \$430 million in property value



0

Risk Assessment Results

Tornado, Windstorms

- History: 60 events since 1950
- Exposure: entire County's building stock
- Expected Losses 500-year Mean Return Period (MRP) (70-71 miles per hour [mph]):
 - o \$636,838
 - $_{\odot}$ Over 3,700 tons of debris
- Over \$5,800 in annualized losses

Risk Assessment Results

Transportation Accidents


- 1,476 major accidents, 2008-2012
- Damages depend on the nature of the accident
- Economic impacts
- 295 accidents/year expected



<section-header>**Risk Assessment Results**• Wildfire 18 wildfires, 2002-2013 18 pospure: 9,841 people 5,500+ structures \$854 million in property value

<section-header><section-header>






Next Steps

- Risk Assessment Review at Public Meeting on January 27, 2015
- Capabilities Assessment
- Mitigation Strategies Workshop Date/Time to be Determined (TBD)

Questions?

Thank you for your time!









FULTON COUNTY HAZARD MITIGATION PLAN UPDATE Steering Committee Risk Assessment Review Meeting Agenda

Tuesday, January 13, 2015 | 7:00 p.m. – 8:30 p.m.

- 1. Welcome
- 2. Worksheet Completion Status
- 3. Risk Assessment Results
 - a. Hazard Profiles
 - b. Risk Ranking

4. Next Steps

- a. Risk Assessment Review Public Meeting
- b. Capabilities Assessment
- c. Mitigation Strategies Workshop
- 5. Questions



4.4 Hazard Risk Ranking

As discussed in Section 4.2, "Hazard Identification," a comprehensive range of natural and non-natural hazards that pose significant risk to Fulton County were selected and considered in this plan update. However, it is recognized that the communities in Fulton County have differing levels of exposure and vulnerability to each of these hazards. It is important for each community participating in this plan update to recognize those hazards that pose the greatest risk to their community and direct their attention and resources accordingly to most effectively and efficiently manage risk.

To this end, a relative hazard risk ranking process was conducted for the county using the "Risk Factor" (RF) methodology identified in Section 5 and Appendix 9 of Pennsylvania's All-Hazard Planning Standard Operating Guide (October 2013). Per this guidance:

"The RF approach produces numerical values that allow identified hazard to be ranked against one another (the higher the RF value, the greater the hazard risk). RF values are obtained by assigning varying degrees of risk to five categories for each hazard: *probability, impact, spatial extent, warning time* and *duration*.

To calculate the RF value for a given hazard, the assigned risk value for each category is multiplied by the weighting factor. The sum of all five categories equals the final RF value, as demonstrated in the example equation:

Example Equation

RF Value = [(Probability x .30) + (Impact x .30) + (Spatial Extent x .20) + (Warning Time x .10) + (Duration x .10)]

Hazards identified as high risk have risk factors greater than or equal to 2.5. Risk Factors ranging from 2.0 to 2.4 are considered moderate risk hazards. Hazards with Risk Factors less than 2.0 are considered low risk."

Table 4.4-1 identifies the five risk assessment categories, the criteria and associated indices used to quantify their risk, and the suggested weighting factor applied to each risk assessment category. Table 4.4.-2 then shows the categories' values for Fulton County, and each hazard's Risk Factor.



Summary of Ris	k Factor (RF) Appr	roach			
Risk	Degree of Risk				Weight
Assessment Category	Level	Criteria		Index	Value
PROBABILITY	UNLIKELY	LESS THAN 1% ANNUAL	1		
What is the likelihood of a hazard event	POSSIBLE	BETWEEN 1% & 49.9% #	ANNUAL PROBABILITY	2	30%
occurring in a given vear?	LIKELY	BETWEEN 50% & 90% A	NNUAL PROBABILITY	3	50%
year	HIGHLY LIKELY	GREATER THAN 90% AN		4	
IMPACT In terms of injuries,	MINOR	PROPERTY DAMAGE 8 ON QUALITY OF SHUTDOWN OF CRITIC/ MINOR INJURIES ONLY PROPERTY IN AFFECTE DESTROYED. COMP		1	
damage, or death, would you anticipate impacts to be minor, limited, critical, or catastrophic when a significant hazard event occurs?	CRITICAL	DAY. MULTIPLE DEATHS// MORE THAN 25% OF PF AREA DAMAGED OR DE SHUTDOWN OF CRIT MORE THAN ONE WEEF HIGH NUMBER O	3	30%	
	CATASTROPHIC	AFFECTED AREA DAM/ COMPLETE SHUTDO FACILITIES FOR 30 DAY	4		
SPATIAL EXTENT	NEGLIGIBLE	LESS THAN 1% OF AREA AFFECTED		1	
How large of an area could be impacted by	SMALL	BETWEEN 1 & 10.9% OF	2	20%	
a hazard event? Are impacts localized or	MODERATE	BETWEEN 11 & 25% OF	3	2010	
regional?	LARGE	GREATER THAN 25% OF	4		
WARNING TIME	MORE THAN 24 HRS	SELF-DEFINED	(NOTE: Levels of	1	
lead time associated with the hazard event? Have warning measures been	12 TO 24 HRS	SELF-DEFINED	warning time and criteria that define them may be	2	10%
	6 TO 12 HRS	SELF-DEFINED	adjusted based on hazard addressed.)	3	
implemented?	LESS THAN 6 HRS	SELF-DEFINED		4	
DUDATION	LESS THAN 6 HRS	SELF-DEFINED	(NOTE: Levels of	1	
DURATION How long does the	LESS THAN 24 HRS	SELF-DEFINED	warning time and criteria that define them may be	2	10%
hazard event usually last?	LESS THAN 1 WEEK	SELF-DEFINED	adjusted based on hazard addressed.)	3	
	MORE THAN 1 WEEK	SELF-DEFINED	Hotere addreaded.)	4	

Table 4.4-1. Summary of Risk Factor (RF) Approach

Source: Pennsylvania's All-Hazard Planning Standard Operating Guide (October 2013)



HAZARD	NATURAL	RISK ASSESSMENT CATEGORY			RISK		
RISK	HAZARDS	PROBABILITY	IMPACT	SPATIAL EXTENT	WARNING TIME	DURATION	FACTOR (RF)
	Flood	4	4	4	3	4	3.9
	Winter Storm	4	3	4	1	4	3.4
HIGH	Tornadoes and Windstorms	4	2	4	3	4	3.3
	Drought	3	1	4	1	4	2.5
	Radon Exposure	3	1	1	4	1	1.9
	Wildfire	1	2	1	4	2	1.7
LOW	Landslide	1	1	1	4	4	1.6
P	Subsidence and Sinkholes	1	1	1	4	4	1.6
	Hailstorm	1	2	1	3	1	1.5
	Earthquake	1	1	1	4	1	1.3

Table 4.4-2. Risk Ranking for Fulton County

HAZARD	MAN-MADE	RISK ASSESSMENT CATEGORY					RISK
RISK	HAZARDS	PROBABILITY	IMPACT	SPATIAL EXTENT	WARNING TIME	DURATION	FACTOR (RF)
HIGH	Transportation Accident	4	2	2	4	2	2.8
Ĕ	Environmental Hazards	3	2	2	4	3	2.6
MODERATE	Dam Failure	1	3	2	4	3	2.3





FULTON COUNTY HAZARD MITIGATION PLAN UPDATE Steering Committee Risk Assessment Review Meeting



Tuesday, January 13, 2015 | 7:00 p.m. - 8:30 p.m.

NAME	AGENCY/ORGANIZATION	E-MAIL ADDRESS	TEL.
Denise Grissinger	Ayr Two	drae parnet	485-4907
tab Stat	ていてのうちみあ	rstraitle Ca Futton. A. UM	485-320
Jim Kensteller	PEMA C/A		717-651-7064
Ed Mickin		emicken @ Pa. Cor	485-3515
Mank Seville	Ŷ	Alseville co. fullon. pa.us	485-3717
John Keefer	lelfast Tup	; ktruckn of montiernet, net	2460-918
GARY 1-16 PICINS	AUR TWP		552-3080
La Ana hebouch	Licking Preektus	lickinscreekol @	717-830-3115
ERIC RECKNER	AN 7	EBR 1890 AUL, COM 717, 294-392	717-294-39.
Donna Welsh	ArcTingtalle	Welsh 5977 @yahoo, cin 717-860-6823	3-093-611
Inin Dasker	Commission AYR		
Tony Subbio	Tetra Tech, Inc	tony. Subbio Ctatech an 217-545-350	717-545-358
Alysse Stehli	Tetra lech Inc	alysse. Stehli@detratech.com 717-545-3520	17-545-35

Page 1 of 2



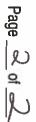


FULTON COUNTY HAZARD MITIGATION PLAN UPDATE Steering Committee Risk Assessment Review Meeting



Tuesday, January 13, 2015 | 7:00 p.m. – 8:30 p.m.

NAME	AGENCY/ORGANIZATION	E-MAIL ADDRESS	TEL.
JEFF CROFT	DUBLIN TWP	JCROFT1961 @YAHOO.COM 717-491-0676	717-491-0676
)*			







Date	January 27, 2015	Time	6:30 – 8:15 p.m.						
Location	Fulton County Emergency Management Agen	cy (EMA)	/ 9-1-1, McConnellsburg, PA						
	Mary K. Seville, Fulton County Planning Comn	nission							
	Ruth Strait, Fulton County EMA/ 9-1-1								
	Jim Kerstetter, Pennsylvania Emergency Management Agency Lorne Swope, Ayr Township Resident								
	Judy Weglarski, McConnellsburg Borough ResidentMarjorie Hudson, Ayr Township Resident								
Attendees	Joseph Erwin, Thompson Township Resident								
	Nancy Erwin, Thompson Township Resident								
	Dave Fant, Thompson Township Resident								
	Joanne Reckner, Thompson Township Resident Donna Welsh, Ayr Township Eric Reckner, Thompson Township								
	Alysse Stehli, Tetra Tech, Inc. (Tetra Tech)								

Purpose

The purpose of the Public Risk Assessment Meeting was to provide an update regarding the status of the Fulton County Hazard Mitigation Plan (HMP), with a specific focus on the risk assessment and hazard profile results. The meeting provided an opportunity for County residents to contribute additional local-level information about hazard frequency and impact on Fulton County.

Discussion Points

This section summarizes each discussion point addressed during the Public Risk Assessment Meeting.

Welcome and Introductions

Ms. Seville welcomed attendees to the meeting and the planning process, and gave a brief overview of the evening's agenda.

Hazard Mitigation Planning Process

Ms. Stehli reviewed some of the core concepts and terms associated with hazard mitigation planning to familiarize residents with the process. She explained the official definition of hazard mitigation as provided by the Federal Emergency Management Agency (FEMA), and how it coordinates with other aspects of disaster management.

Ms. Stehli next reviewed the planning process and explained the purpose behind a County HMP. She gave a brief review of the main components of the plan, including the risk assessment, capability assessment, mitigation strategy, and other sections, along with the approval process so that the County can adopt the HMP as an official document. Ms. Stehli highlighted that the HMP is a multi-jurisdictional plan and reflects both the County as a whole and its



individual municipalities. Ms. Stehli concluded that this information would aid residents in understanding the importance of the risk assessment portion of the plan (explained in more detail later in the meeting).

Risk Assessment

Ms. Stehli explained the organizational structure behind the risk assessment section in the HMP, including each hazard profile subsection (location and extent, range of magnitude, past occurrences, future occurrences, and vulnerability assessment) to provide County residents with a thorough understanding of the information researched and the process behind the final risk analysis.

Ms. Stehli then provided a brief overview of research results for each hazard profiled in the HMP, including the following hazards:

- Dam Failure
- Drought
- Earthquake
- Environmental Hazards (Hazardous Materials)
- Floods, Flash Floods, and Ice Jams
- Hailstorms
- Landslide
- Radon Exposure
- Subsidence and Sinkholes
- Tornados and Windstorms
- Transportation Accidents
- Wildfire
- Winter Storm

During the hazard profile overviews, Ms. Stehli also referenced the process Tetra Tech used to estimate potential losses for the County. Specifically, she explained that Tetra Tech uses the FEMA Hazards U.S. (HAZUS) software to identify specific loss numbers for the following scenarios:

- Earthquake: the 500-year mean return period (MRP) event
- Floods, Flash Floods, and Ice Jams: the 1-percent annual chance flood
- Tornados and Windstorms: the 100-year and 500-year MRP events for wind

For loss and exposure estimates that were not determined through the HAZUS program, Ms. Stehli explained how those numbers were calculated in each relevant hazard description.

County residents had the opportunity to provide input and additional information to further enhance each hazard profile. Ms. Stehli will ensure that this information is included in the relevant hazard profile prior to completion of the draft HMP. While this discussion occurred at the end of the presentation, it has been included in this portion of the notes due to its relationship with Fulton County hazards.

During the discussion, County residents mostly focused on the importance and number of the Concentrated Animal Feeding Operations (CAFO) facilities in the County; however, they also noted that Fulton County contains gas lines and is a major biosolids center for waste disposal. With regards to the CAFO facilities, residents noted that the



facilities tie into a number of different potential hazards, including environmental hazards, public health concerns (i.e., infectious diseases), security, flooding, fire, sinkholes, transportation accidents, and drought. Most of the concern regarding these hazards relates to the amount of manure and animal waste produced by the CAFO facilities and the current lack of any regulations regarding the transport and use of manure. Based on the scope of the public's concern voiced at the meeting, Ms. Seville and Ms. Stehli will engage in a discussion with the Tetra Tech Project Manager on how best to include all the relevant information. County residents were encouraged to use the contact information provided in the presentation to e-mail any relevant documents, personal experiences, and photographs that they believe would enhance the County HMP.

After summarizing the individual hazard profiles, Ms. Stehli shared the current draft risk analysis results and a handout detailing the analytical process. The County residents reviewed the risk analysis and had the opportunity to ask questions about specific rankings and numbers. No major concerns with the analysis results were noted, although one resident asked for the drought impact rating to be raised due to the agricultural impact in the County.

Next Steps

Ms. Stehli reviewed the following next steps with attendees:

- Capabilities Assessment Tetra Tech is currently working on the Capabilities Assessment portion of the draft and will provide information updates or data requests as needed.
- Mitigation Strategies Workshop Mr. Subbio and Ms. Seville will review calendar availability over the next few weeks to identify a time and date for the Mitigation Strategies Workshop. The date and time will then be shared with Steering Committee members as soon as it is confirmed. The public meeting will be advertised in the same manner as the Public Risk Assessment meeting and will most likely occur in mid-February 2015.
- Submission to the Pennsylvania Emergency Management Agency (PEMA) and FEMA –Tetra Tech currently
 plans to submit the initial draft to PEMA for review by mid-April 2015 and to FEMA by early May 2015,
 barring any unexpected schedule changes. The Fulton County HMP will ideally receive its "Approval
 Pending Adoption (APA)" status by mid-summer.

After the discussion-and-questions portion of the presentation, Ms. Seville and Ms. Stehli thanked attendees for their time and participation.





Agenda

- Welcome
- Hazard Mitigation Planning Process
- Risk Assessment Results
- Next Steps
- Questions


Welcome





- Hazard Mitigation: Any cost-effective action taken to eliminate or reduce the long-term risk to life and property from natural and technological hazards.
- Hazard Mitigation Planning Process

 (arganize • (arganiz

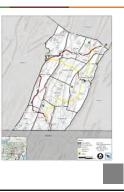


Hazard Mitigation Planning Process

- Update the Risk Assessment
- Update the Capabilities Assessment
- Update the Mitigation Strategy
- Update Other Sections of the HMP
- Submit the HMP for Review
- Adopt the HMP
- Implement the HMP

Risk Assessment Results

- Dam Failure
 - 7 Dams; 3 High-Hazard
 - No history of dam failures
 - Everything within inundation zone is vulnerable





Drought

- History: 6 droughts since 1980
- \$1.4 million in lost crop insurance payments since 1948
- Exposure: 112,210 acres of farmland; \$53 million per year

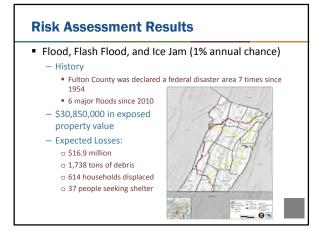
Risk Assessment Results

Earthquake

- History: none with epicenters in the County
- Annualized Losses: \$5,117
- Losses from 500-year mean return period event: o \$420,548
 - o 603 tons of debris

Risk Assessment Results Environmental Hazards (Hazardous Materials) 23 spills or releases since 2004 Entire County is vulnerable Expected damage depends on the incident





Hailstorm

- History: 11 hailstorms since 1950, up to 2.75 inches in diameter
- \$102,000 in property damage reported since 1950
- Exposure:
 - o 112,210 acres of farmland
 - \circ \$53 million per year

Risk Assessment Results

Landslide

- History: no recorded landslides; possibly one in Todd Township near Cowan's Gap
- Exposed Property Value: \$1.45 billion in property value over entire County
- Expected losses depend on the nature of the landslide



Radon Exposure

1.3 pCi/L

- High exposure potential
- 72% of homes in the County have measured radon levels above 4 picoCuries per liter (pCi/L)
 U.S. average is about



Risk Assessment Results

- Subsidence and Sinkholes

 History: 4 recorded sinkholes and dozens of surface
 - depressions – Exposure:
 - o Over 4,000 people
 - o \$430 million in property value



Risk Assessment Results

- Tornado, Windstorms
 - History: 60 events since 1950
 - Exposure: entire County's building stock
 - Expected Losses: 500-year Mean Return Period (MRP) (70-71 miles per hour [mph])
 - o \$636,838
 - o Over 3,700 tons of debris
 - Over \$5,800 in annualized losses



- Transportation Accidents
 - 1,476 major accidents, 2008-2012Damages depend on the nature of
 - the accident — Economic impacts
 - 295 accidents/year expected




Risk Assessment Results


- Wildfire
 - 18 wildfires, 2002-2013
 - Exposure:
 - o 9,841 people

5,500+ structures
 \$854 million in property value











Next Steps

- Capabilities Assessment
- Mitigation Strategies Workshop Date/Time to be Determined
- Plan Drafted by early March 2015
- Submit to PEMA by mid-April 2015
- Submit to FEMA in early May 2015
- "Approvable Pending Adoption" by mid-July 2015

Questions?

Thank you for your time!









FULTON COUNTY HAZARD MITIGATION PLAN UPDATE Risk Assessment Review Meeting



Tuesday, January 27, 2015 | 6:30 p.m. – 8:00 p.m.

117-294-3922			
11-11	Collecter and com	Thompson TownShip	Danie torknow
1. 1 (72 7459	plantaster Jahov.com	Throughow pourskeip	Austan (Fant)
	5		10 1
11 1402	Neho NE 210 gnail 2004	11	MANUN EVUIN
m 717-573-2081	agingapes@gmil.com	LOSEPH ERWIN Thompson Township	JOSEPH ERWIN
1. com	webstersmill@aol.com	Marjorie Hubson AYR Turp. RESIDENT	Marjorie Hubson
917-45-3201		fulton annty EMA/911	Rich Shout
117-485-3717		Fulton County Planning	Mary & Seville
cm 417-860-6 ras	Welsh S977 Qyahoo ic cn	Ay R township EMC	Donna Welsh
m 717 485 0290	ja88zz@ yahoo, com	Boro	Judy Wexlerski
111-294-3922	EBRISTE AUL. COM	THUMPSON THP	ERIC RECENCE
717-651-7064	JAMKERSTET@ PA. GOU	Pema ela	Jim Kenstetter
117-485-3748 *	c		Swape, LOFN &
117-545-35ED	alusse stehligheratech.	Teralech	Alusse Stehli
TEL.	E-MAIL ADDRESS	AGENCY/ORGANIZATION	NAME

Page 1 of

6





Date	February 17, 2015 Time 6:30 – 8:00 p.m.								
Location	Fulton County Emergency Management Agency (EMA) / 9-1-1, McConnellsburg, PA								
	Irvin Dasher, Fulton County Commissioner								
	Mary K. Seville, Fulton County Planning Commission								
	Ruth Strait, Fulton County EMA/ 9-1-1								
	Paul Johnston, Fulton County Chamber of Commerce and Tourism								
	Jim Kerstetter, Pennsylvania Emergency Management Agency								
	Delmas F. Bard, Brush Creek Township								
	Denise Grissinger, Ayr Township								
	Marlin Harr, Ayr Township								
	Eric Reckner, Thompson Township								
Attendees	Joanne Reckner, Thompson Township								
Allenuees	Donna Welsh, Ayr Township								
	Carolyn Wills, Union Township								
	Randy Wills, Union Township								
	Martin Hann, McConnellsburg Borough Resident								
	Marjorie Hudson, Ayr Township Resident								
	Lorne Swope, Ayr Township Resident								
	Deb Buterbaugh, American Red Cross								
	Dave Cubbison, Bedford County EMA								
	Donald Schwartz, Bedford County Planning Commission								
	Tony Subbio, Tetra Tech, Inc. (Tetra Tech)								

Purpose

The purpose of the Mitigation Solutions Workshop was to begin the process of identifying mitigation actions to include in the updated Fulton County Hazard Mitigation Plan (HMP). The workshop provided an opportunity for County residents to contribute local-level information about the impacts of hazards on the County and its municipalities.

Discussion Points

This section summarizes each discussion point addressed during the Mitigation Solutions Workshop.

Welcome and Introductions

Ms. Seville welcomed attendees to the meeting, and all attendees introduced themselves.



Capabilities Assessment Results

Mr. Subbio reviewed the Capabilities Assessment Results with the group, and highlighted a few specific capabilities within each category. Results from Thompson Township and McConnellsburg Borough were not incorporated into the tables yet, but will appear in the HMP itself. Valley-Hi Borough is not expected to participate in the planning process¹.

Within the Planning and Regulatory Capability, all of the municipalities and the County had adopted the 2010 HMP. All municipalities and the County reported having a current Emergency Operations Plan (EOP). All of the municipalities have subdivision regulations in place.

In the Administrative and Technical Capability, only the County and two townships have planners with land use or land development knowledge. The County and half of the municipalities reported having an emergency manager, though Commonwealth law requires that all municipalities have one. Only Dublin Township reported having a National Flood Insurance Program (NFIP) Floodplain Administrator, though all of the municipalities reported participating in the NFIP and having a Floodplain Administrator is a requirement of the NFIP.

Few municipalities reported having much Fiscal Capability. Several municipalities have leveraged the Community Development Block Grant to recover from hazard impacts. A few municipalities reported having water or sewer fees that could be used for mitigation.

Five municipalities reported that their officials are "very willing" to implement hazard mitigation, even if met with some local opposition. The County and five municipalities reported that officials are "moderately-" or "moderately to very willing" to do so. Union Township had indicated that its officials are between "moderately-" and "unwilling to moderately willing," but Township representatives later changed it to "moderately willing."

Only Brush Creek Township reported having a high capability in any category, specifically in its Administrative and Technical Capability. Municipalities reported having moderate or limited capability overall.

Review Existing Mitigation Strategy

Mr. Subbio reviewed the Goals and Objectives from the 2010 HMP, pointing out that they are aligned with the categories of mitigation actions that existed at the time. Mr. Swope discussed the Concentrated Animal Feeding Operation (CAFO) facility that is planned in the County, and how Goals 2 and 4 applied to allowing the facility to operate in the County.

After reviewing the existing Goals and Objectives, Mr. Subbio gave attendees a few minutes to review the summary of the status of the mitigation actions from the 2010 HMP. He explained that actions marked as "Completed" will be removed from the plan; actions marked as "Continuous" show that they have been integrated into the County's or municipalities' ongoing operations, and will be listed in the updated HMP as such; and actions marked as "No Progress/Unknown" should be reviewed again and will likely be included in the updated HMP.

Develop the Updated Mitigation Strategy

Mr. Subbio initiated discussions regarding the updated mitigation strategy and specific features that participants would like to see in the update. None of the municipalities made comments on the existing Goals and Objectives in

¹ Any references to "all municipalities" does not factor Valley-Hi Borough in the group.



their Mitigation Strategy 5-Year Mitigation Plan Review worksheets. Attendees indicated that the existing Goals and Objectives are still valid and should be carried over into the updated HMP.

Mr. Subbio then reviewed the categories of mitigation actions: Local Plans and Regulations; Structure and Infrastructure; Natural Systems Protection; and Education and Awareness. He provided several examples of mitigation actions that jurisdictions may wish to include in the HMP, including acquisition, relocation, elevation, or flood-proofing vulnerable structures; reviewing and revising regulations; supporting County-wide efforts like a new emergency radio system; or cross-training personnel. He explained that studying and determining solutions to certain problems (such as flooding), and implementing those solutions as funding is available, can be included as mitigation actions.

The group discussed possible mitigation actions, including the following:

- Working with the Federal Emergency Management Agency (FEMA) to determine base flood elevations throughout the County
- Addressing the flooding problem in Harrisonville in Licking Creek Township
- Addressing the 3rd Street Bridge in McConnellsburg
- Rehabilitating the bridge on Tannery Road in Dublin Township
- Studying and identifying a solution for land creep on I-70 at the Amaranth exit

Mr. Subbio asked that the residents in attendance regarding the CAFO facility work with their municipalities' representatives to identify implementable mitigation actions. Municipal representatives will provide information to Ms. Seville, and Ms. Seville will forward the information to Mr. Subbio for inclusion in the HMP. Mr. Subbio introduced the attendees to the Mitigation Action Worksheet and stated that one worksheet would be filled out for each mitigation action. Tetra Tech will complete the forms with the information provided by the municipal representatives.

Next Steps

Mr. Subbio reviewed the following next steps with attendees:

- Mitigation actions are due to Ms. Seville by February 27, 2015.
- Tetra Tech will work with the County and its municipalities to finalize the updated mitigation strategy.
- The updated mitigation strategy will be reviewed at a public meeting in mid-March 2015.
- The full draft of the updated HMP will be completed at the end of March 2015. Tetra Tech will conduct a plan draft review meeting with the Steering Committee, incorporate the Committee's comments into the draft, and publish the draft plan for public review on the project website.

Ms. Seville and Mr. Subbio thanked attendees for their time and participation.



Agenda

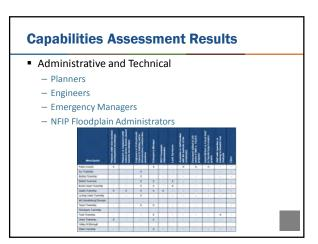
- Welcome
- Capabilities Assessment Results
- Review Existing Mitigation Strategy
- Develop the Updated Mitigation Strategy
- Next Steps
- Questions



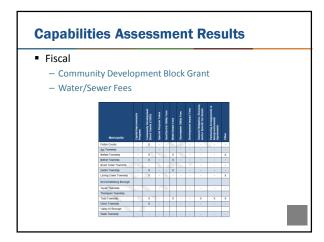
Capabilities Assessment Results

- Emergency Management
 - County
 - Local
- National Flood Insurance Program (NFIP)
- Community Rating System

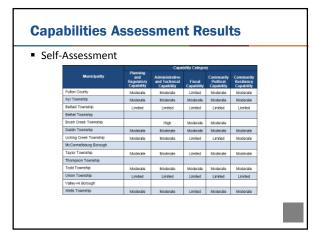










Capabilities Assessment Results Political - Very Willing - Unwilling Aut Township x Bethel Townshi rush Creek 1 Dublin Tow х hip ing Creek х McConnelisburg Borough Thompson Townshi odd Township Inion Township х Hi Bor Wells Township х













Develop the Updated Mitigation Strategy

- Reduce the likelihood of hazard impacts
- Lessen the impact of hazards

Develop the Updated Mitigation Strategy

- Goals and Objectives
- Categories of Mitigation Actions
 - Local Plans and Regulations
 - Structure and Infrastructure
 - Natural Systems Protection
 - Education and Awareness

Develop the Updated Mitigation Strategy

Example Mitigation Actions

- Acquisition, elevation, relocation, flood-proofing of structures
- Review and revise local regulations to minimize risk from hazards
- Support County-wide planning efforts
- Cross-train personnel to build technical capability
- Study a problem area to identify specific solutions

Develop the Updated Mitigation Strategy

- Identify Additional Mitigation Actions
 - Pretend you have all the time and money in the world!
 - What plans or regulations does your municipality need?
 - What information do you need to provide to your residents and visitors?
 - What additional staff do you need?
 - Where are your problem areas? What can be done about them?
 - Flooding
 - Traffic accidents

Develop the Updated Mitigation Strategy

Mitigation Action Worksheet





Next Steps

- Submit mitigation actions by February 27, 2015
- Finalize the Updated Mitigation Strategy
- Review Updated Mitigation Strategy (meeting in mid-March 2015)
- Complete the Draft by the end of March 2015

Questions?

Thank you for your time!









Tuesday, February 17, 2015 | 6:30 p.m. – 8:00 p.m.

1. Welcome

2. Capabilities Assessment Results

3. Review Existing Mitigation Strategy

- a. Goals and Objectives Review
- b. Status of 2010 Mitigation Actions

4. Develop the Updated Mitigation Strategy

- a. Goals and Objectives
- b. Categories of Mitigation Actions
- c. Example Mitigation Actions
- d. Identify Additional Mitigation Actions
- e. Mitigation Action Worksheet

5. Next Steps

- a. Collect Mitigation Actions
- b. Finalize the Updated Mitigation Strategy
- c. Review the Updated Mitigation Strategy
- d. Complete the Draft
- 6. Questions



Fulton County Mitigation Solutions Workshop

Capabilities Assessment Tables

						-			-				-		-	-	_	-						
Municipality	Hazard Mitigation Plan	EOP	Disaster Recovery Plan	Evacuation Plan	COOP Plan	NFIP	NFIP – CRS	Floodplain Regulations	Floodplain Mgmt. Plan	Zoning Regulations	Subdivision Regulations	Comprehensive Land Use Plan (or General, Master, or Growth Mgmt. Plan)	Open Space Mgmt. Plan	Stormwater Mgmt. Plan/Ordinance	Natural Resource Protection Plan	Capital Improvements Plan	Economic Dev. Plan	Historic Preservation Plan	Farmland Preservation	Building Code	Fire Code	Firewise	Storm Ready	Other
Fulton County	Х	Х	-	-	Х	Х	-	-	-	-	-	Х	Х	Х	-	-	-	-	-	-	-	-	Х	-
Ayr Township	Х	Х	-	-	-	Х	-	-	-	-	Х	-	-	Х	-	-	-	-	-	Х	-	-	Х	Х
Belfast Township	Х	Х	-	-	-	Х	-	-	-	-	Х	Х	Х	Х	-	-	-	-	-	Х	-	-	Х	-
Bethel Township	Х	Х	-	-	-	Х	-	-	-	-	Х	Х	Х	Х	-	-	-	-	-	-	-	-	Х	-
Brush Creek Township	Х	Х	-	-	-	Х	-	-	-	-	Х	Х	-	Х	-	-	-	-	Х	Х	-	-	Х	-
Dublin Township	Х	Х	-	-	-	Х	-	-	Х	-	Х	Х	Х	Х	-	-	-	-	-	Х	-	-	Х	Х
Licking Creek Township	Х	Х	-	-	Х	Х	-	Х	-	-	Х	Х	Х	х	-	-	-	-	-	Х	-	-	Х	Х
McConnellsburg Borough																								
Taylor Township	Х	Х	-	-	-	Х	-	-	-	-	Х	Х	Х	Х	-	-	-	-	Х	Х	-	-	Х	-
Thompson Township																								
Todd Township	Х	Х	-	-	-	Х	-	Х	Х	-	Х	Х	Х	х	-	-	-	-	-	Х	-	-	Х	-
Union Township	Х	Х	-	-	-	Х	-	-	-	-	Х	Х	Х	х	-	-	-	-	Х	Х	-	-	Х	-
Valley-Hi Borough																								
Wells Township	Х	Х	-	-	-	Х	-	Х	Х	Х	Х	-	-	-	-	-	-	-	-	Х	-	-	Х	-

Table Error! No text of specified style in document.-1: Planning and Regulatory Capability

Note: The "X" indicates that the municipality currently has this capability in place. A "-" indicates no capability is currently in place, and a blank space indicates no response was received from the municipality.



			0 21 11000000				1 1				
Municipality	Planners (with land use/land development knowledge)	Planners or Engineers (with natural and/or human caused hazards knowledge)	Engineers or Professionals trained in building and/or infrastructure construction practices	Emergency Manager	NFIP Floodplain Administrator	Land Surveyors	Scientists or Staff familiar with the hazards of the community	Personnel skilled in GIS and/or FEMA's HAZUS program	Grant Writers or Fiscal Staff to handle large/complex grants	Staff with expertise or training in Benefit-Cost Analysis	Other
Fulton County	Х	-	-	Х	-	-	Х	Х	Х	-	-
Ayr Township	-	-	Х	-	-	-	-	-	-	-	-
Belfast Township	-	-	Х	-	-	-	-	-	-	-	-
Bethel Township	-	-	Х	Х	-	Х	-	-	-	-	-
Brush Creek Township	-	-	Х	Х	-	Х	-	-	-	-	-
Dublin Township	X	Х	Х	Х	Х	-	-	-	-	-	-
Licking Creek Township	-	-	Х	-	-	-	-	-	-	-	-
McConnellsburg Borough											
Taylor Township	-	-	Х	Х	-	-	-	-	-	-	-
Thompson Township											
Todd Township	-	-	-	Х	-	-	-	-	-	Х	-
Union Township	Х	-	-	Х	-	-	-	-	-	-	-
Valley-Hi Borough											
Wells Township	-	-	-	Х	-	-	-	-	-	-	-

Table 5-2: Administrative and Technical Capability

Note: The "X" indicates that the municipality currently has this capability in place. A "-" indicates no capability is currently in place, and a blank space indicates no response was received from the municipality.

		1000 5			1					
Municipality	Capital Improvements Program	Community Development Block Grants (CDBG)	Special Purpose Taxes	Gas/Electric Utility Fees	Water/Sewer Fees	Stormwater Utility Fees	Development Impact Fees	General Obligation, Revenue, and/or Special Tax Bonds	Partnering Arrangements or Intergovernmental Agreements	Other
Fulton County	-	Х	-	-	-	-	-	-	-	-
Ayr Township	-	-	-	-	-	-	-	-	-	-
Belfast Township	-	Х	-	-	Х	-	-	-	-	Х
Bethel Township	-	Х	-	-	Х	-	-	-	-	-
Brush Creek Township	-	-	-	-	-	-	-	-	-	-
Dublin Township	-	Х	-	-	Х	-	-	-	-	-
Licking Creek Township	-	Х	-	-	-	-	-	-	-	Х
McConnellsburg Borough										
Taylor Township	-	-	-	-	-	-	-	-	-	-
Thompson Township										
Todd Township	-	х	-	-	Х	-	-	х	Х	Х
Union Township	-	х	-	-	-	-	-	-	-	-
Valley-Hi Borough										
Wells Township	-	-	-	-	-	-	-	-	-	-

Table 5-3: Fiscal Capability

Note: The "X" indicates that the municipality currently has this capability in place. A "-" indicates no capability is currently in place, and a blank space indicates no response was received from the municipality.

Municipality	Very Willing	Moderate to Very Willing	Moderately Willing	Unwilling to Moderately Willing	Unwilling
Fulton County		х			
Ayr Township	Х				
Belfast Township	Х				
Bethel Township	Х				
Brush Creek Township	Х				
Dublin Township	Х				
Licking Creek Township			х		
McConnellsburg Borough					
Taylor Township			х		
Thompson Township					
Todd Township		х			
Union Township			х	Х	
Valley-Hi Borough					
Wells Township			Х		

Table 5-4: Political Capability

Table 5-5. Capability Self-Assessment Matrix

		Capab	ility Category	1	
Municipality	Planning and Regulatory Capability	Administrative and Technical Capability	Fiscal Capability	Community Political Capability	Community Resiliency Capability
Fulton County	Moderate	Moderate	Limited	Moderate	Moderate
Ayr Township	Moderate	Moderate	Moderate	Moderate	Moderate
Belfast Township	Limited	Limited	Limited	Limited	Limited
Bethel Township					
Brush Creek Township		High	Moderate	Moderate	
Dublin Township	Moderate	Moderate	Moderate	Moderate	Moderate
Licking Creek Township	Moderate	Moderate	Limited	Limited	Moderate
McConnellsburg Borough					
Taylor Township	Moderate	Moderate	Limited	Moderate	Moderate
Thompson Township					
Todd Township	Moderate	Moderate	Moderate	Moderate	Moderate
Union Township	Limited	Limited	Limited	Limited	Limited
Valley-Hi Borough					
Wells Township	Moderate	Moderate	Limited	Moderate	Moderate

Fulton County Mitigation Solutions Workshop

Existing Goals and Objectives

Goal 1: Prevent hazards from impacting the community.

- Objective 1.A Work with the municipalities to create and/or update land use regulations (e.g., zoning, subdivision, and land development).
- Objective 1.B Complete and/or update stormwater management plans for all the watersheds in the County.
- Objective 1.C Address areas of roadways that are vulnerable to hazard impacts.

Goal 2: Protect the people, property, and environment in hazard areas.

Objective 2.A Examine property protection measures and their applicability to the community.

Objective 2.B Identify hazard areas in which property protection measures would be most effective.

Goal 3: Maintain and enhance emergency services capabilities in the community.

- Objective 3.A Ensure adequate communications capabilities among emergency response organizations.
- Objective 3.B Continue to train municipal Emergency Management Coordinators on hazard protection and response.
- Objective 3.C Ensure adequate water supply to fight urban and wildland fires.

Goal 4: Protect natural resources within the hazard areas.

- Objective 4.A Continue working with the Conservation District to ensure that the County's natural resources are protected.
- Objective 4.B Maintain environmental education programs that the conservation and extension offices conduct, and perhaps create new ones.

Goal 5: Ensure that stakeholder groups have necessary information to mitigate against hazard impacts.

- Objective 5.A Continue StormReady program participation.
- Objective 5.B Update and maintain the County Web site with current information from all departments.
- Objective 5.C Maintain the linkage between the County GIS and tax assessment records to obtain information on condition, number of stories, and age of construction.

Fulton County Mitigation Solutions Workshop

Review of Existing Mitigation Actions

Description	Jurisdiction	Status	Review Comments
1.A.1 – Conduct workshops and training for municipal officials on the benefits of land use regulations to protect new and existing structures and infrastructure.	County and All Municipalities	In Progress	 Bethel Township, Dublin Township, and Todd Township noted "No Progress/Unknown" for this action. Dublin Township specifically noted that they have not seen any trainings on this topic. Fulton County and Thompson Township marked this action as "Continuous."
1.B.1 – Create and maintain stormwater management plans for the County's watersheds.	County and All Municipalities	Complete	 This action has been completed by the County (in 2011), Dublin Township, Thompson Township, and Todd Township. Thompson Township noted this action as "Continuous" to indicate regular maintenance.
1.C.1 – Redesign the Timber Ridge Road, Great Cove Road (US-522) intersection to provide adequate sight distance for motorists turning from Timber Ridge Road.	Belfast Township	Completed	 No additional comments noted by Belfast Township. Fulton County and Thompson Township also marked this action as "Completed."
1.C.2 – Lower and slope the road bank at the intersection of Sipes Mill Road (SR 4001) and Palmer Road (T-383) to increase visibility when entering Sipes Mill Road.	Belfast Township	Completed	 SR 4001 has been changed to T- 379.
1.C.3 – Replace three tiles on Johnstons Drive with one squash tile.	Todd Township	In Progress	 Township Engineer in process of reviewing for dirt and gravel grant.
1.C.4 – Construct a bridge on Creek Road (T-388) in Licking Creek Township over the creek fording.	Licking Creek Township	No Progress / Unknown	 No additional comments noted by municipality or County.
1.C.5 – Replace the road tile on Back Hollow Road in Harrisonville.	Licking Creek Township	Completed	 No additional comments noted by municipality or County.
1.C.6 – Increase visibility at the intersection of Great Cove Road (US-522) and Alpine Road.	Bethel Township	No Progress / Unknown	 No additional comments noted by municipality or County.
1.C.7 – Increase visibility at the intersection of Great Cove Road (US-522) and Bethel Church Road.	Bethel Township	No Progress / Unknown	 No additional comments noted by municipality or County.

Description	Jurisdiction	Status	Review Comments
1.C.8 – Increase visibility at the intersection of State Route 643 and Spring Road.	Bethel Township	No Progress / Unknown	 No additional comments noted by municipality or County.
1.C.9 – Increase visibility at the intersection of Stoney Break Road and Black Oak Road.	Bethel Township	No Progress / Unknown	 No additional comments noted by municipality or County.
1.C.10 – Increase visibility at the intersection of Buck Valley Road and Mays Chapel Road.	Bethel Township	No Progress / Unknown	 No additional comments noted by municipality or County.
 2.A.1 – Obtain information on existing and proposed new structures in the areas with the highest relative vulnerability to determine the best property protection methods. The following information should be obtained: Lowest-floor elevation Number of stories Presence of a basement Market and/or replacement value 	County and All Municipalities	In Progress	 Thompson Township has marked this action as "Continuous." All other municipalities have indicated this action as "No Progress/Unknown."
2.A.2 – Obtain information for all existing and proposed new structures in the 1% chance floodplain to determine the best property protection methods to promote with individual property owners.	County and All Municipalities	In Progress	 Thompson Township has marked this action as "Continuous." All other municipalities have indicated this action as "No Progress/Unknown."
2.A.3 – Examine the effects of requiring anchor straps and improved roofing shingles on new and existing manufactured homes and residences of the County.	County and All Municipalities	In Progress	 Thompson Township has marked this action as "Continuous." All other municipalities have indicated this action as "No Progress/Unknown."
2.B.1 – Establish a Firewise Program in the County, especially around the Meadow Grounds Lake, Cowans Gap State Park, and Breezewood Park.	County and All Municipalities	In Progress	 Ayr Township and Thompson Township have marked this action as "Continuous." All other municipalities have indicated this action as "No Progress/Unknown."
3.A.1 – Identify and apply for funding to enhance the County's radio system.	County and All Municipalities	In Progress	 Thompson Township has marked this action as "Continuous." All other municipalities have indicated this action as "No Progress/Unknown."
3.A.2 – Identify and apply for funding to upgrade the County's emergency responders' radio equipment.	County and All Municipalities	In Progress	 Identified process for funding, and will start in the near future.



Description	Jurisdiction	Status	Review Comments
3.A.3 – Identify and implement backup communications systems for emergency response organizations.	County and All Municipalities	In Progress	 Thompson Township has marked this action as "Continuous." All other municipalities have indicated this action as "No Progress/Unknown."
3.B.1 – Include hazard mitigation periodically as a topic in the Quarterly Emergency Management Coordinator Training session(s).	County and All Municipalities	Continuous	 The County and Thompson Township have marked this action as "Continuous." All other municipalities have indicated this action as "No Progress/Unknown."
3.C.1 – Install dry hydrant locations along PA-655 to assist the Needmore Fire Company.	Belfast Township, Thompson Township	No Progress / Unknown	 No additional comments noted by municipalities or the County.
4.A.1 – Protect natural wetlands that may absorb floodwaters.	County and All Municipalities	No Progress / Unknown	 No additional comments noted by municipalities or the County.
4.A.2 – Implement programs deemed necessary by the Conservation District.	County and All Municipalities	In Progress	 Thompson Township has marked this action as "Continuous." All other municipalities have indicated this action as "No Progress/Unknown."
4.B.1 – Coordinate with the conservation and extension offices to provide education and training to emergency responders, managers, and municipal officials.	County and All Municipalities	In Progress	 The County and Thompson Township have marked this action as "Continuous." All other municipalities have indicated this action as "No Progress/Unknown."
5.A.1 – Recruit SkyWarn Spotters in the County.	County and All Municipalities	Completed	 Fulton County has marked this action as 'Completed" and noted that a class was given during the StormReady process. Thompson Township has marked this action as "Continuous." All other municipalities have indicated this action as "No Progress/Unknown."
5.A.2 – Encourage major employers and other facilities to participate in the subordinate StormReady programs.	County and All Municipalities	In Progress	 Thompson Township has marked this action as "Continuous." All other municipalities have indicated this action as "No Progress/Unknown."

Description	Jurisdiction	Status	Review Comments
5.B.1 – Seek relevant input from all departments during the pre-impact, impact, and post-impact phases of an emergency.	County and All Municipalities	In Progress	 Thompson Township and Todd Township have marked this action as "Continuous." Todd Township indicated this action was maintained by the Fulton County Emergency Management Agency. All other municipalities have indicated this action as "No Progress/Unknown."
5.C.1 – Identify and fill gaps in information needed to conduct vulnerability analysis in hazard areas.	County and All Municipalities	In Progress	 Fulton County and Thompson Township have marked this action as "Continuous." All other municipalities have indicated this action as "No Progress/Unknown."
5.C.2 – Evaluate GIS and other software packages to find the ideal system for the County's use.	County and All Municipalities	Continuous	 Fulton County and Thompson Township have marked this action as "Continuous." The County also noted "Planning/GIS" under additional comments. All other municipalities have indicated this action as "No Progress/Unknown."



Mitigation Action Worksheet

Municipality(ies):	Action
Action Number:	
Action Number.	
Location (address, lat/long)	
Mitigation Technique Category	
Hazard(s) Addressed	
Priority (High, Medium, Low)	
Estimated Cost	
Potential Funding Streams	
Timeline	
Lead Agency/Department	
Support Agency(ies)/ Department(s)	
	Project Point of Contact
Name	
Title	
Agency/Department	
Phone	
E-mail	

Mitigation Technique Category

- <u>Local Plans and Regulations (LPR)</u> These actions include government authorities, policies or codes that influence the way land and buildings are being developed and built.
- <u>Structure and Infrastructure Project (SIP)</u> These actions involve (1) modifying existing structures and infrastructure to protect them from a hazard, or (2) removing them from a hazard area. This could apply to public or private structures as well as critical facilities and infrastructure. This type of action also includes projects to construct manmade structures to reduce the impact of hazards.
- <u>Natural Systems Protection (NSP)</u> These are actions that minimize damage and losses, and also preserve or restore the functions of natural systems.
- <u>Education and Awareness Programs (EAP)</u> These are actions to inform and educate citizens, elected officials, and property owners about hazards and potential ways to mitigate them. These actions may also include participation in national programs, such as StormReady and Firewise Communities.

Costs:

If an estimated cost is known, please provide or use the following ranges: $Low = \langle \$10,000$ Medium = \$10,000 to \$100,000 $High = \rangle \$100,000$

If costs have not been estimated, please use the following categories:

Low	Possible to fund under e existing on-going progra	xisting budget. Project is part of, or can be part of, an
Medium	Could budget for under reapportionment of the l	existing work plan, but would require a pudget or a budget amendment, or the cost of the spread over multiple years.
High	Would require an increa	se in revenue via an alternative source (i.e., bonds, implement. Existing funding levels are not adequate to
neline:	Short = 1 to 5 years	Long-Term= 5 years or greater

Timeline:	Short = 1 to 5 years	<i>Long-Term</i> = 5 years or greater
	OG = On-going program	DOF = Depending on funding



Tuesday, February 17, 2015 [6:30 p.m. - 8:00 p.m.

-	AGENCY/ORGANIZATION	E-MAIL ADDRESS	TEL.
	FC Planning	intrevil leco. Auton parus	616E-58h
<u> </u>	TURER CIMPA		
Misson	Zabbro 6. ENA	Could son a bad an contrar of 814-623-9117	08 814-623-9117
	AXA tup		485-4211
hun win	Ayr TUD.	draen net	485-4907
	Union Two		294-6251
9	8	Union-township Stontier, com 294-651	er, lan 294-6
basher	F.C. Comm.		
white	Tethe Fech	thry suppuse tetratecher	025 5-545-CIL



Page 1 of 3





Tuesday, February 17, 2015 | 6:30 p.m. - 8:00 p.m.

TEL.	717 816-5442								
E-MAIL ADDRESS	1 priscel shotman. rom								
AGENCY/ORGANIZATION	FULCA Chamber								
NAME	ralindol Indi								







Tuesday, February 17, 2015 | 6:30 p.m. – 8:00 p.m.

1 1 1 1 1 1 1 1 1 1 1 1 1 1 1 1 1 1 1 1		E-MAIL AUURESS	IEL.
EHL RECKNER	THUMPSON TWP	EBRIDG ANL.COM	717-394-3923
Joane Reckner	Thongson Two	Loloh a gol. com	717-294-3922
in Kenstetten	Rema c/A	Jamkenster@ PA,601 717-651-7064	17-651-7064
)oneld Schwart	But a Co. Planning Commission	d'schurse superior	froh- Er 3- 115
DELMAS F RARD		DF BARD @ VAHOD . COM 217-294-3443	717-294-3403
Martin Hann		marty hann Ocmbarganilican 717 9870126	9210685 LIL
Swere Leane	Salp		917 485 374 8
Denna Level	Aya Townshup	dawelsh OJ LS Com Welsh 5970 vahoo Com	20290 95 LIL
reb Bileburgh	AR.	deputerbau @ Dr. and	117-485- 53-1)
max joine Hupson	eutreen	webstersmille aplican	
2			





Date	March 31, 2015 Time 6:30 – 7:30 p.m.
Location	Fulton County Emergency Management Agency (EMA) / 9-1-1, McConnellsburg, PA
	Mary K. Seville, Fulton County Planning Commission
	Ruth Strait, Fulton County EMA/ 9-1-1
	Paul Johnston, Chamber of Commerce
	Irvin Dasher, Fulton County Commissioner
	Marjorie Hudson, Ayr Township Resident
	Carolyn Wills, Union Township
	Randy Wills, Union Township
	Bob Shipley, Union Township
	LuAnne Keebaugh, Licking Creek Township
Attendees	Marlin Harr, Ayr Township
Allenuees	Donna Welsh, Ayr Township
	Dayton Tweedy, Ayr Township
	Murray Romig, Taylor Township
	Kriste Shoop, Fulton County Medical Center
	Kim Slee, Fulton County Medical Center
	C. Duane Souders, Wells Township
	Kevin Bricker, Wells Township
	Marcie Mellott, Todd Township
	Eric Reckner, Thompson Township
	Alysse Stehli, Tetra Tech, Inc. (Tetra Tech)

Purpose

The purpose of the Mitigation Strategy Review Meeting was to provide an update regarding the status of the Fulton County Hazard Mitigation Plan (HMP), with a specific focus on the mitigation goals, objectives, and initiatives. The meeting provided an opportunity for County residents to contribute recommendations about the identified mitigation goals, objectives, and initiatives for Fulton County.

Discussion Points

This section summarizes each discussion point addressed during the Mitigation Strategy Review Meeting.

Welcome and Introductions

Ms. Stehli welcomed attendees to the meeting and the planning process, and gave a brief overview of the evening's agenda.



Mitigation Goals

Ms. Stehli reviewed the hazard mitigation planning process and summarized information from previous public meetings. She explained the mitigation strategy as an organizational framework consisting of goals, objectives, and actions/initiatives that are used to help the County determine ways to implement projects to reduce the County's vulnerability to hazard events.

The first portion of the meeting focused on understanding mitigation goals. Ms. Stehli explained the core concept of goals and how they are identified. She also provided specific information for the Fulton County mitigation goals, including the number of selected goals, their general focus, and the ways they related to the previous version of the County HMP.

Mitigation Objectives

Secondly, Ms. Stehli led a discussion regarding the mitigation objectives. This discussion not only included the ways the objectives relate to the goals, it also addressed sources the Steering Committee used to determine the objectives for the 2015 update. In addition to referencing the previous version of the plan, the Steering Committee considered the results of the HMP risk assessment and capability assessment. The Steering Committee also requested municipal and committee input and feedback on the objectives to determine which objectives should be revised to reflect changes in priorities and needs. The Steering Committee ultimately identified 11 objectives for the County. At this point, Ms. Stehli directed meeting attendees to review the appropriate meeting handout for the full list of mitigation goals and objectives and solicited related questions or suggestions from the attendees.

Mitigation Actions and Initiatives

The meeting addressed the third topic related to the mitigation strategy: mitigation actions and initiatives identified by the County for inclusion in the 2015 HMP update. Ms. Stehli explained the purpose of the initiatives and how they relate to the mitigation goals and objectives. She also described the format used for detailing the initiatives—i.e., the mitigation action plan, and the factors associated with the action plan layout. These factors include the following:

- Hazard(s) that the action will mitigate
- Mitigation action type
- Department/agency responsible for implementation
- Estimated cost for action and potential funding sources
- Implementation schedule
- Implementation priority

Attendees reviewed the handout containing the list of suggested actions. Ms. Stehli led the attendees through each column in the action plan to help them understand the abbreviations, meanings, and the prioritization tool (PA-STEEL). This portion of the meeting led to a discussion regarding suggested changes for specific actions. These suggested changes include the following:

- Add a new action for the County and municipalities to evaluate existing road capacity with concern to increased truck traffic and to determine follow-up actions, as applicable.
- Review the benefit level for FC-5 and FC-34 to determine whether the respective levels are currently appropriate.
- Increase the estimated cost from medium to high for FC-30 and FC-31.



Additionally, a representative from the Friends of Meadow Grounds Lake asked a question about incorporating dam repair update information into the annual review of the County HMP. This representative will also send additional information about the dam repair project (e.g., estimated date for refilling the dam and sources of additional information) to include in the Dam Failure profile of the County HMP.

Next Steps

Ms. Stehli reviewed the following next steps with attendees:

- Tetra Tech plans to complete the Fulton County HMP draft by mid-April so that the Steering Committee can review the draft for suggestions and changes on April 29, 2015.
- The 30-day public draft review period will begin following the Steering Committee draft review.
- A Public Draft Review Meeting will then be held on June 4, 2015.
- Tetra Tech will submit the initial draft to the Pennsylvania Emergency Management Agency (PEMA) for review by mid-June 2015 and to the Federal Emergency Management Agency (FEMA) by mid-July 2015, barring any unexpected schedule changes. The Fulton County HMP will ideally receive its "Approval Pending Adoption (APA)" status by late summer.

After the discussion-and-questions portion of the meeting, Ms. Seville and Ms. Stehli thanked attendees for their time and participation.




Agenda

- Welcome
- Mitigation Goals
- Mitigation Objectives
- Mitigation Actions and Initiatives
- Next Steps
- Questions










Mitigation Actions and Initiatives

- Defining Mitigation Actions
- Fulton County Mitigation Action Plan
 - Incorporates strategies at both County and municipal levels
 - Action plan layout considers the following factors:
 Hazard(s) that the action will mitigate
 - Mitigation action type
 - Department/agency responsible for implementation
 - Estimated cost for action and potential funding sources
 - Implementation schedule
 - Implementation priority



Next Steps

- Complete the Draft by the middle of April 2015
- Steering Committee Draft Review Meeting
- Public Review Period (30 Days)
- Public Draft Review Meeting
- Submission to PEMA and FEMA



Thank you for your time!









FULTON COUNTY HAZARD MITIGATION PLAN UPDATE Risk Assessment Review Meeting Agenda

Tuesday, March 31, 2015 | 6:30 p.m. – 8:00 p.m.

1.	Welcome
2.	Mitigation Goals
3.	Mitigation Objectives
4.	Mitigation Actions and Initiatives
5.	Next Steps
6.	Questions



Mitigation Goals and Objectives

- 1. **Goal 1:** Prevent hazards from impacting the community.
 - a. **Objective 1.A:** Work with the municipalities to create and/or update land use regulations (e.g., zoning, subdivision, and land development).
 - b. **Objective 1.C:** Address areas of roadways that are vulnerable to hazard impacts.
- 2. Goal 2: Protect the people, property, and environment in hazard areas.
 - a. **Objective 2.A:** Examine property protection measures and their applicability to the community.
 - b. **Objective 2.B:** Identify hazard areas in which property protection measures would be most effective.
- 3. Goal 3: Maintain and enhance emergency services capabilities in the community.
 - a. **Objective 3.A:** Ensure adequate communications capabilities among emergency response organizations.
 - b. **Objective 3.B:** Continue to train municipal Emergency Management Coordinators, relevant personnel, and interested members of the community on hazard protection, preparedness, and response.
 - c. **Objective 3.C:** Ensure adequate water supply to fight urban and wildland fires.
- 4. **Goal 4:** Protect natural resources within the hazard areas.
 - a. **Objective 4.A:** Continue working with the Conservation District to ensure that the County's natural resources are protected.
 - b. **Objective 4.B:** Maintain environmental education programs that the conservation and extension offices conduct, and perhaps create new ones.
- 5. **Goal 5:** Ensure that stakeholder groups have necessary information to mitigate against hazard impacts.
 - a. **Objective 5.A:** Continue StormReady program participation.
 - b. **Objective 5.B:** Update and maintain the County website with current information from all departments.



Mitigation Initiatives

Initiative	Mitigation Initiative	Applies to New and/or Existing Structures*	Hazard(s) Mitigated	Goals and Objectives	Lead and Support Agencies	Estimated Benefits	Estimated Cost	Sources of Funding	Timeline	Priority	Mitigation Category
FC-1	Develop and conduct refresher courses and trainings for citizens involved with former County CERT and Citizen Corps. Sample supplemental activities could include website, e-blast, and flyers to advertise opportunities.	N/A	All	3.B, 4.B	County EMA/ 9-1-1, Municipalities	Medium	Low	FEMA, State, County	OG	М	EAP
FC-2	Begin the process to review and revise existing subdivision and land development regulations to minimize flood risk, subsidence/sinkhole risk, and other hazard risks as appropriate. This effort may be multi- municipal/regional, as interest and priorities allow. County can consider public outreach activities (newsletters, e-blasts, and public presentations) to demonstrate inclusiveness, transparency, and multi-municipal/regional collaboration.	New	Flood, Subsidence/Sinkhole, Dam Failure, Environmental Hazards, Earthquake, Landslide, Transportation Accident	1.A, 2.B	County Planning, County EMA/ 9-1-1	Medium	Medium	FEMA HMGP, State, County, Municipal	Short Term	н	LPR



Initiative	Mitigation Initiative	Applies to New and/or Existing Structures*	Hazard(s) Mitigated	Goals and Objectives Mot	Lead and Support Agencies	Estimated Benefits	Estimated Cost	Sources of Funding	Timeline	Priority	Mitigation Category
FC-3	Develop and implement an enhanced all-hazards, public outreach/education/mitigation information program on natural hazard risks and a non-technical explanation of what residents can do in the way of mitigation and preparedness, including flood insurance. This effort would be a multi- media campaign that may range from bill inserts, to flyers, posters, public service announcements, social media, tri-fold brochures, and event booths. Outreach will target vulnerable populations and will be modular in size, scale, and reach.	N/A	All	3.B, 4.B	County Planning, County EMA/ 9-1-1, Municipalities	Medium	Low	FEMA, State, County	OG	М	EAP
FC-4	Encourage cross training of existing personnel or use County personnel resources, as timing and funding permit, to enhance local administrative and technical ability. Areas for further professional development may include planning expertise, floodplain administration, hazard/risk management, grant writing and funding, and cost/benefit analysis.	N/A	All	3.B, 4.B	County Planning, County EMA/ 9-1-1, Municipalities	Medium	Low	FEMA, State, County	OG	М	EAP



Initiative	Mitigation Initiative	Applies to New and/or Existing Structures*	Hazard(s) Mitigated	Goals and Objectives	Lead and Support Agencies	Estimated Benefits	Estimated Cost	Sources of Funding	Timeline	Priority	Mitigation Category
FC-5	Evaluate the need for a voluntary animal waste/manure/fertilizer self-reporting program for farmers, CAFO facilities, and other relevant organizations so that the County can more accurately estimate the amount of hazardous biological waste transported through the County and so that additional mitigation/safety measures may be implemented, if necessary. This initiative can be completed through the development of educational materials and speakers from the National Fish and Wildlife Foundation, EPA, and Chesapeake Bay Foundation, with a targeted focus to Farm Bureau, Grange, and Conservation Districts.	N/A	Environmental Hazards	2.A, 2.B, 4.A, 5.B	County Planning, County EMA/ 9-1-1, Fulton County Conservation District	Low	Medium	FEMA, EPA, State, County	Short Term	М	LPR, NSP
FC-6	Create and maintain a web-based inventory of the County's special needs population to strengthen emergency response and evacuation operations. As part of this effort, the County will disseminate outreach/education materials to explain the benefits of the program, as well as its voluntary and confidential nature. Outreach will be targeted at senior centers, intermediate units, healthcare providers, and faith-based organizations interfacing with these populations.	N/A	All	3.A, 5.B	County Planning, County EMA/ 9-1-1, County Human Services Administration, County Aging Services	Medium	Medium	FEMA, DHHS, State, County	OG	L	LPR, EAP



Initiative	Mitigation Initiative	Applies to New and/or Existing Structures*	Hazard(s) Mitigated	Goals and Objectives Mot	Lead and Support Agencies	Estimated Benefits	Estimated Cost	Sources of Funding	Timeline	Priority	Mitigation Category
FC-7	Ensure all applicable private industrial, commercial, and public utility service providers have a current Environmental Emergency Response Plan per the Federal Clean Water Act the Pennsylvania Clean Streams Law (35 P.S. §§691.1-691.1001), the Pennsylvania Solid Waste Management Act, the Pennsylvania Storage Tank Act, the Oil Pollution Act and regulations promulgated thereunder.	N/A	Environmental Hazards, Flood	2.A	County Planning, County EMA/ 9-1-1	High	Low	FEMA, EPA, State, County, Municipal	Short Term	Н	LPR
FC-8	Strengthen the County's domestic animal health surveillance by familiarizing the Fulton County agricultural community with the list of reportable diseases and conditions related to animal health per the Office of International Epizootics (OIE) and the Pennsylvania Domestic Animal Act (Act 100 of 1996). Outreach would be targeted at organizations such as the PSU Cooperation Extension service, Grange Halls, CAFOs, feed and farm supply vendors, the Farm Bureau, Rural Electric Cooperatives and other farm cooperatives, and veterinary practices.	N/A	Environmental Hazards	3.B, 5.B	County Planning, County EMA/ 9-1-1, Fulton County Conservation District	High	Low	County, Municipal	OG	Н	EAP



Initiative	Mitigation Initiative	Applies to New and/or Existing Structures*	Hazard(s) Mitigated	Goals and Objectives Mot	Lead and Support Agencies	Estimated Benefits	Estimated Cost	Sources of Funding	Timeline	Priority	Mitigation Category
FC-9	Work with the County's agricultural community to develop and implement the CART to strengthen the County's comprehensive emergency management program. Outreach would be targeted at organizations such as the PSU Cooperation Extension service, Grange Halls, CAFOs, feed and farm supply vendors, the Farm Bureau, Rural Electric Cooperatives and other farm cooperatives, and veterinary practices.	N/A	All	3.A	County Planning, County EMA/ 9-1-1, Fulton County Conservation District	Medium	Medium	State, County	Short Term	L	LPR
FC-10	Collaborate with PA DEP Bureau of Radiation Protection to ensure the State's Radon Awareness Campaign and public service announcements are disseminated throughout Fulton County. This could include collateral and website development/links, County public service announcements, and social media development.	N/A	Radon Exposure	3.B	County Planning, County EMA/ 9-1-1, PA DEP, Municipalities	Low	Low	FEMA, PA DEP, County	OG	Н	EAP
FC-11	Obtain an engineering study to redesign the intersection at Taylor Road and Waterfall Road in Dublin Township. Currently, emergency vehicles have difficulty making the turn at this intersection.	Existing	Transportation Accident	1.C, 2.A, 2.B	Dublin Township, County Planning	Medium	Medium	FEMA HMGP and PDM, State, County, Township	Short Term	L	SIP
FC-12	Research corrective action needed to improve the condition of Tannery Road Bridge in Dublin Township, and implement, if feasible.	Existing	Transportation Accident, Flood	1.C, 2.A, 2.B	Dublin Township, County EMA/ 9-1-1	Medium	Medium	FEMA HMGP and PDM, State, County, Township	Short Term	М	SIP
FC-13	Research corrective action to prevent flooding of Park Road in Dublin Township, and implement, if feasible.	Existing	Transportation Accident, Flood	1.C, 2.A, 2.B	Dublin Township, County EMA/ 9-1-1	Medium	Medium	FEMA HMGP and PDM, State, County, Township	Short Term	М	SIP

Initiative	Mitigation Initiative	Applies to New and/or Existing Structures*	Hazard(s) Mitigated	Goals and Objectives	Lead and Support Agencies	Estimated Benefits	Estimated Cost	Sources of Funding	Timeline	Priority	Mitigation Category
FC-14	In Belfast Township, cut the bank back at 278 Black Bear Road to improve sight distance.	Existing	Transportation Accident	1.C, 2.A, 2.B	Belfast Township, County Planning	Medium	Medium	FEMA HMGP and PDM, State, County, Township	Short Term	L	SIP
FC-15	In Union Township, continue to pursue political channels and collaboration with state agencies (e.g., PennDOT) to study and maintain the slide area on T-366 (Old 126).	Existing	Landslide, Subsidence/Sinkholes, Transportation Accidents	1.C, 2.A, 2.B	Union Township, County Planning, County EMA/ 9-1-1	Medium	Low	County, Township	OG	Н	SIP, LPR
FC-16	In Ayr Township, identify and implement response to manage stormwater runoff along Route 16, from True Value to Citgo Station.	Existing	Flood, Transportation Accident	1.C, 2.A, 2.B	Ayr Township, County Planning, County EMA/ 9-1-1	Medium	Medium	FEMA HMGP and PDM, State, County, Township	Short Term	М	SIP
FC-17	Conduct workshops and training for municipal officials on the benefits of land use regulations to protect new and existing structures and infrastructure.	New and Existing	All	3.B	County Planning, Municipalities	Medium	Low	FEMA, State, County	OG	М	EAP
FC-18	Conduct, sponsor, or facilitate grant writing trainings for municipal officials and other relevant personnel.	N/A	All	3.B	County Planning, Municipalities	Medium	Low	State, County	OG	М	EAP
FC-19	Replace three tiles on Johnstons Drive, in Todd Township, with one squash tile.	Existing	Transportation Accident	1.C, 2.A, 2.B	Todd Township, County Planning	Medium	Medium	FEMA HMGP and PDM, State, County, Township	Short Term	М	SIP
FC-20	Construct a bridge on Creek Road (T-388) in Licking Creek Township over the creek fording.	New	Flood, Transportation Accident	1.C, 2.A, 2.B	Licking Creek Township, County Planning	Medium	High	FEMA HMGP and PDM, State, County, Township	Short Term	М	SIP
FC-21	Increase visibility at the intersection of Great Cove Road (US-522) and Alpine Road in Bethel Township.	Existing	Transportation Accident	1.C, 2.A, 2.B	Bethel Township, County Planning	Medium	Medium	FEMA HMGP and PDM, State, County, Township	Short Term	L	SIP



Initiative	Mitigation Initiative	Applies to New and/or Existing Structures*	Hazard(s) Mitigated	Goals and Objectives Mot	Lead and Support Agencies	Estimated Benefits	Estimated Cost	Sources of Funding	Timeline	Priority	Mitigation Category
FC-22	Increase visibility at the intersection of Great Cove Road (US-522) and Bethel Church Road in Bethel Township.	Existing	Transportation Accident	1.C, 2.A, 2.B	Bethel Township, County Planning	Medium	Medium	FEMA HMGP and PDM, State, County, Township	Short Term	L	SIP
FC-23	Increase visibility at the intersection of State Route 643 and Spring Road in Bethel Township.	Existing	Transportation Accident	1.C, 2.A, 2.B	Bethel Township, County Planning	Medium	Medium	FEMA HMGP and PDM, State, County, Township	Short Term	L	SIP
FC-24	Increase visibility at the intersection of Stoney Break Road and Black Oak Road in Bethel Township.	Existing	Transportation Accident	1.C, 2.A, 2.B	Bethel Township, County Planning	Medium	Medium	FEMA HMGP and PDM, State, County, Township	Short Term	L	SIP
FC-25	Increase visibility at the intersection of Buck Valley Road and Mays Chapel Road in Bethel Township.	Existing	Transportation Accident	1.C, 2.A, 2.B	Bethel Township, County Planning	Medium	Medium	FEMA HMGP and PDM, State, County, Township	Short Term	L	SIP
FC-26	Obtain information on existing and proposed new structures in the areas with the highest relative vulnerability to determine the best property protection methods. The following information should be obtained: • Lowest-floor elevation • Number of stories • Presence of a basement • Market and/or replacement value	New and Existing	All	2.A, 2.B	County Planning, County EMA/ 9-1-1	Medium	Medium	FEMA HMGP PDM, and FMA, State, County, Municipal	OG	L	EAP, SIP
FC-27	Obtain information for all existing and proposed new structures in the 1% chance floodplain to determine the best property protection methods to promote with individual property owners.	New and Existing	Flood	2.A, 2.B	County Planning, County EMA/ 9-1-1	Medium	Medium	FEMA HMGP PDM, and FMA, State, County, Municipal	OG	L	EAP, SIP
FC-28	Examine the effects of requiring anchor straps and improved roofing shingles on new and existing manufactured homes and residences of the County.	New and Existing	All	2.A	County Planning, County EMA/ 9-1-1	Medium	Medium	FEMA HMGP and PDM, State, County	Short Term	L	SIP

Initiative	Mitigation Initiative	Applies to New and/or Existing Structures*	Hazard(s) Mitigated	Goals and Objectives	Lead and Support Agencies	Estimated Benefits	Estimated Cost	Sources of Funding	Timeline	Priority	Mitigation Category
FC-29	Establish a Firewise Program in the County, especially around the Meadow Grounds Lake, Cowans Gap State Park, and Breezewood Park. Part of this initiative could include visual development of impacted areas; public service announcements; and educational outreach to farmers, hunters, campers, hikers, school children, and homeowners in the Wildland- Urban Interface.	N/A	Wildfire	3.B, 3.C, 4.B	County Planning, County EMA/ 9-1-1, Individual response organizations (Fire Departments)	Medium	Low	FEMA HMGP and PDM, State, County, Municipal	Short Term	L	ЕАР
FC-30	Identify and apply for funding to enhance the County's radio system.	N/A	All	3.A	County Planning, County EMA/ 9-1-1	Medium	Medium	FEMA HMGP and PDM, State, County, Municipal	Short Term	М	SIP
FC-31	Identify and apply for funding to upgrade emergency responders' radio equipment.	N/A	All	3.A	Individual response organizations (fire departments)	Medium	Medium	FEMA, State, County, Municipal	Short Term	L	SIP
FC-32	Install dry hydrant locations along PA-655 to assist the Needmore Fire Company.	New	Wildfire	2.A, 2.B	County Planning, Needmore Fire Company, Belfast Township	Medium	Medium	FEMA HMGP and PDM, State, County, Township	Short Term	L	SIP
FC-33	Protect natural wetlands that may absorb floodwaters. The benefits of this action would be described in other collateral developed for related initiatives.	Existing	Flood	4.A, 4.B	Fulton County Conservation District, County Planning, County EMA/9-1-1	High	Medium	FEMA HMGP and PDM, State, County, Municipal	OG	L	NSP
FC-34	Implement programs deemed necessary by the Conservation District.	N/A	All	4.A, 4.B	Fulton County Conservation District, County Planning, County EMA/9-1-1	High	Medium	FEMA HMGP and PDM (Dependent on Program), State, County, Municipal	OG	L	NSP



Initiative	Mitigation Initiative	Applies to New and/or Existing Structures*	Hazard(s) Mitigated	Goals and Objectives	Lead and Support Agencies	Estimated Benefits	Estimated Cost	Sources of Funding	Timeline	Priority	Mitigation Category
FC-35	Coordinate with the conservation and extension offices to provide education and training to emergency responders, managers, and municipal officials. Topic focuses could include modules from the Emergency Operations Plan, Crisis Communications, volunteer management, and recovery/resilience strategies.	N/A	All	3.B, 4.A, 4.B	Fulton County Conservation District, County Planning, County EMA/9-1-1	Medium	Low	FEMA, State, County, Municipal	OG	L	EAP, NSP
FC-36	Encourage major employers and other facilities to participate in the secondary StormReady programs. Such encouragement could occur through digital and print collateral, personal outreach, and speaking events at local service organizations (e.g., Rotary or Chamber events).	N/A	Flood, Hailstorm, Tornado and Windstorm, Winter Storm	5.A	County Planning, County EMA/ 9-1-1, Municipalities	Medium	Low	FEMA, State, County, Municipal	OG	L	EAP, LPR
FC-37	Seek relevant input from all departments during the pre- impact, impact, and post-impact phases of an emergency.	N/A	All	3.A, 5.B	County Planning, County EMA/ 9-1-1, Municipalities	High	Low	County, Municipal	OG	L	EAP, LPR
FC-38	Identify and fill gaps in information needed to conduct vulnerability analysis in hazard areas.	N/A	All	2.B, 5.B	County Planning, County EMA/ 9-1-1, Municipalities	High	Low	County, Municipal	OG	L	EAP, LPR

Notes: *Does this mitigation initiative reduce the effects of hazards on new and/or existing buildings and/or infrastructure? Not applicable (N/A) is inserted if this does not apply.

CAFO = Concentrated Animal Feeding Operation

CART = County Animal Response Team

CERT = Community Emergency Response Team

DHHS = Department of Health and Human Services

FEMA = Federal Emergency Management Agency

PA DEP = Pennsylvania Department of Environmental Protection

PennDOT = Pennsylvania Department of Transportation

PSU = Pennsylvania State University

Costs:

Where actual project costs cannot reasonably be established at this time: $Low = \langle \$10,000$ Medium = \$10,000 to \$100,000High = \rangle \$100,000



Fulton County Hazard Mitigation Plan March 2015

Potential FEMA HMA Funding Sources:

PDM = Pre-Disaster Mitigation Grant Program FMA = Flood Mitigation Assistance Grant Program RFC = Repetitive Flood Claims Grant Program SRL = Severe Repetitive Loss Grant Program HMGP = Hazard Mitigation Grant Program

Timeline:

Short Term = 1 to 5 years. Long Term = 5 years or greater. OG = Ongoing program.DOF = Depending on funding.

Priority:

H = HighM = Moderate L = Low

Mitigation Category:

Local Plans and Regulations (LPR) = These actions include government authorities, policies or codes that influence the way land and buildings are being developed and built. Structure and Infrastructure Project (SIP) = These actions involve modifying existing structures and infrastructure to protect them from a hazard or remove them from a hazard area. This could apply to public or private structures as well as critical facilities and infrastructure. This type of action also involves projects to construct manmade structures to reduce the impact of hazards.

Natural Systems Protection (NSP) = These are actions that minimize damage and losses, and also preserve or restore the functions of natural systems.

Education and Awareness Programs (EAP) = These are actions to inform and educate citizens, elected officials, and property owners about hazards and potential ways to mitigate them. These actions may also include participation in national programs, such as StormReady and Firewise Communities.





FULTON COUNTY HAZARD MITIGATION PLAN UPDATE Mitigation Strategy Review Meeting



Tuesday, March 31, 2015 | 6:30 p.m. – 8:00 p.m.

 			.)					0			27	
Hlysse Stehl;	Jonna West	Jayton Tweedy	they start	Mary K. Seville	an slee	Shiste Shoop	Kevin Bricker	Duane Souder	man and a share	Munay Amig	En Cubar	NAME
Tetra Tech	AyrTup LEPC	Arr TUP	Tul. Co. EMA	Fulton C. Planning	FCM	FCMR	Well This	Welly Tup	Todd Twp	Taylor Twp.	THOMPSON TWP	AGENCY/ORGANIZATION
alysse. Stehli@tekratech.com 717-545-3582	Starwelsh S777 ayaharca 717-860-8833		Vistrait Deal Futton A. US			Kshino @ feme pa, ora		ed sou dours a Frontier. com 814-617-0492	todetownship@comcast.pt 717-987-3812		ESPIRA PUL. COM	E-MAIL ADDRESS
n 717-545-3580	117-460-833	717-816-2404	717-85-2201	6165-566-61U	217-485-6846	117-485-204h	814-685-3925	814-617-0492	pt 717-987-3812	814-685-3857	2292-294-3922	TEL.

Page 1 of 2





FULTON COUNTY HAZARD MITIGATION PLAN UPDATE Mitigation Strategy Review Meeting



Tuesday, March 31, 2015 | 6:30 p.m. – 8:00 p.m.

	2			marjorie Hudson	Im Salle	Ballshiphy	Party Willes	Carolin Willing	Paulphilit	Aulone Leibarde	Marchin Hover	NAME
				Citizen, Ayr Tup	Futen a Commissions	11 11	11 11	Union Surp.	Chamber of connecce	Ricking Breek Auro	MXX top	AGENCY/ORGANIZATION
				Websfersmill@aol.com				union-township @ Kontier, Com	in Rappilton county. pe.	li Lingereckolofratientet net 830-3115		E-MAIL ADDRESS
				2			117-294-6251	r. Com	325-0238	830-3/15	11265536	TEL.

Page ____ of ____





Date	April 29, 2015	Time	6:30 – 7:00 p.m.					
Location	Fulton County Emergency Management Agen	cy (EMA)	/ 9-1-1, McConnellsburg, PA					
	Mary K. Seville, Fulton County Planning Comn	nission						
	LuAnne Keebaugh, Licking Creek Township							
	Denise Grissinger, Ayr Township							
	Murray Romig, Taylor Township							
	Kriste Shoop, Fulton County Medical Center							
	Marlin Harr, Ayr Township							
Attendees	Rick Buterbaugh, McConnellsburg Borough							
	Ray E. Powell, Bethel Township							
	Eric Reckner, Thompson Township							
	John Mixell, Forbes Road School District							
	Ed Mickey, Pennsylvania Department of Trans	portation	(PennDOT)					
	Jim Kerstetter, Pennsylvania Emergency Management Agency (PEMA) Central Area							
	Tony Subbio, Tetra Tech, Inc. (Tetra Tech)							

Purpose

The purpose of the Plan Draft Review Meeting was to offer an opportunity for Steering Committee members to provide input on the draft of the Fulton County Hazard Mitigation Plan (HMP).

Discussion Points

This section summarizes each discussion point addressed during the Plan Draft Review Meeting.

Review the Planning Process

Mr. Subbio reviewed the process that the County went through to update the HMP. The Steering Committee Kickoff Meeting was held on October 9, 2014. The Risk Assessment was conducted between September 2014 and March 2015. The Mitigation Strategy was updated between December 2014 and April 2015. The HMP document was updated between November 2015 and April 2015.

Stakeholders involved in the planning process included the County Commissioners, Planning Commission, EMA/ 9-1-1, Conservation District, and Chamber of Commerce and Tourism. Of the 13 municipalities in the County, 12 participated in the planning process. PEMA, PennDOT, and the Pennsylvania State Police (PSP) also participated. Other stakeholders engaged in the planning process included the Fulton County Medical Center, Hustontown Fire 57, the American Red Cross, JLG Industries, and the Bedford County Planning Department and Emergency Management Agency.

Review the Document

Mr. Subbio then identified the content of each section of the HMP.



Section 1 introduces the plan and provides background information regarding hazard mitigation.

Section 2: County Profile was updated with 2010 Census data and current geographic information system (GIS) data.

Section 3 describes the planning process and stakeholder involvement, discussing the same information that was reviewed in the first part of the meeting.

Section 4: Risk Assessment profiles and prioritizes the hazards faced by the County and its municipalities.

Section 5 identifies the County's and municipalities' existing capabilities to implement hazard mitigation.

Section 6: Mitigation Strategy—the most important section of the plan—provides the goals, objectives, and mitigation actions chosen by the participating jurisdictions.

Section 7: Plan Maintenance describes the process for updating the plan over the next 5 years. Mr. Subbio pointed out that while little was done between the approval date of the 2010 version of the HMP and the current time, the Federal Emergency Management Agency (FEMA) and PEMA will be looking for the ways the County regularly updates and maintains the plan.

Section 8 discusses the formal adoption process and provides template resolutions for the County and municipalities. Mr. Subbio explained that after PEMA and FEMA review the plan and declare that it meets the necessary HMP requirements, the plan will be granted "Approvable Pending Adoption" (APA) status. The County and at least one participating municipality will then adopt the plan by resolution, and will submit those resolutions to FEMA. FEMA will then grant formal approval to the HMP. The remaining municipalities will have 1 year from the date of the County's adoption of the HMP to adopt it by resolution themselves.

The following appendices are also included in the plan:

- Authorities and References
- The formal crosswalk of the plan to the requirements of the Disaster Mitigation Act of 2000 (DMA 2000)
- Meeting Documentation
- Municipal Participation the surveys completed by each municipality
- Public and Stakeholder Participation input from members of the general public and documentation regarding the methods by which information was provided by the County to the public
- Floodplain Maps for each municipality
- Adoption Resolutions this appendix will be empty until the jurisdictions adopt the plan
- Blank Mitigation Action Worksheet
- Completed Mitigation Action Worksheets

Next Steps

Mr. Subbio reviewed the following next steps with attendees:

- The public comment period will run from May 4 June 3, 2015.
- A public meeting to solicit feedback on the draft HMP will be held on June 4, 2015.
- Tetra Tech will put the finishing touches on the plan between June 4 and 9, 2015.



- Tetra Tech will submit the plan to PEMA for review on or about June 10, 2015. PEMA will probably take about 2 weeks to review the document.
- Tetra Tech will submit the plan to FEMA Region III for formal review in late June 2015. FEMA usually takes 2-3 months to complete the review. After that, Tetra Tech will address FEMA's comments and resubmit the plan until it receives APA status.

No attendees had any further questions or comments. Ms. Seville and Mr. Subbio thanked attendees for their time and participation.

The meeting adjourned at 7:00 p.m.





FULTON COUNTY HAZARD MITIGATION PLAN UPDATE Steering Committee Plan Draft Review Meeting Agenda

Wednesday, April 29, 2015 | 6:30 p.m. – 8:00 p.m.

1.	Welcome
2.	Review the Planning Process
3.	Review the Document
4.	Next Steps
5.	Questions

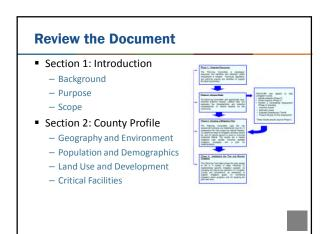




Agenda


- Welcome
- Review the Planning Process
- Review the Document
- Next Steps
- Questions
















Next Steps

- Public Review Period
 May 4 June 3, 2015
- Public Draft Review Meeting
 June 4, 2015
- Finishing Touches
 June 4 9, 2015
- Submission to PEMA

 June 10, 2015
- Submission to FEMA Region III
 Late June 2015

Questions?

Thank you for your time!







FULTON COUNTY HAZARD MITIGATION PLAN UPDATE Steering Committee Plan Draft Review Meeting

SIGN-IN

Wednesday, April 29, 2015 | 6:30 p.m. – 8:00 p.m.

AGENCY/ORGANIZATION	E-MAIL ADDRESS	TEL.
ERIC REGENER THIMPSON	EBR 1890 ADC. COM 217.294-3922	217.294-39.
Bethel Twp	Bethel Twp + Fronthernet, Net 717-2943712	717-2943712
Futton G. Narwy	mbseville co. futom. pa us	919-452-3917
Denise Grissinger Aur Two.	draepa.net	LOSA-5817-LIL
	A (112-495-5511
)		





FULTON COUNTY HAZARD MITIGATION PLAN UPDATE Steering Committee Plan Draft Review Meeting



Wednesday, April 29, 2015 | 6:30 p.m. – 8:00 p.m.

NAME	AGENCY/ORGANIZATION	E-MAIL ADDRESS	TEL.
Murray Romig	agazon and relyer		814-685-3857
JIM Kerstetter	J	JAMKERSFet Col	119-651-7064
Ed Micken	Penn Dot		
John Mixell 7	1	JMINELLE FRSD. INFU	717.360.2294
Lyton Keepant	Licking Preek Two	1, c.K. T. Creek DI Chron horner. 717-830-315	717-830-315
Maxlin Harge	ATA TEN)	1124-584-612
Kriste Shimp	Feme	Kshoq@fancpa.org	117-495-294
Teny Subio	Tethe Teil	tony. subbio e tetratech, con	212-545-3580
/			



Page 2 of 2



Date	June 4, 2015	Time	6:30 – 7:30 p.m.			
Location	Fulton County Emergency Management Agency	(EMA) / 9	-1-1, McConnellsburg, PA			
	Mary K. Seville, Fulton County Planning Commission					
	Ruth Strait, Fulton County EMA / 9-1-1					
Attendees	Marjorie Hudson, Ayr Township Resident					
Attenuees	Murray Romig, Taylor Township					
	John Keefer Jr., Belfast Township					
	Alysse Stehli, Tetra Tech, Inc. (Tetra Tech)					

Purpose

The purpose of the Plan Draft Review Meeting was to offer an opportunity for municipal representatives, County stakeholders, and members of the public to provide input on the draft of the Fulton County Hazard Mitigation Plan (HMP).

Discussion Points

This section summarizes each discussion point addressed during the Plan Draft Review Meeting.

Review the Planning Process

Ms. Stehli reviewed the process that the County went through to update the HMP. The Steering Committee Kickoff Meeting was held on October 9, 2014. The Risk Assessment was conducted between September 2014 and March 2015. The Mitigation Strategy was updated between December 2014 and April 2015. The HMP document was updated between November 2015 and April 2015. The public comment period ran from May 4 until June 3, 2015.

Stakeholders involved in the planning process included the County Commissioners, Planning Commission, EMA/9-1-1, Conservation District, and Chamber of Commerce and Tourism. Of the 13 municipalities in the County, 12 participated in the planning process. The Pennsylvania Emergency Management Agency (PEMA), Pennsylvania Department of Transportation (PennDOT), and the Pennsylvania State Police (PSP) also participated. Other stakeholders engaged in the planning process included the Fulton County Medical Center, Hustontown Fire 57, the American Red Cross, JLG Industries, and the Bedford County Planning Department and Emergency Management Agency.

Review the Document

Ms. Stehli then identified the content of each section of the HMP.

Section 1 introduces the plan and provides background information regarding hazard mitigation.

Section 2: County Profile was updated with 2010 Census data and current geographic information system (GIS) data.

Section 3 describes the planning process and stakeholder involvement, discussing the same information that was reviewed in the first part of the meeting.



Section 4: Risk Assessment profiles and prioritizes the hazards faced by the County and its municipalities.

Section 5 identifies the County and municipalities' existing capabilities to implement hazard mitigation.

Section 6: Mitigation Strategy—the most important section of the plan—provides the goals, objectives, and mitigation actions chosen by the participating jurisdictions. Ms. Stehli noted that both the County and individual jurisdictions identified projects for inclusion in this plan.

Section 7: Plan Maintenance describes the process for updating the plan over the next 5 years. Ms. Stehli emphasized that the plan is a living document and that it should continue to be updated and reviewed during its 5-year life cycle. Ms. Seville confirmed to meeting attendees that the County would review the plan on a regular basis.

Section 8 discusses the formal adoption process and provides template resolutions for the County and municipalities. Ms. Stehli explained that after PEMA and the Federal Emergency Management Agency (FEMA) review the plan and declare that it meets the necessary HMP requirements, the plan will be granted "Approvable Pending Adoption" (APA) status. The County and at least one participating municipality will then adopt the plan by resolution, and will submit those resolutions to FEMA. FEMA will then grant formal approval to the HMP. The remaining municipalities will have 1 year from the date of the County's adoption of the HMP to adopt it by resolution themselves.

The following appendices are also included in the plan:

- Authorities and References
- Formal crosswalk of the plan to the requirements of the Disaster Mitigation Act of 2000 (DMA 2000)
- Meeting Documentation
- Municipal Participation the surveys completed by each municipality
- Public and Stakeholder Participation input from members of the general public and documentation regarding the methods by which information was provided by the County to the public
- Floodplain Maps for each municipality
- Adoption Resolutions this appendix will be empty until the jurisdictions adopt the plan
- Blank Mitigation Action Worksheet
- Completed Mitigation Action Worksheets

Questions

During the course of the meeting, attendees had several questions. Questions included issues regarding whether personal information (i.e., contact information) on sign-in sheets, meeting notes, and general correspondence could be redacted when published on the project website; confirmation as to whether the previous steering committee meeting notes and materials had been posted to the project website; whether the County needs to send a final notice to the non-participating municipality about the plan; and whether the proposed deadline in the next steps was flexible. Tetra Tech will confirm answers to any remaining queries directly to the County.



Next Steps

Ms. Stehli reviewed the following next steps with attendees:

- Ms. Seville will submit final comments and suggestions by June 8, 2015.
- Tetra Tech will respond with information on the remaining project questions noted above before June 9, 2015.
- Tetra Tech will put the finishing touches on the plan between June 4 and 9, 2015.
- Tetra Tech will submit the plan to PEMA for review on or about June 10, 2015. PEMA will probably take about 2 weeks to review the document.
- Tetra Tech will submit the plan to FEMA Region III for formal review in late June 2015. FEMA usually takes 2-3 months to complete the review. After that, Tetra Tech will address FEMA's comments and resubmit the plan until it receives APA status.

No attendees had any further questions or comments. Ms. Seville and Ms. Stehli thanked attendees for their time and participation.

The meeting adjourned at 7:30 p.m.





FULTON COUNTY HAZARD MITIGATION PLAN UPDATE Public Plan Draft Review Meeting Agenda

Thursday, June 4, 2015 | 6:30 p.m. – 8:00 p.m.

1.	Welcome
2.	Review the Planning Process
3.	Review the Document
4.	Next Steps
5.	Questions

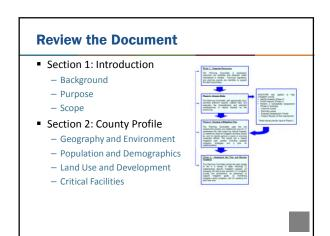





Agenda


- Welcome
- Review the Planning Process
- Review the Document
- Next Steps
- Questions
















Next Steps

- Finishing Touches
 June 4 9, 2015
- Submission to PEMA
 June 10, 2015
- Submission to FEMA Region III
 - Late June 2015

Questions?

Thank you for your time!









1

FULTON COUNTY HAZARD MITIGATION PLAN UPDATE Public Plan Draft Review Meeting



Thursday, June 4, 2015 | 6:30 p.m. – 8:00 p.m.

 			d		2-1-1-1
		Mary K. Strille	Minney Vong	Ruth Strait	Aluce Stohl:
		Futures Planing	Belfast Tur	EMA/011 FW.Cs.	AGENCY/ORGANIZATION
		mkrevilles Alton, pa.us	jktrucken @ frinty or net net	Kstrait@co.fuiton.A.us	E-MAIL ADDRESS
		719-485.3917	717-816-0946	717-485-3201	TEL.
			Future Co. Planning	Lange lax for lwp. Delikest Tur jithueten etherternstende futtules Planing Maritules Althur, reus Maritules Althur, reus Interviewe a Althur, reus Inte	V. Belfut Tur V. Belfut Tur Futth G. Planing

Page ____ of ____

•





FULTON COUNTY HAZARD MITIGATION PLAN UPDATE Public Plan Draft Review Meeting



Thursday, June 4, 2015 | 6:30 p.m. – 8:00 p.m.

							Marjorie Hudson	NAME
							Marjorie Hudson Ayp. Two Resident	AGENCY/ORGANIZATION
								E-MAIL ADDRESS
								TEL.



PUBLIC MEETING NOTICE Fulton County and its municipalities are updating the Fulton County Hazard Mitigation Plan (HMP). The HMP is designed to make our community more resistant to losses from natural and man-made disasters, and to enable the county and municipalities to be eligible for federal funding for qualifying mitigation projects. There will be a public meeting to review the updated risk assessment at the Fulton County Planning Office in the lower level of the Services for Children Building, 219 North Second Street, McConnellsburg, PA, from 6:30 to 8:00 p.m. on January 27, 2015. All interested parties are invited to attend and provide comments on the risk assessment, which is

"Draft Documents for Review" page at www.fultonhmp.com, For more information, contact Mary K. Seville of the Fulton County Planning Commission at 717-485-3717.

1-15-2t

PROOF OF PUBLICATION

STATE OF PENNSYLVANIA, COUNTY OF FULTON, ss:

<u>Jamie Greathead</u>, being duly sworn, deposes and says: that The Fulton County News was established in 1899, that it is a weekly newspaper of general circulation, published weekly, as defined by the Act of Assembly approved May 16, 1929, P.L. 1929, page 784, and that its place of business is McConnellsburg Borough, Fulton County, Pennsylvania, and that the attached printed notice is a copy of the legal advertisement, exactly as printed in the said publication in its issue of 1-15-15 1-22-15. That the affiant is not interested in the subject matter of the advertisement or advertising and that I, <u>Jamie Greathead</u>, am the publisher of The Fulton County News and that all allegations of the statement as to the time, place and character of publication are true.

nºd before me this avu A.D., 20 GOMMISSION EXPIRES M FIRST MONDAY IN JANUARY 2018

THURSDAY, FEBRUARY 5, 2015

PUBLIC MEETING NOTICE

Fulton County and its municipalities are updating the Fulton County Hazard Mitigation Plan (HMP). The HMP is designed to make our community more resist-

ant to losses from natural and man-made disasters, and to enable the county and municipalities to be eligible for federal funding for qualifying mitigation projects. There will be a public meeting to identify possible actions to reduce our communities' vulnerability to hazards from 6:30 to 8 p.m. on Tuesday, February 17, 2015. The meeting will be held in the EOC Conference Room, located in the lower level of the Services for Children Building at 219 N. Second Street in McConnellsburg. All interested parties are invited to attend and provide input. For more information, contact Mary K. Seville of the Fulton County Planning Commission at 717-485-3717. 2-5-2t

NOTICE Fulton County and its municipalities are updating the Fulton County Hazard Mitigation Plan (HMP). The HMP is designed to make our community more resistant to losses from natural and man-made disasters, and to enable the county and municipalities to be eligible for federal funding for qualifving mitigation projects. There will be a public meeting to review the updated set of mitigation goals, objectives and actions to be included in the revised HMP from 6:30 p.m. to 8 p.m. on Tuesday, March 31, 2015.

PUBLIC MEETING

The meeting will be held in the EOC Conference Room, located in the lower level of the Services for Children building at 219 North Second Street in McConnellsburg. All interested parties are invited to attend and provide input. For more information, contact Mary K. Seville of the Fulton County Planning Commission at 717-485-3717.

3-19-2t

PROOF OF PUBLICATION STATE OF PENNSYLVANIA, COUNTY OF FULTON, ss:

Jamie Greathead , being duly sworn, deposes and says: that The Fulton County News was established in 1899, that it is a weekly newspaper of general circulation, published weekly, as defined by the Act of Assembly approved May 16, 1929, P.L. 1929, page 784, and that its place of business is McConnellsburg Borough, Fulton County, Pennsylvania, and that the attached printed notice is a copy of the legal advertisement, exactly as printed in

the said publication in its issue of 3-19-15 3-26-15 That the affiant is not interested in the subject matter of the advertisement Jamie Greathead or advertising and that I, ____ , am the publisher of The Fulton County News and that all allegations of the statement as to the time, place and character of publication are true.

bscribed before me this A.D., 20 vothord **COMMISSION EXPIRES** .ommussion expit **FIRST MONDAY IN**

JANUARY 2018

PUBLIC COMMENT PERIOD AND PUBLIC DRAFT REVIEW MEETING **Fulton County and its** municipalities are completing the update of the Fulton **County Hazard Mitigation** Plan (HMP). The HMP is designed to make our community more resistant to losses from natural and man-made disasters, and to enable the county and municipalities to be eligible for federal funding for qualifying mitigation projects. The draft HMP can be found at www.fultonhmp.com, and will be available for public review from May 4 - June 4, 2015. There will be a public meeting to review the draft HMP and collect feedback from 6:30 to 8 p.m. on June 4, 2015. The meeting will be held in the EOC Conference Room, located in the lower level of the Services for Chil- bscribed before me this dren Building at 219 N. Second Street in McConnellsburg. All interested parties are invited to attend and the provide input. For more information, contact Mary K. expires Seville of the Fulton County Planning Commission at 717-485-3717. 5-7-2t

PROOF OF PUBLICATION

STATE OF PENNSYLVANIA, COUNTY OF FULTON, ss:

Jamie Greathead , being duly sworn, deposes and says: that The Fulton County News was established in 1899, that it is a weekly newspaper of general circulation, published weekly, as defined by the Act of Assembly approved May 16, 1929, P.L. 1929, page 784, and that its place of business is McConnellsburg Borough, Fulton County, Pennsylvania, and that the attached printed notice is a copy of the legal advertisement, exactly as printed in the said publication in its issue of 5-7-15, 5-14-15 That the affiant is not interested in the subject matter of the advertisement Jamie Greathead or advertising and that I, _____ ____, am the publisher of The Fulton County News and that all allegations of the statement as to the time, place and character of publication are true.

A.D., 20

MY COMMISSION EXPIRES FIRST MONDAY IN JANUARY 2018

10Honorau

Evaluation of Identified Hazards and Risk

Name:	Titlo
	litle:

Jurisdiction: _____

PART I

Identified Hazards 2010 HMP	How has the frequency of occurrence, magnitude of impact, and/or geographic extent changed in your community? NC = No Change; I = Increase; D = Decrease (Please provide an explanation for any hazards marked I or D in the "Additional Comments" column)	Additional Comments
Drought		
Earthquakes		
Environmental Hazards		
Floods, Flash Floods, and Ice Jams		
Hailstorms		
Severe Wind Storms		
Severe Winter Storms		
Subsidence and Sinkholes		
Transportation Hazards		
Wildfires		



PART II

Other Hazards:

Do any of these hazards, not previously profiled in the County's hazard mitigation plan; have the potential to affect your municipality significantly? (If so, please check the box)

Natural

	Avalanche/Glacier	Landslides
	Coastal Erosion	Lighting Strike
	Dust, Sand Storm	Pandemic and Infectious Disease
	Expansive Soils	Radon Exposure
	Extreme Temperature	Tsunami
	Hurricane, Tropical Storm, Nor'easter	Volcano
	Invasive Species	
Hun	nan-Caused	
	Building or Structure Collapse	Fixed Nuclear Facility
	Civil Disturbance	Levee Failure
	Dam Failures	Nuclear Attack
	Disorientation	Terrorism
	Drowning	Urban Explosion
	Energy Emergencies	Utility Interruption
	Fire	War and Criminal Activity



Other Comments:



Capability Assessment Survey

Jurisdiction: _____

Point of Contact Name and Title: _____

Phone: ______

Email: _____

1. Planning and Regulatory Capability: Please indicate whether the following planning or regulatory tools and programs are currently in place or under development for your jurisdiction by placing an "X" in the appropriate box, followed by the date of adoption/update. Then, for each particular item in place, identify the department or agency responsible for its implementation and indicate it's estimated or anticipated effect on hazard loss reduction (Supports, Neutral or Hinders) with the appropriate symbol and also indicate if there has been a change in the ability of the tool/program to result in loss reduction. Finally, please provide additional comments or explanations in the space provided.

		Status			Effect on Loss	Change Since	
Tool / Program	In Place	Date Adopted or Updated	Under Develop- ment	Dept./Agency Responsible	Reduction: + Support <i>O</i> Neutral - Hinder	Last Plan: + Positive - Negative	Comments
EXAMPLE: Hazard Mitigation Plan	Х	1/1/2006		Hazard County EMA	+	+	Interim update in 2008 revised mitigation strategy; completed one action.
Hazard Mitigation Plan							
Emergency Operations Plan							
Disaster Recovery Plan							
Evacuation Plan							
Continuity of Operations Plan							
NFIP							
NFIP – Community Rating System							
Floodplain Regulations (spec. NFIP Flood Damage Prevention Ordinance)							
Floodplain Management Plan							



Capability Assessment Survey

		Status			Effect on Loss	Change Since	
Tool / Program	In Place	Date Adopted or Updated	Under Develop- ment	Dept./Agency Responsible	Reduction: + Support <i>O</i> Neutral - Hinder	Last Plan: + Positive - Negative	Comments
Zoning Regulations							
Subdivision Regulations							
Comprehensive Land Use Plan (or General, Master or Growth Mgt. Plan)							
Open Space Management Plan (or Parks/Rec or Greenways Plan)							
Stormwater Management Plan / Ordinance							
Natural Resource Protection Plan							
Capital Improvement Plan							
Economic Development Plan							
Historic Preservation Plan							
Farmland Preservation							
Building Code							
Fire Code							
Firewise							
Storm Ready							
Other							



2. Administrative and Technical Capability: Please indicate whether your jurisdiction maintains the following staff members within its current personnel resources by placing an "X" in the appropriate box. Then, if YES, please identify the department or agency they work under and provide any other comments you may have in the space provided or with attachments.

Staff/Personnel Resources	Yes	No	Department/Agency	Comments
Planners (with land use / land development knowledge)				
Planners or engineers (with natural and/or human caused hazards knowledge)				
Engineers or professionals trained in building and/or infrastructure construction practices (includes building inspectors)				
Emergency Manager				
NFIP Floodplain Administrator				
Land Surveyors				
Scientists or staff familiar with the hazards of the community				
Personnel skilled in Geographic Information Systems (GIS) and/or FEMA's HAZUS program				
Grant writers or fiscal staff to handle large/complex grants				
Staff with expertise or training in Benefit-Cost Analysis				
Other				



3. Fiscal Capability: Please indicate whether your jurisdiction has access to or is eligible to use the following local financial resources for hazard mitigation purposes (including as match funds for State of Federal mitigation grant funds). Then, identify the primary department or agency responsible for its administration or allocation and provide any other comments you may have in the space provided or with attachments.

Financial Resources	Yes	No	Department/Agency	Comments
Capital Improvement Programming				
Community Development Block Grants (CDBG)				
Special Purpose Taxes				
Gas / Electric Utility Fees				
Water / Sewer Fees				
Stormwater Utility Fees				
Development Impact Fees				
General Obligation, Revenue, and/or Special Tax Bonds				
Partnering Arrangements or Intergovernmental Agreements				
Other				



4. Community Political Capability: Political capability in this instance is being measured by the degree to which local political leadership (including appointed boards) is willing to enact policies and programs that reduce hazard vulnerabilities in your community, even if met with some opposition. Examples may include guiding development away from identified hazard areas, restricting public investments or capital improvements within hazard areas, or enforcing local development standards that go beyond minimum State or Federal requirements (e.g., building codes, floodplain management, etc.). Rate the jurisdiction's political capability to enact policies and programs that reduce hazard vulnerabilities on a scale from 0 to 5. Generally, a higher the score corresponds to a higher degree of community political capability.

•			
5-Very Willing	3-Moderately Willing	0-Unwilling to Adopt Policies/Programs	Score:



5. Self-Assessment of Capability: Please provide an approximate measure of your jurisdiction's capability to effectively implement hazard mitigation strategies to reduce hazard vulnerabilities. Using the following table, please place an "X" in the box marking the most appropriate degree of capability (Limited, Moderate or High) based upon best available information and the responses provided in Sections 1-5 of this survey. For multi-jurisdictional plans, record the results of this section into the Self-Assessment Capability Matrix in Appendix 4.

Area	Degree of Capability					
Aled	Limited	Moderate	High			
Planning and Regulatory Capability						
Administrative and Technical Capability						
Fiscal Capability						
Community Political Capability						
Community Resiliency Capability						



Mitigation Strategy 5-Year Mitigation Plan Review

Purpose: To fulfill requirement that plan maintenance from previous plan has been completed and to obtain early feedback from the local mitigation planning committee on the plan update to incorporate into the update process.

Instructions: Complete the Goal and Objective Review Worksheet and Mitigation Action Plan Review Worksheet on the next two pages keeping the following questions in mind:

• Do the goals, objectives, and actions address current and expected conditions?

- Go through each goal and objective to determine: Should goal be carried forward into updated plan? Should goal be changed based on current conditions in community? Should goal be discontinued and if so why?
- Progress on actions should be noted. For each action the following questions should be answered: What is status? What progress has been made? Should action be continued in updated plan? Should action be discontinued and if so why?
- Has the nature or magnitude of hazard risk changed?
- Are current resources adequate to implement the Plan?
- Should additional local resources be committed to address identified hazard threats?
- Are there any issues that have limited the current implementation schedule?
- Have the implementation of identified mitigation actions resulted in expected outcomes?
- Has the Mitigation Planning Committee measured the effectiveness of completed hazard mitigation projects in terms of specific dollar losses avoided?
- Did the jurisdictions, agencies and other partners participate in the plan implementation process as proposed?

• Other?

Before completing the worksheets, the group may wish to discuss the above questions in a round robin format, using a flip chart. The questions are standard questions; however it is important to check the existing hazard mitigation plan maintenance section to see if there are additional questions that need to be considered.



Goal and Objective Review Worksheet

Instructions: Write each goal and objective identified in the existing hazard mitigation plan. Use the comment boxes to provide feedback or to suggest modification of any of the proposed goals or objectives. You may suggest additional objectives below each goal, or new goals and objectives on the last page of this exercise.

	Existing Goals and Objectives	Comments
Goal 1	Prevent hazards from impacting the community.	
Objective 1.A	Work with the municipalities to create and/or update land use regulations (e.g., zoning, subdivision, and land development).	
Objective 1.B	Complete and/or update stormwater management plans for all the watersheds in the County.	
Objective 1.C	Address areas of roadways that are vulnerable to hazard impacts.	

Goal 2	Protect the people, property, and environment in hazard areas.				
Objective 2.A	Examine property protection measures and their applicability to the community.				
Objective 2.B	Identify hazard areas in which property protection measures would be most effective.				



	Existing Goals and Objectives	Comments
Goal 3	Maintain and enhance emergency services capabilities in the co	ommunity.
Objective 3.A	Ensure adequate communications capabilities among emergency response organizations.	
Objective 3.B	Continue to train municipal Emergency Management Coordinators on hazard protection and response.	
Objective 3.C	Ensure adequate water supply to fight urban and wildland fires.	

Goal 4	Protect natural resources within the hazard areas.
Objective 4.A	Continue working with the Conservation District to ensure that the County's natural resources are protected.
Objective 4.B	Maintain environmental education programs that the conservation and extension offices conduct, and perhaps create new ones.

Goal 5	Ensure that stakeholder groups have necessary information to	mitigate against hazard impacts.
Objective 5.A	Continue StormReady program participation.	
Objective 5.B	Update and maintain the County Web site with current information from all departments.	
Objective 5.C	Maintain the linkage between the County GIS and tax assessment records to obtain information on condition, number of stories, and age of construction.	



	Suggested Additional Goals and/or Objectives	Comments
Goal		
Objective		
Objective		
Objective		

Goal	
Objective	
Objective	
Objective	

Goal	
Objective	
Objective	
Objective	



Mitigation Action Plan Review Worksheet

Instructions: List each mitigation action from the existing hazard mitigation plan and identify its status as "No Progress / Unknown," "In Progress / Not Yet Complete," "Continuous," "Completed," or "Discontinued." Include review comments for each action.

			Status			
Existing Mitigation Action	No Progress / Unknown	In Progress/ Not Yet Complete	Continuous	Completed	Discontinued	Review Comments
1.A.1: Conduct workshops and training for municipal officials on the benefits of land use regulations to protect new and existing structures and infrastructure.						
1.B.1: Create and maintain stormwater management plans for the County's watersheds.						
1.C.1: Redesign the Timber Ridge Road, Great Cove Road (US-522) intersection to provide adequate sight distance for motorists turning from Timber Ridge Road.						
1.C.2: Lower and slope the road bank at the intersection of Sipes Mill Road (SR 4001) and Palmer Road (T-383) to increase visibility when entering Sipes Mill Road.						
1.C.3: Replace three tiles on Johnstons Drive with one squash tile.						
1.C.4: Construct a bridge on Creek Road (T- 388) in Licking Creek Township over the creek fording.						
1.C.5: Replace the road tile on Back Hollow Road in Harrisonville.						
1.C.6: Increase visibility at the intersection of Great Cove Road (US-522) and Alpine Road.						
1.C.7: Increase visibility at the intersection of Great Cove Road (US-522) and Bethel Church Road.						



			Status			
Existing Mitigation Action	No Progress / Unknown	In Progress/ Not Yet Complete	Continuous	Completed	Discontinued	Review Comments
1.C.8: Increase visibility at the intersection of State Route 643 and Spring Road.						
1.C.9: Increase visibility at the intersection of Stoney Break Road and Black Oak Road.						
1.C.10: Increase visibility at the intersection of Buck Valley Road and Mays Chapel Road.						
 2.A.1: Obtain information on existing and proposed new structures in the areas with the highest relative vulnerability to determine the best property protection methods. The following information should be obtained: Lowest-floor elevation Number of stories Presence of a basement 						
Market and/or replacement value						
2.A.2: Obtain information for all existing and proposed new structures in the 1% chance floodplain to determine the best property protection methods to promote with individual property owners.						
2.A.3: Examine the effects of requiring anchor straps and improved roofing shingles on new and existing manufactured homes and residences of the County.						
2.B.1: Establish a Firewise Program in the County, especially around the Meadow Grounds Lake, Cowans Gap State Park, and Breezewood Park.						
3.A.1: Identify and apply for funding to enhance the County's radio system.						
3.A.2: Identify and apply for funding to upgrade the County's emergency responders' radio equipment.						



			Status			
Existing Mitigation Action	No Progress / Unknown	In Progress/ Not Yet Complete	Continuous	Completed	Discontinued	Review Comments
3.A.3: Identify and implement backup communications systems for emergency response organizations.						
3.B.1: Include hazard mitigation periodically as a topic in the Quarterly Emergency Management Coordinator Training session(s).						
3.C.1: Install dry hydrant locations along PA- 655 to assist the Needmore Fire Company.						
4.A.1: Protect natural wetlands that may absorb floodwaters.						
4.A.2: Implement programs deemed necessary by the Conservation District.						
4.B.1: Coordinate with the conservation and extension offices to provide education and training to emergency responders, managers, and municipal officials.						
5.A.1: Recruit SkyWarn Spotters in the County.						
5.A.2: Encourage major employers and other facilities to participate in the subordinate StormReady programs.						
5.B.1: Seek relevant input from all departments during the pre-impact, impact, and post-impact phases of an emergency.						
5.C.1: Identify and fill gaps in information needed to conduct vulnerability analysis in hazard areas.						
5.C.2: Evaluate GIS and other software packages to find the ideal system for the County's use.						



Evaluation of Identified Hazards and Risk

Name: <u>Marlin E Harr</u> Jurisdiction: <u>Ayr Township</u>

PART I

Identified Hazards 2010 HMP	How has the frequency of occurrence, magnitude of impact, and/or geographic extent changed in your community? NC = No Change; I = Increase; D = Decrease (Please provide an explanation for any hazards marked I or D in the "Additional Comments" column)	Additional Comments
Drought	NC .	
Earthquakes		
Environmental Hazards	NC	
Floods, Flash Floods, and Ice Jams	NC.	
Hailstorms		
Severe Wind Storms		
Severe Winter Storms		
Subsidence and Sinkholes		
Transportation Hazards	NC	
Wildfires		



PART II

Other Hazards:

Do any of these hazards, not previously profiled in the County's hazard mitigation plan; have the potential to affect your municipality significantly? (If so, please check the box)

Natural

٣

•

	Avalanche/Glacier	Landslides
	Coastal Erosion	Lighting Strike
	Dust, Sand Storm	Pandemic and Infectious Disease
	Expansive Soils	Radon Exposure
	Extreme Temperature	Tsunami
	Hurricane, Tropical Storm, Nor'easter	Volcano
	Invasive Species	
Hun	nan-Caused	
	Building or Structure Collapse	Fixed Nuclear Facility
		 i Mea Madical Facility
	Civil Disturbance	Levee Failure
	Civil Disturbance Dam Failures	
		 Levee Failure
	Dam Failures	 Levee Failure Nuclear Attack
	Dam Failures Disorientation	Levee Failure Nuclear Attack Terrorism



Other Comments:

.

÷



Capability Assessment Survey

Capability Assessment Survey

Phone: 717- 485-3858 Jurisdiction: Hyr Township Email: Point of Contact Name and Title: Wharlin E. Harr, Chairman dracha.net

Ļ Planning and Regulatory Capability: Please indicate whether the following planning or regulatory tools and programs are currently in place or under development for your jurisdiction by placing an "X" in the appropriate box, followed by the date of adoption/update. Then, for each the ability of the tool/program to result in loss reduction. Finally, please provide additional comments or explanations in the space provided. effect on hazard loss reduction (Supports, Neutral or Hinders) with the appropriate symbol and also indicate if there has been a change in particular item in place, identify the department or agency responsible for its implementation and indicate it's estimated or anticipated

		Status			Effect on Loss		
Tool / Program	ln Place	Date Adopted or Updated	Under Develop- ment	Dept./Agency Responsible	Reduction: + Support <i>O</i> Neutral - Hinder	Liange Since Last Plan: + Positive - Negative	Comments
(XMMPL), Hazard Minigation Plan	×			Hanted Contry		~	action of the second se
Hazard Mitigation Plan	\times	8-2010					
Emergency Operations Plan	\times	3-2012					
Disaster Recovery Plan				-			
Evacuation Plan							
Continuity of Operations Plan							
NFIP	\times	2-18-11					
NFIP – Community Rating System							
Floodplain Regulations (spec. NFIP Flood Damage Prevention Ordinance)							
Floodplain Management Plan							
J							

DMA 2000 Hazard Mitigation Plan - Fulton County, Pennsylvania

Capability Assessment Survey

						.,	0
					4-18-12	X	Other Physical Hurd Scurthe Incos X
					17-13-13	\prec	Storm Ready
							Firewise
							Fire Code
					3-29-04	$\stackrel{\scriptstyle }{\prec}$	Building Code
							Farmland Preservation
							Historic Preservation Plan
					-		Economic Development Plan
							Capital Improvement Plan
							Natural Resource Protection Plan
					12-2010	-	Stormwater Management Plan / Ordinance
							Open Space Management Plan (or Parks/Rec or Greenways Plan)
							Comprehensive Land Use Plan (or General, Master or Growth Mgt. Plan)
					9-30-96	\times	Subdivision Regulations
							Zoning Regulations
Comments	Last Plan: + Positive - Negative	Reduction: + Support O Neutral - Hinder	Dept./Agency Responsible	Under Develop- ment	Date Adopted or Updated	ln Place	Tool / Program
	Change Since	Effect on Loss			Status		

DMA 2000 Hazard Mitigation Plan – Fulton County, Pennsylvania

Ν

Ņ Administrative and Technical Capability: Please indicate whether your jurisdiction maintains the following staff members within its current personnel resources by placing an "X" in the appropriate box. Then, if YES, please identify the department or agency they work under and provide any other comments you may have in the space provided or with attachments.

Staff/Personnel Resources	Yes	No	Department/Agency	Comments
Planners (with land use / land development knowledge)		×		
Planners or engineers (with natural and/or human caused hazards knowledge)		×		
Engineers or professionals trained in building and/or infrastructure construction practices (includes building inspectors)	×			
Emergency Manager		×		
NFIP Floodplain Administrator		*		
Land Surveyors		*		
Scientists or staff familiar with the hazards of the community		\prec		
Personnel skilled in Geographic Information Systems (GIS) and/or FEMIA's HAZUS program		\prec		
Grant writers or fiscal staff to handle large/complex grants		\times		
Staff with expertise or training in Benefit-Cost Analysis		×		
Other		-		

ω

ω Fiscal Capability: Please indicate whether your jurisdiction has access to or is eligible to use the following local financial resources for agency responsible for its administration or allocation and provide any other comments you may have in the space provided or with attachments. hazard mitigation purposes (including as match funds for State of Federal mitigation grant funds). Then, identify the primary department or

Financial Resources	Yes No	Department/Agency	Comments
Capital Improvement Programming	¥		
Community Development Block Grants (CDBG)	* -		
Special Purpose Taxes	tung		
Gas / Electric Utility Fees	×		
Water / Sewer Fees	*		
Stormwater Utility Fees	×		
Development Impact Fees	×		
General Obligation, Revenue, and/or Special Tax Bonds	*		
Partnering Arrangements or Intergovernmental Agreements	\checkmark		
Other			

Te DMA 2000 Hazard Mitigation Plan – Fulton County, Pennsylvania

4-

Capability Assessment Survey

4 Community Political Capability: Political capability in this instance is being measured by the degree to which local political leadership vulnerabilities on a scale from 0 to 5. Generally, a higher the score corresponds to a higher degree of community political capability. building codes, floodplain management, etc.). Rate the jurisdiction's political capability to enact policies and programs that reduce hazard some opposition. Examples may include guiding development away from identified hazard areas, restricting public investments or capital improvements within hazard areas, or enforcing local development standards that go beyond minimum State or Federal requirements (e.g., (including appointed boards) is willing to enact policies and programs that reduce hazard vulnerabilities in your community, even if met with

5-Very Willing 3-Moderately Willing **0-Unwilling to Adopt Policies/Programs** Score:

01

es.

ຸທ Self-Assessment of Capability: Please provide an approximate measure of your jurisdiction's capability to effectively implement hazard mitigation strategies to reduce hazard vulnerabilities. Using the following table, please place an "X" in the box marking the most appropriate survey. For multi-jurisdictional plans, record the results of this section into the Self-Assessment Capability Matrix in Appendix 4. degree of capability (Limited, Moderate or High) based upon best available information and the responses provided in Sections 1-5 of this

	Degree of Capability
Area	Limited Moderate High
Planning and Regulatory Capability	
Administrative and Technical Capability	X
Fiscal Capability	×
Community Political Capability	
Community Resiliency Capability	\checkmark

Review
Plan F
Mitigation
5-Year
Strategy
Mittigation

Purpose: To fulfill requirement that plan maintenance from previous plan has been completed and to obtain early feedback from the local mitigation planning committee on the plan update to incorporate into the update process.

Instructions: Complete the Goal and Objective Review Worksheet and Mitigation Action Plan Review Worksheet on the next two pages keeping the following questions in mind:

 Do the goals, objectives, and actions address current and expected conditions? Go through each goal and objective to determine: Should goal be carried forward into updated plan? Should goal be chanced based on current conditions in community? Should goal be discontinued and if so why?
 Progress on actions should be noted. For each action the following questions should be answered: What is status? What progress has been made? Should action be continued in updated plan? Should action be discontinued and if so why?
 Has the nature or magnitude of hazard risk changed? Are current resources adequate to implement the Plan?
• Should additional local resources be committed to address identified hazard threats?
Have the implementation of identified mitigation actions resulted in expected outcomes?
• Has the Mitigation Planning Committee measured the effectiveness of completed hazard mitigation projects in terms of
 Did the jurisdictions, agencies and other partners participate in the plan implementation process as proposed?
Other?
Before completing the worksheets, the group may wish to discuss the above questions in a round robin format, using a flip chart. The questions are standard questions; however it is important to check the existing hazard mitigation plan maintenance section to see if there are additional questions that need to be considered.



Mitigation Strategy 5-Year Mitigation Plan Review

Goal and Objective Review Worksheet

Instructions: Write each goal and objective identified in the existing hazard mitigation plan. Use the comment boxes to provide feedback or to suggest modification of any of the proposed goals or objectives. You may suggest additional objectives below each goal, or new goals and objectives on the last page of this exercise.

	Existing Goals and Objectives Comments
Goal 1	Prevent hazards from impacting the community.
Objective 1.A	Work with the municipalities to create and/or update land use regulations (e.g., zoning, subdivision, and land development).
Objective 1.B	Complete and/or update stormwater management plans for all the watersheds in the County.
Objective 1.C	Address areas of roadways that are vulnerable to hazard impacts.
Goal 2	Protect the people, property, and environment in hazard areas.

Goal 2	Protect the people, property, and environment in hazard areas.
Objective 2.A	Examine property protection measures and their applicability to the community.
Objective 2.B	Identify hazard areas in which property protection measures would be most effective.

DMA 2000 Hazard Mitigation Plan – Fulton County, Pennsylvania

ŝ

Mitigation Strategy 5-Year Mitigation Plan Review

.

	Existing Goals and Objectives Comments
Goal 3	Maintain and enhance emergency services capabilities in the community.
Objective 3.A	Ensure adequate communications capabilities among emergency response organizations.
Objective 3.B	Continue to train municipal Emergency Management Coordinators on hazard protection and response.
Objective 3.C	Ensure adequate water supply to fight urban and wildland fires.
Goal 4	Protect natural resources within the hazard areas.
Objective 4.A	Continue working with the Conservation District to ensure that the County's natural resources are protected.
Objective 4.B	Maintain environmental education programs that the conservation and extension offices conduct, and perhaps create new ones.
Goal 5	Ensure that stakeholder groups have necessary information to mitigate against hazard impacts.
Objective 5.A	Continue StormReady program participation.
Objective 5.B	Update and maintain the County Web site with current information from all departments.
Objective 5.C	Maintain the linkage between the County GIS and tax assessment records to obtain information on condition, number of stories, and age of construction.

6

Goal	Suggested Additional Goals and/or Objectives	E E
Objective	update existing subdivision and land devetopment ordinance	Dussibly a multi-
Objective		
Objective		
Goal		
Objective		
Objective		
Objective		
Goal		
Objective		
Objective		
Objective		

DMA 2000 Hazard Mitigation Plan – Fulton County, Pennsylvania

4

Mitigation Strategy 5-Year Mitigation Plan Review

Mittigation Action Plan Review Worksheet

Instructions: List each mitigation action from the existing hazard mitigation plan and identify its status as "No Progress / Unknown," "In Progress / Not Yet Complete," "Completed," or "Discontinued." Include review comments for each action.

			Status			
Existing Mitigation Action	No Progress <i>I</i> Unknown	No In Progress Progress/ / Not Yet Unknown Complete	Continuous		Completed Discontinued	Review Comments
1.A.1: Conduct workshops and training for municipal officials on the benefits of land use				-		
regulations to protect new and existing structures and infrastructure.						
1.B.1: Create and maintain stormwater						
management plans for the County's watersheds.						
1.C.1: Redesign the Timber Ridge Road,						
Great Cove Road (US-522) intersection to						
provide adequate sight distance for motorists						
turning from Limber Hidge Hoad.						
1.C.2: Lower and slope the road bank at the						
intersection of Sipes Mill Hoad (SH 4001) and Palmer Road (T-383) to increase						
visibility when entering Sipes Mill Road.						
1.C.3: Replace three tiles on Johnstons Drive with one squash tile.						
1.C.4: Construct a bridge on Creek Road (T-						
388) in Licking Creek Township over the						
1 C.5. Benlace the road tile on Back Hollow						
Road in Harrisonville.						
ity at the intersec						
Great Cove Road (US-522) and Alpine Road.						
1.C.7: Increase visibility at the intersection of Great Cove Road (US-522) and Bethel		-				
Church Road.						

ŵ

Mitigation Strategy 5-Year Mitigation Plan Review

•

Esting latigation detion 100 <th></th> <th></th> <th></th> <th>Status</th> <th></th> <th></th> <th></th>				Status			
e d d d d	Existing Mitigation Action	No Progress / Unknown	In Progress/ Not Yet Complete	Continuous	Completed	Discontinued	Review Comments
1.C.S. Increase visibility at the intersection of Stome yellsext Road. Image: Class All Stack Cask Road. 1.C.S. Increases visibility at the intersection of Buck Valley Road and Mays Chapel Road. Image: Class All Stack Cask Road. 1.C.S. Increases visibility at the intersection of Buck Valley Road and Mays Chapel Road. Image: Class All Stack Cask Road. 0.f Buck Valley Road and Mays Chapel Road. Image: Class All Stack Cask Road. Image: Class All Stack Cask Road. 1.C.S. Origination on existing and proposed new structures in the areas with the highest relative vulnerability to determine the highest relative vulnerability to determine table stratification should be obtained: Lowest road relative all the class of the clained: All Market Lon relative all the strating and proposed new structures in the 1% chance proposed new structures in the 1% chance proposed new structures in the 1% chance proposed new structures in the bast property proposed new structures in the bast property proposed new structures in the 1% chance and restact strating and proposed new structures in the 1% chance proposed new structures in the bast property prodocion methods to promote which individual property and road strating and property area chance and the method road strating and property area chance and the method road strating and property area chance and the Metadow fereacewood Park. Image: Class State Park, and Breacewood Park. 2.A.2. Identify and apply for funding to propertify end apply for funding to propertify end apply for funding to propertify end apply for funding to property energency	1.C.8: Increase visibility at the intersection of State Route 643 and Spring Road.						
T. Ottis intromases visibility at the intersection I. C. D. Intensess visibility at the intersection of Bluck Valley Road and Mays Chapel Road. I. C. D. Intensess visibility at the intersection of Bluck Valley Road and Mays Chapel Road. I. C. D. Intensess visibility at the intersection of Bluck Valley Road and Mays Chapel Road. I. C. D. Intersess visibility at the intersection proposed new structures in the areas with I. C. D. Intersection number of stores I. C. D. Intersection • Number of stores I. C. D. D. Intersection • Number of stores I. C. D. D. Intersection • Number of stores I. C. D. D. Intersection • Number of stores I. C. D.	1.C.9: Increase visibility at the intersection of						
 C. Sharin Kanazuca and Marys Chapel Fload. Z. A.: Obtain information on existing and the highest relative vultures in the areas property protection methods. The fighest relative vultures in the areas property protection methods. The fighest relative vultures in the areas property protection methods. The fighest relative vultures in the areas property protection methods. The fighest relative vultures in the areas property protection methods. The fighest relative vultures in the areas property protection methods. The fighest relative vultures in the areas property protection methods. The fighest relative vultures in the areas property protection methods. The fighest relative vultures in the areas property and prosent and the areas property or and the areas property protection methods. The fighest relative vultures in the areas property protection methods. The fighest relative vultures in the areas property protection methods. The fighest relative vultures in the areas property protection methods. The fighest relative vultures and resisting and protection methods. The fighest relative vultures and resisting and protection methods. The fighest relative vultures and resisting and the article soft relative fighest and resisting and the fighest and resisting and the article soft relative fighest and resisting and the county is specially around the Meadow fighest and resisting and the county areas and resisting the county areas and resisting and the county areas and resisting and the county areas and resisting the	3001EV DIEAK FUGU allU DIALA UAK FUGU.						
2. A.1: Obtain information on existing and proposed laws vulnerability to determines in the neighest relaxe vulnerability to determine the needs within the highest relaxe vulnerability to determine the laws rulnerability to rule rule. • Lowest-floor indication for all evisiting and proposed new structures in the laws runcation for all evisiting and proposed new structures in the floor reprosed new structures in the rule. • Advect angle of a tequiring condition of teams and negligence of the Condition abounds the effects of requiring another straps and inspired and residences of the County. Stepecially around the Mark and County. Stepecially around the Mark and Residences of the County. • Advect angle of a storing and residences of the County. • Advect angle of a requiring another straps and inspires • Advect angle of a requiring another straps and methods. • Advect angle of the County. • Advect angle of the county strate reak, and residences of the County. • Advect angle of strap rule of the County. • Advect angle of the county and residences • Advect angle of the county and residences • Advect angle of the county.	of Buck Valley Road and Mays Chapel Road.						
The proposed new structures in the actes with the hest property protection methods. The clowing information should be obtained:	2.A.1: Obtain information on existing and						
the best program protection methods. The following information should be obtained: • Loweer-floor elevation • Loweer-floor elevation • Loweer-floor elevation • Loweer-floor elevation • Nummer of stories • Presence of a basement • Market and/or replacement value 2.4.3: Cottain information for all existing and propection methods to promote with individual propection methods to promote with individual propertion methods to promote with individual anchor straps and improved roofing shingles on new and existing and methods and resisting and resist	proposed new surctures in the areas with the highest relative vulnerability to determine						
following information should be obtained: • Loweest-floor elevation • Number of stories • Number of stories • Number of stories • Number of stories • Market and/or replacement value • Attreat and/or replacement value • Market and/or replacement value • Attreat and/or replacement value • Additi information for all existing and propeed that individual • Attreat and/or replacement value • Additi information for all existing and propeed to methods to promote with individual • Attreat and/or replacement value • Additionation for all existing and property protection methods to promote with individual • Attreat and/or replacement value • A.3. Examine the effects of requiring anotor straps and improved roofing shingles • Attreat and/or straps and improved roofing shingles • on new and existing manufactured homes • Attreated was • Attreated was • and residences of the County, especially around the Meadow • Attreated county is readio system. • Attreated proved roofing to enhance the County's readio system. • A.1. Identify and apply for funding to enhance the County's readio equipment. • Attriated county's readio system. • Attriated county's readio system. • A.2. Identify and apply for funding to reproved readio readencement was readencement. • Attriated county's readio system. • Attriatedounty requery or proveed readencement was readencemen	the best property protection methods. The						
 Lowest-floor elevation Number of stories Aresense of anote in the resting and proposed new structures in the 1% chance and the lifetist of the County. Z.A.3: Examine the effects of requing singles on new rates and improved nomes and residences of the County. Z.B.1: Establish a Firewise Program in the County, especially around the Meadow Groundy, especially around the Meadow Groundy, sepecially and apply for funding to enhance the County's radio system. J.A.1: Identify and apply for funding to uptace the County's radio system. J.A.2: Identify and apply for funding to uptace the County's radio equipment, responders' radio equipment. 	following information should be obtained:						
 Number of stories Number of stories Ansente of a basement Presence of a basement Presence P	 Lowest-floor elevation 						
	Number of stories						
• Market and/or replacement value 2.A.2: Obtain information for all existing and propection methods to promote with individual propection methods to promote with individual property owners. 2.A.2: Obtain information for all existing and propection methods to promote with individual property owners. property owners. 2.A.3: Examine the best property protection methods to promote with individual property owners. property owners. 2.A.3: Examine the County. 2.A.3: Examine the Second paintles and residences of the County. 2.B.1: Establish a Firewise Program in the County, sepecially around the Meadow Grounds Lake. Cowans Gap State Park, and Brezzewood Park. 3.A.1: Identify and apply for funding to enhance the County's radio system. 3.A.1: Identify and apply for funding to upgrade the County's radio system.	 Presence of a basement 						
2.A.2: Obtain information for all existing and proposed new structures in the 1% chance proposed new structures in the 1% chance property owners. 2.A.3: Examine the effects of requiring anchor straps and improved roofing shingles anchor straps and improved roofing shing to 3.A.1: Identify and apply for funding to upgrade the County's emergency responders' radio equipment.	 Market and/or replacement value 						
proposed new structures in the 1% chance proposed new structures in the 1% chance floodplain to determine the best property propretycion methods to promote with individual profile	2.A.2: Obtain information for all existing and						
Inocaptain to determine the best property protection methods to promote with individual anchor straps and improved roofing shingles on new and existing manufactured homes and residences of the County. 2.A.S. Examine the effects of requiring anchor straps and improved roofing shingles on new and existing manufactured homes and residences of the County. 2.B. I. Establish a Firewise Program in the County. especially around the Meadow Grounds Lake, Cowans Gap State Park, and Breazewood Park. 3.A. I: Identify and apply for funding to upgrade the County's emergency responders' radio equipment. 3.A. 2: Identify and apply for funding to upgrade the County's emergency	proposed new structures in the 1% chance						
property ownes. 2.A.3: Examine the effects of requiring anchored roofing shingles 2.A.3: Examine the effects of requiring an on rew and existing manufactured homes and residences of the County. 2.B.1: Establish a Firewise Program in the County. especially around the Meadow Grounds Lake, Cowans Gap State Park, and Breazewood Park. 3.A.1: Identify and apply for funding to enhance the County's radio system. 3.A.2: Identify and apply for funding to upgrade the County's emergency responders' radio equipment.	noodplain to determine the best property motestion methods to promote with individual						
2.A.3: Examine the effects of requiring anchor straps and improved roofing shingles on new and existing manufactured homes and residences of the County. Image: County	processor memory of the management of the mana the management of the management of t						
anchor straps and improved roofing shingles on new and existing manufactured homes and residences of the County. 2.B.1: Establish a Firewise Program in the County, especially around the Meadow Grounds Lake, Cowans Gap State Park, and Breezewood Park. 3.A.1: Identify and apply for funding to enhance the County's radio system. 3.A.2: Identify and apply for funding to upgrade the County's emergency responders' radio equipment.	2.A.3: Examine the effects of requiring						
on new and existing manufactured homes and residences of the County. 2.B.1: Establish a Firewise Program in the County, especially around the Meadow Grounds Lake, Cowans Gap State Park, and Breezewood Park. 3.A.1: Identify and apply for funding to enhance the County's radio system. 3.A.2: Identify and apply for funding to upgrade the County's emergency responders' radio equipment.	anchor straps and improved roofing shingles						
and residences of the County. 2.B.1: Establish a Firewise Program in the County, especially around the Meadow Grounds Lake, Cowans Gap State Park, and Breazewood Park. 3.A.1: Identify and apply for funding to enhance the County's radio system. 3.A.2: Identify and apply for funding to upgrade the County's emergency responders' radio equipment.	on new and existing manufactured homes						
2.B.1: Establish a Firewise Program in the County, especially around the Meadow County, especially around the Meadow Grounds Lake, Cowans Gap State Park, and Breazewood Park. 3.A.1: Identify and apply for funding to enhance the County's radio system. 3.A.2: Identify and apply for funding to upgrade the County's emergency radio equipment. 	and residences of the County.						
County, especially around the Meadow V Grounds Lake, Cowans Gap State Park, and V Breazewood Park. 3.A.1: Identify and apply for funding to a.1: Identify and apply for funding to Image: County's radio system. a.2.2: Identify and apply for funding to Image: County's emergency a.2.2: Identify and apply for funding to Image: County's emergency a.2.2: Identify and apply for funding to Image: County's emergency a.2.2: Identify and apply for funding to Image: County's emergency a.2.2: Identify and apply for funding to Image: County's emergency a.2.2: Identify and apply for funding to Image: County's emergency a.2.3.4: radio equipment. Image: County's emergency	2.B.1: Establish a Firewise Program in the			`			
Grounds Lake, Cowans Gap State Park, and Breazewood Park. 3.A.1: Identify and apply for funding to enhance the County's radio system. 3.A.2: Identify and apply for funding to upgrade the County's emergency responders' radio equipment.	County, especially around the Meadow						
Breezewood Park. 3.A.1: Identify and apply for funding to a.A.2: Identify and apply for funding to upgrade the County's emergency versponders' radio equipment.	Grounds Lake, Cowans Gap State Park, and			7			
3.A.1: Identify and apply for funding to enhance the County's radio system. 3.A.2: Identify and apply for funding to upgrade the County's emergency responders' radio equipment.	Breezewood Park.						
enhance the County's radio system. 3.A.2: Identify and apply for funding to upgrade the County's emergency responders' radio equipment.	3.A.1: Identify and apply for funding to						
3.A.2: Identify and apply for funding to upgrade the County's emergency responders' radio equipment.	enhance the County's radio system.	-					
upgrade the County's emergency responders' radio equipment.	3.A.2: Identify and apply for funding to						
responders' radio equipment.	upgrade the County's emergency						
	responders' radio equipment.						

DMA 2000 Hazard Mitigation Plan – Fulton County, Pennsylvania

0

Mitigation Strategy 5-Year Mitigation Plan Review

			Status			
Existing Mitigation Action	No Progress <i>1</i> Unknown	In Progress/ Not Yet Complete	Continuous	Completed	Completed Discontinued	Review Comments
3.A.3: Identify and implement backup communications systems for emergency response organizations.						
3.B.1: Include hazard mitigation periodically as a topic in the Quarterly Emergency Management Coordinator Training session(s).						
3.C.1: Install dry hydrant locations along PA- 655 to assist the Needmore Fire Company.						
4.A.1: Protect natural wetlands that may						
4.A.2: Implement programs deemed necessary by the Conservation District.						
4.B.1: Coordinate with the conservation and extension offices to provide education and						
training to emergency responders, managers, and municipal officials.						
5.A.1: Recruit SkyWarn Spotters in the County.						
5.A.2: Encourage major employers and other facilities to participate in the subordinate StormReady programs.						
5.B.1: Seek relevant input from all departments during the pre-impact, impact, and post-impact phases of an emergency.						
5.C.1: Identify and fill gaps in information needed to conduct vulnerability analysis in hazard areas.						
5.C.2: Evaluate GIS and other software packages to find the ideal system for the Country's use.						

1

Mitigation Action Worksheet

Municipality(ies):	Action
Ayr	Stormwater run Off along Rt 16 from True Value to Cityo Station
Action Number:	trom true value to city's showing
Location (address, lat/long)	SR 16
Mitigation Technique Category	
Hazard(s) Addressed	Stormwater run OFF
Priority (High, Medium, Low)	Medium
Estimated Cost	
Potential Funding Streams	
Timeline	
Lead Agency/Department	PA DOT
Support Agency(ies)/ Department(s)	
	Project Point of Contact
Name	Denise Grissinger
Title	Secretary
Agency/Department	Ayr Township
Phone	485-4907
E-mail	dracpanet

ALC:

Æ

Evaluation of Identified Hazards and Risk

Name: PAULA SHIVES Title: SEC. Jurisdiction: BELFAST TOWNSHIP

PART I

	How has the frequency of occurrence, magnitude of impact, and/or geographic extent changed in your community?	
Identified Hazards 2010 HMP	NC = No Change; I = Increase; D = Decrease	Additional Comments
	(Please provide an explanation for any hazards marked I or D in the "Additional Comments" column)	
Drought	NC	
Earthquakes	NC	
Environmental Hazards	NC	
Floods, Flash Floods, and Ice Jams	NC.	
Hailstorms	NC.	
Severe Wind Storms	NC	
Severe Winter Storms	NC	
Subsidence and Sinkholes	NC	
Transportation Hazards	NC.	
Wildfires	NC	

PART II

Other Hazards:

Do any of these hazards, not previously profiled in the County's hazard mitigation plan; have the potential to affect your municipality significantly? (If so, please check the box)

Natural

	Avalanche/Glacier		Landslides
	Coastal Erosion	v	Lighting Strike
	Dust, Sand Storm	V	Pandemic and Infectious Disease
	Expansive Soils	V	Radon Exposure
	Extreme Temperature		Tsunami
	Hurricane, Tropical Storm, Nor'easter		Volcano
	Invasive Species		
Hun	nan-Caused		
<u>k</u>	Building or Structure Collapse		Fixed Nuclear Facility
	Civil Disturbance		Levee Failure
	Dam Failures		Nuclear Attack
	Disorientation		Terrorism
L	Drowning		Urban Explosion
	Energy Emergencies	F	Utility Interruption
1 -	Fire		War and Criminal Activity

Other Comments:



Capability Assessment Survey

Jurisdiction: BELFAST TONINSHIP

Phone: 717-573 - 4237

Point of Contact Name and Title: <u>PAULA SHIVES, SEC</u> Email: be/fasttup@frintier.com

1. Planning and Regulatory Capability: Please indicate whether the following planning or regulatory tools and programs are currently in place the ability of the tool/program to result in loss reduction. Finally, please provide additional comments or explanations in the space provided. effect on hazard loss reduction (Supports, Neutral or Hinders) with the appropriate symbol and also indicate if there has been a change in particular item in place, identify the department or agency responsible for its implementation and indicate it's estimated or anticipated or under development for your jurisdiction by placing an "X" in the appropriate box, followed by the date of adoption/update. Then, for each

		Status Date			Effect on Loss Reduction:	Change Since Last Plan:	
Tool / Program	ln Place	Adopted or Updated	Develop- ment	Responsible	+ Support O Neutral - Hinder	+ Positive - Negative	Comments
EXAMPLE: Hazard Mitigation Plan	×	1/1/2006		Hazard County EMA	+	+	Interim update in 2008 revised mitigation strategy; completed one action.
Hazard Mitigation Plan	×	8/2010					
Emergency Operations Plan	×	2012					
Disaster Recovery Plan							
Evacuation Plan							
Continuity of Operations Plan							
NFIP	\succ	2-13-11					
NFIP – Community Rating System							
Floodplain Regulations (spec. NFIP Flood Damage Prevention Ordinance)							
Floodplain Management Plan							

TE DMA 2000 H

DMA 2000 Hazard Mitigation Plan – Fulton County, Pennsylvania

Capability Assessment Survey

							Other
				<u>,,,,,</u>	7-13-13	×	Storm Ready
							Firewise
							Fire Code
					2004	X	Building Code
							Farmland Preservation
							Historic Preservation Plan
							Economic Development Plan
							Capital Improvement Plan
			C				Natural Resource Protection Plan
			Planning		alaon	\times	Stormwater Management Plan / Ordinance
			Fulton Co		5/2007	X	Open Space Management Plan (or Parks/Rec or Greenways Plan)
			Futton Co Planning		i /2007	\times	Comprehensive Land Use Plan (or General, Master or Growth Mgt. Plan)
					1990	\times	Subdivision Regulations
							Zoning Regulations
Comments	Change Since Last Plan: + Positive - Negative	Effect on Loss Reduction: + Support O Neutral - Hinder	Dept./Agency Responsible	Under Develop- ment	Status Date Adopted or Updated	In Place	Tool / Program

DMA 2000 Hazard Mitigation Plan - Fulton County, Pennsylvania

لم

Ņ Administrative and Technical Capability: Please indicate whether your jurisdiction maintains the following staff members within its current provide any other comments you may have in the space provided or with attachments. personnel resources by placing an "X" in the appropriate box. Then, if YES, please identify the department or agency they work under and

ŗ.,

Staff/Personnel Resources	Yes No	o Department/Agency	Comments
Planners (with land use / land development knowledge)			
Planners or engineers (with natural and/or human caused hazards knowledge)			
Engineers or professionals trained in building and/or infrastructure construction practices	7.	Swin Dobson &	
Emergency Manager		r al cillun, +mc.	
NFIP Floodplain Administrator			
Land Surveyors			
Scientists or staff familiar with the hazards of the community			
Personnel skilled in Geographic Information Systems (GIS) and/or FEMA's HAZUS program			
Grant writers or fiscal staff to handle large/complex grants			
Staff with expertise or training in Benefit-Cost Analysis			
Other			

h

μ Fiscal Capability: Please indicate whether your jurisdiction has access to or is eligible to use the following local financial resources for agency responsible for its administration or allocation and provide any other comments you may have in the space provided or with attachments. hazard mitigation purposes (including as match funds for State of Federal mitigation grant funds). Then, identify the primary department or

Financial Resources	Yes N	No Department/Agency	Comments
Capital Improvement Programming			
Community Development Block Grants (CDBG)	×		
Special Purpose Taxes			
Gas / Electric Utility Fees			
Water / Sewer Fees	×	NEEDMORE WATER CO PRIVATE NEEDMARE WASTEWATER SYSTEM	PRIVATE
Stormwater Utility Fees			
Development Impact Fees			
General Obligation, Revenue, and/or Special Tax Bonds			
Partnering Arrangements or Intergovernmental Agreements			
Other AG SECURITY AREA	×		

DMA 2000 Hazard Mitigation Plan - Fulton County, Pennsylvania

ታ

4 Community Political Capability: Political capability in this instance is being measured by the degree to which local political leadership vulnerabilities on a scale from 0 to 5. Generally, a higher the score corresponds to a higher degree of community political capability. some opposition. Examples may include guiding development away from identified hazard areas, restricting public investments or capital building codes, floodplain management, etc.). Rate the jurisdiction's political capability to enact policies and programs that reduce hazard improvements within hazard areas, or enforcing local development standards that go beyond minimum State or Federal requirements (e.g., (including appointed boards) is willing to enact policies and programs that reduce hazard vulnerabilities in your community, even if met with

5-Very Willing	
3-Moderately Willing	
0-Unwilling to Adopt Policies/Programs	•
score: 5	

ħ

ហ Self-Assessment of Capability: Please provide an approximate measure of your jurisdiction's capability to effectively implement hazard survey. For multi-jurisdictional plans, record the results of this section into the Self-Assessment Capability Matrix in Appendix 4. degree of capability (Limited, Moderate or High) based upon best available information and the responses provided in Sections 1-5 of this mitigation strategies to reduce hazard vulnerabilities. Using the following table, please place an "X" in the box marking the most appropriate

.

		Degree of Capability	
Area	Limited	Moderate	High
Planning and Regulatory Capability	×		
Administrative and Technical Capability	×		
Fiscal Capability	×		
Community Political Capability	×		
Community Resiliency Capability			

ħ

Mitigation Strategy 5-Year Mitigation Plan Review

local mitigation planning committee on the plan update to incorporate into the update process. Purpose: To fulfill requirement that plan maintenance from previous plan has been completed and to obtain early feedback from the

pages keeping the following questions in mind: Instructions: Complete the Goal and Objective Review Worksheet and Mitigation Action Plan Review Worksheet on the next two

see if there are additional questions that need to be considered. Before completing the worksheets, the group may wish to discuss the above questions in a round robin format, using a flip chart. The questions are standard questions; however it is important to check the existing hazard mitigation plan maintenance section to

Mitigation Strategy 5-Year Mitigation Plan Review

Goal and Objective Review Worksheet

Jurisdiction: BELFAST JOWNSHIP

Phone: 717-573-4237

Email: belfasttup @fruntier.com Point of Contact Name and Title: MAULA HIVES

goal, or new goals and objectives on the last page of this exercise. feedback or to suggest modification of any of the proposed goals or objectives. You may suggest additional objectives below each Instructions: Write each goal and objective identified in the existing hazard mitigation plan. Use the comment boxes to provide

	Existing Goals and Objectives	Comments
Goal 1	Prevent hazards from impacting the community	
Objective 1 A	Work with the municipalities to create and/or update land use	
Objective 1.A	regulations (e.g., zoning, subdivision, and land development).	
Objective 1.B	Complete and/or update stormwater management plans for all the watersheds in the County.	
Objective 1.C	Address areas of roadways that are vulnerable to hazard impacts.	

Objective 2.B	Objective 2.A	Goal 2
Identify hazard areas in which property protection measures would be most effective.	Examine property protection measures and their applicability to the community.	Protect the people, property and environment in hazard areas.

<'

	Maintain the linkage between the County GIS and tax assessment records to obtain information on condition, number of stories, and	Objective 5.C
· · · · · ·	Update and maintain the County Web site with current information from all departments.	Objective 5.B
·	Continue StormReady program participation.	Objective 5.A
mitigate against hazard impacts:	Ensure that stakeholder groups have necessary information to	Goal 5
	Maintain environmental education programs that the conservation and extension offices conduct, and perhaps create new ones.	Objective 4.B
	Continue working with the Conservation District to ensure that the County's natural resources are protected.	Objective 4.A
	Protect natural resources within the hazard areas	Goal 4
	Ensure adequate water supply to fight urban and wildland fires.	Objective 3.C
	Continue to train municipal Emergency Management Coordinators on hazard protection and response.	Objective 3.B
•	Ensure adequate communications capabilities among emergency response organizations.	Objective 3.A
ommunity.	Maintain and enhance emergency services capabilities in the c	Goal 3
Comments	Existing Goals and Objectives	

,

F

c

Objective	Objective	Objective	Goal	Objective	Objective	Objective	Goal	Objective	Objective	Objective	C a
											Suggested Additional
											বাদাত্যন উত্ত্রাচ ব
											Geals and/or Objectives
											σ
											૯૭૫૫૫૯૧૫૬

لج

4

Mitigation
gation Strategy
5-Year
Mitigation
Plan Review

Mitigation Action Plan Review Worksheet

Instructions: List each mitigation action from the existing hazard mitigation plan and identify its status as "No Progress / Unknown," "In Progress / Not Yet Complete," "Continuous," "Completed," or "Discontinued." Include review comments for each action.

			Status			
Existing Mitigation Action	No Progress /	In Progress/ Not Yet	Continuous	Completed	Discontinued	Review Comments
	Unknown	Complete				
1.A.1: Conduct workshops and training for municipal officials on the benefits of land use						
regulations to protect new and existing						
structures and infrastructure.						
1.B.1: Create and maintain stormwater						
management plans for the County's watersheds.						
1.C.1: Redesign the Timber Ridge Road,						
Great Cove Road (US-522) intersection to				<		
provide adequate signt distance for mountsis				2		
1.C.2: Lower and slope the road bank at the	-					
intersection of Sipes Mill Road (SR 4001) (デ 37 4)	3790			<		
and Palmer Road (T-383) to increase				>		
1.C.3: Replace three tiles on Johnstons Drive						
with one squash tile.						
1.C.4: Construct a bridge on Creek Road (T-						
388) in Licking Creek Township over the creek fording.						
1.C.5: Replace the road tile on Back Hollow						
1.C.6: Increase visibility at the intersection of		:				
1 C 7: Increase visibility at the intersection of						
Great Cove Road (US-522) and Bethel						
Church Road.						

DMA 2000 Hazard Mitigation Plan -- Fulton County, Pennsylvania

JL J

Mitigation Strategy
Strategy
egy 5-Year N
Mitigation
ן Plan
Plan Review

			Status			
Existing Mitigation Action	No Progress / Unknown	In Progress/ Not Yet Complete	Continuous	Completed	Discontinued	Review Comments
1.C.8: Increase visibility at the intersection of State Route 643 and Spring Road.						
1.C.9: Increase visibility at the intersection of						
Stoney Break Road and Black Uak Road.						
of Buck Valley Road and Mays Chapel Road.						
2.A.1: Obtain information on existing and						
proposed new structures in the areas with						
the best property protection methods. The						
following information should be obtained:						
Lowest-floor elevation						
Number of stories						
Presence or a pasement Market and/or replacement value						
2.A.2: Obtain information for all existing and						
proposed new structures in the 1% chance						
floodplain to determine the best property						
protection methods to promote with individual						
property owners.						
2.A.3: Examine the effects of requiring						
anchor straps and improved roofing shingles						
and residences of the County.						
2.B.1: Establish a Firewise Program in the						
County, especially around the Meadow	<u> </u>					
Breezewood Park						
3.A.1: Identify and apply for funding to						
enhance the County's radio system.						
3.A.2: Identify and apply for funding to						
upgrade the County's emergency						

DMA 2000 Hazard Mitigation Plan – Fulton County, Pennsylvania

لج

ი

Mitigation
on Strategy 5-
Year I
Mitigation Pla
an Review

, , , ,

		3	Status			Review Comments
Existing Mitigation Action	No Progress / Unknown	In Progress/ Not Yet Complete	Continuous	Completed	Discontinued	
3.A.3: Identify and implement backup communications systems for emergency response organizations.						
3.B.1: Include hazard mitigation periodically						
as a topic in the Quarterly Emergency Management Coordinator Training						
session(s).	-					
3.C.1: Install dry hydrant locations along PA-						
4.A.1: Protect natural wetlands that may						
absorb floodwaters.						
4.A.2: Implement programs deemed						
4.B.1: Coordinate with the conservation and						
extension offices to provide education and						
training to emergency responders, managers and municipal officials.						
5.A.1: Recruit SkyWarn Spotters in the						
County.						
5.A.2: Encourage major employers and other						
facilities to participate in the subordinate						
5.B.1: Seek relevant input from all						
departments during the pre-impact, impact,						
and post-impact phases of an emergency.						
5.C.1: Identity and till gaps in information needed to conduct vulnerability analysis in						
hazard areas.						
5.C.2: Evaluate GIS and other software packages to find the ideal system for the						
County's use.						

The DMA 2000 Hazard Mitigation Plan – Fulton County, Pennsylvania

7

Mitigation Action Worksheet

Municipality(ies):	Action
Belfast	Cut back bank @ 278 Black Bear
Action Number:	Road
Location (address, lat/long)	278 Black Bear Rd, Needmore AA
Mitigation Technique Category	
Hazard(s) Addressed	Improve sight distance
Priority (High, Medium, Low)	Medium
Estimated Cost	Low
Potential Funding Streams	
Timeline	<u></u>
Lead Agency/Department	Penn Dept of Transportation
Support Agency(ies)/ Department(s)	
	Project Point of Contact
Name	Richard Harr
Title	Supervisor
Agency/Department	Belfast Township
Phone	717-573-4237
E-mail	bei Pasttup@ Frontier.com

Evaluation of Identified Hazards and Risk

Name: <u>RAY E. POWell</u> Title: <u>Chairman</u> Jurisdiction: <u>BETHEL TWP</u>

PART I

	How has the frequency of occurrence, magnitude of impact, and/or geographic extent changed in your community?	
Identified Hazards 2010 HMP	NC = No Change; I = Increase; D = Decrease	Additional Comments
	(Please provide an explanation for any hazards marked I or D in the "Additional Comments" column)	
Drought	NC.	
Earthquakes	NC	
Environmental Hazards	NC	
Floods, Flash Floods, and Ice Jams	NC	
Hailstorms	NC	
Severe Wind Storms	NC	
Severe Winter Storms	NC	
Subsidence and Sinkholes	NC	
Transportation Hazards	NC NC NC	
Wildfires	NC	

PART II

Other Hazards:

Do any of these hazards, not previously profiled in the County's hazard mitigation plan; have the potential to affect your municipality significantly? (If so, please check the box)

` Natural

	Avalanche/Glacier		Landslides
	Coastal Erosion	V	Lighting Strike
	Dust, Sand Storm		Pandemic and Infectious Disease
	Expansive Soils		Radon Exposure
	Extreme Temperature		Tsunami
	Hurricane, Tropical Storm, Nor'easter		Volcano
	Invasive Species		
Hun	nan-Caused		
	Building or Structure Collapse		Fixed Nuclear Facility
	Civil Disturbance		Levee Failure
	Dam Failures		Nuclear Attack
	Disorientation		Terrorism
	Drowning		Urban Explosion
	Energy Emergencies		Utility Interruption
V	Fire		War and Criminal Activity



Other Comments:



Capability Assessment Survey

Capability Assessment Survey

Jurisdiction: BEthel TWF

Phone: 717-294-6583

Email: Point of Contact Name and Title: Bethel TWP & Frontlernet. No Q iamo,

1. Planning and Regulatory Capability: Please indicate whether the following planning or regulatory tools and programs are currently in place effect on hazard loss reduction (Supports, Neutral or Hinders) with the appropriate symbol and also indicate if there has been a change in or under development for your jurisdiction by placing an "X" in the appropriate box, followed by the date of adoption/update. Then, for each the ability of the tool/program to result in loss reduction. Finally, please provide additional comments or explanations in the space provided. particular item in place, identify the department or agency responsible for its implementation and indicate it's estimated or anticipated

Tool / Program	In Place	Status Date Adopted or Updated	Under Develop- ment	Dept./Agency Responsible	Effect on Loss Reduction: + Support O Neutral - Hinder	Change Since Last Plan: + Positive - Negative	Comments
EXAMPLE: Hazard Mitigation Plan	×	1/1/2006		Hazard County EMA	+	÷	Interim update in 2008 revised mitigation strategy; completed one action.
Hazard Mitigation Plan	×	8/2010					
Emergency Operations Plan	×	2012					
Disaster Recovery Plan							
Evacuation Plan							
Continuity of Operations Plan			r.				
NEIP	×	2-18-11					
NFIP – Community Rating System							
Floodplain Regulations (spec. NFIP Flood Damage Prevention Ordinance)							
Floodplain Management Plan							_
)							·

TC DMA 2000 Ha

DMA 2000 Hazard Mitigation Plan – Fulton County, Pennsylvania

Capability Assessment Survey

Other	Storm Ready	Firewise	Fire Code	Building Code	Farmland Preservation	Historic Preservation Plan	Economic Development Plan	Capital Improvement Plan	Natural Resource Protection Plan	Stormwater Management Plan / Ordinance	Open Space Management Plan (or Parks/Rec or Greenways Plan)	Comprehensive Land Use Plan (or General, Master or Growth Mgt. Plan)	Subdivision Regulations	Zoning Regulations	Tool / Program
										\times	\times	X	×		In Place
	7-13-13									2011	5-2007	1-2007	1972		Status Date Adopted or Updated
															Under Develop- ment
															Dept./Agency Responsible
															Effect on Loss Reduction: + Support O Neutral - Hinder
															Change Since Last Plan: + Positive - Negative
															Comments

DMA 2000 Hazard Mitigation Plan – Fulton County, Pennsylvania

Ν

ħ

Ņ Administrative and Technical Capability: Please indicate whether your jurisdiction maintains the following staff members within its current provide any other comments you may have in the space provided or with attachments. personnel resources by placing an "X" in the appropriate box. Then, if YES, please identify the department or agency they work under and

			Staff with expertise or training in Benefit-Cost Analysis
		, ,	Grant writers or fiscal staff to handle large/complex grants
			Personnel skilled in Geographic Information Systems (GIS) and/or FEMA's HAZUS program
			Scientists or staff familiar with the hazards of the community
	DK Golden	\times	Land Surveyors
			NFIP Floodplain Administrator
	Wauy Kirk	×	Emergency Manager
	Keller Engineers OCIS	×	Engineers or professionals trained in building and/or infrastructure construction practices (includes building inspectors)
			Planners or engineers (with natural and/or human caused hazards knowledge)
			Planners (with land use / land development knowledge)
Comments	o Department/Agency	Yes No	Staff/Personnel Resources

ħ

Capability Assessment Survey

ω Fiscal Capability: Please indicate whether your jurisdiction has access to or is eligible to use the following local financial resources for attachments. agency responsible for its administration or allocation and provide any other comments you may have in the space provided or with hazard mitigation purposes (including as match funds for State of Federal mitigation grant funds). Then, identify the primary department or


Financial Resources	Yes	No	Department/Agency	Comments
Capital Improvement Programming		~		
Community Development Block Grants (CDBG)	7		Fulton County Comm CDBG	used for Sewer
Special Purpose Taxes				
Gas / Electric Utility Fees				
Water / Sewer Fees	5		Sewer Authority	
Stormwater Utility Fees				
Development Impact Fees				
General Obligation, Revenue, and/or Special Tax Bonds				
Partnering Arrangements or Intergovernmental Agreements				
Other				

DMA 2000 Hazard Mitigation Plan - Fulton County, Pennsylvania

ħ

4

4 Community Political Capability: Political capability in this instance is being measured by the degree to which local political leadership vulnerabilities on a scale from 0 to 5. Generally, a higher the score corresponds to a higher degree of community political capability. building codes, floodplain management, etc.). Rate the jurisdiction's political capability to enact policies and programs that reduce hazard improvements within hazard areas, or enforcing local development standards that go beyond minimum State or Federal requirements (e.g., some opposition. Examples may include guiding development away from identified hazard areas, restricting public investments or capital (including appointed boards) is willing to enact policies and programs that reduce hazard vulnerabilities in your community, even if met with



ħ

'n Self-Assessment of Capability: Please provide an approximate measure of your jurisdiction's capability to effectively implement hazard survey. For multi-jurisdictional plans, record the results of this section into the Self-Assessment Capability Matrix in Appendix 4. degree of capability (Limited, Moderate or High) based upon best available information and the responses provided in Sections 1-5 of this mitigation strategies to reduce hazard vulnerabilities. Using the following table, please place an "X" in the box marking the most appropriate

	Degree of Capability
Area	Limited High
Planning and Regulatory Capability	
Administrative and Technical Capability	
Fiscal Capability	
Community Political Capability	
Community Resiliency Capability	

ħ

Mitigation
Strategy
5-Year
Mitigation
Plan
Review

local mitigation planning committee on the plan update to incorporate into the update process. Purpose: To fulfill requirement that plan maintenance from previous plan has been completed and to obtain early feedback from the

pages keeping the following questions in mind: Instructions: Complete the Goal and Objective Review Worksheet and Mitigation Action Plan Review Worksheet on the next two

see if there are additional questions that need to be considered. Before completing the worksheets, the group may wish to discuss the above questions in a round robin format, using a flip chart. The questions are standard questions; however it is important to check the existing hazard mitigation plan maintenance section to

Ъ,

Mitigation Strategy 5-Year Mitigation Plan Review

Goal and Objective Review Worksheet

Jurisdiction: 717-294. Bethe 1 6583 120

Phone:

Email: Bethel TWP @ Point of Contact Name and Title: Fronther Net. Net A N (t) . FOUSE 1

goal, or new goals and objectives on the last page of this exercise. feedback or to suggest modification of any of the proposed goals or objectives. You may suggest additional objectives below each Instructions: Write each goal and objective identified in the existing hazard mitigation plan. Use the comment boxes to provide

	Evisting Goals and Objectives	Comments
Goal 1	Prevent hazards from impacting the community.	
Ohiective 1-A	Work with the municipalities to create and/or update land use	
Objective 1.A	regulations (e.g., zoning, subdivision, and land development).	
Objective 1.B	Complete and/or update stormwater management plans for all the watersheds in the County.	
Objective 1.C	Address areas of roadways that are vulnerable to hazard impacts.	
Goal 2	Protect the people, property, and environment in hazard areas	

Goal 2	Protect the people, property, and environment in hazard areas
Objective 2 A	Examine property protection measures and their applicability to
	the community.
	Identify hazard areas in which property protection measures
Objective 7.0	would be most effective.

ħ

Mitigation Strategy 5-Year Mitigation Plan Review

	Maintain the linkage between the County GIS and tax assessment records to obtain information on condition, number of stories, and	Objective 5.C
	Update and maintain the County Web site with current information from all departments.	Objective 5.B
	Continue StormReady program participation.	Objective 5.A
nitigate against hazard impacts	Ensure that stakeholder groups have necessary information to n	Goal:5
	Maintain environmental education programs that the conservation and extension offices conduct, and perhaps create new ones.	Objective 4.B
	Continue working with the Conservation District to ensure that the County's natural resources are protected.	Objective 4.A
	Protect natural resources within the hazard areas	Goal 4
	Ensure adequate water supply to fight urban and wildland fires.	Objective 3.C
	Continue to train municipal Emergency Management Coordinators on hazard protection and response.	Objective 3.B
	Ensure adequate communications capabilities among emergency response organizations.	Objective 3.A
mmunity:	Maintain and enhance emergency services capabilities in the co	Goal 3
Comments	Existing Goals and Objectives	

DMA 2000 Hazard Mitigation Plan – Fulton County, Pennsylvania

۲**۲**

ω

,

And the second se

Objective	Objective	Objective	Goal	Objective	Objective	Objective	Goal	Objective	Objective	Objective	Goal
											Suggested Additional Geals and/or Objectives
											Commants

۰,

DMA 2000 Hazard Mitigation Plan - Fulton County, Pennsylvania

4

Mitigatio
Mitigation Strategy 5
5-Year N
5-Year Mitigation
Plan Review

Mitigation Action Plan Review Worksheet

Instructions: List each mitigation action from the existing hazard mitigation plan and identify its status as "No Progress / Unknown," "In Progress / Not Yet Complete," "Continuous," "Completed," or "Discontinued." Include review comments for each action.

Existing Mitigation Action	No	În	Status			Review Comments
	Progress / Unknown	Progress/ Not Yet Complete	Continuous	Completed	Discontinued	
1.A.1: Conduct workshops and training for						
municipal officials on the benefits of land use						
regulations to protect new and existing	<					
structures and infrastructure.						
1.B.1: Create and maintain stormwater						
watersheds.						
1.C.1: Redesign the Timber Ridge Road,						
Great Cove Road (US-522) intersection to						
provide adequate sight distance for motorists						
turning from Timber Ridge Road.					_	
1.C.2: Lower and slope the road bank at the						
intersection of Sipes Mill Road (SR 4001)						
and Palmer Road (T-383) to increase						
visibility when entering Sipes Mill Road.			1			
1.C.3: Replace three tiles on Johnstons Drive						
With one squash life.						
388) in Licking Creek Township over the						
creek fording.						
1.C.5: Replace the road tile on Back Hollow						
Koad in Harrisonville.						
1.C.6: Increase visibility at the intersection of Great Cove Road (US-522) and Alpine Road.	5					
1.C.7: Increase visibility at the intersection of Great Cove Road (US-522) and Bethel	7					

DMA 2000 Hazard Mitigation Plan – Fulton County, Pennsylvania

F

СЛ

Mitigation Strategy
Strategy
y 5-Year l
Mitigation Plan R
) Plan
Review

Existing Mitigation Action 1.C.8: Increase visibility at the intersection of State Route 643 and Spring Road. 1.C.9: Increase visibility at the intersection of Stoney Break Road and Black Oak Road. 1.C.10: Increase visibility at the intersection of Buck Vallev Road and Mays Chapel Road.	No Progress Unknown	in Progress/ Not Yet Complete	Status Continuous	Completed	Discontinued
of Buck Valley Road and Mays Chapel Road. 2.A. 1: Obtain information on existing and proposed new structures in the areas with the highest relative vulnerability to determine the best property protection methods. The following information should be obtained: • Lowest-floor elevation • Number of stories	~				
2.A.2: Obtain information for all existing and proposed new structures in the 1% chance floodplain to determine the best property protection methods to promote with individual property owners.					
2.A.3: Examine the effects of requiring anchor straps and improved roofing shingles on new and existing manufactured homes and residences of the County.					
2.B.1: Establish a Firewise Program in the County, especially around the Meadow Grounds Lake, Cowans Gap State Park, and Breezewood Park.					
3.A.1: Identify and apply for funding to enhance the County's radio system.					
3.A.2: Identify and apply for funding to upgrade the County's emergency					

DMA 2000 Hazard Mitigation Plan – Fulton County, Pennsylvania

5

თ

Mitigation Strategy
Strategy
5-Year
Mitigation Plan Review
n Plan F
Review

			Status			
Existing Mitigation Action	No Progress / Unknown	In Progress/ Not Yet Complete	Continuous	Completed	Discontinued	Review Comments
3.A.3: Identify and implement backup communications systems for emergency						
2 B 1- Include bazard mitigation periodically						
as a topic in the Quarterly Emergency						
Management Coordinator Training						
3.C.1: Install dry hydrant locations along PA-						
655 to assist the Needmore Fire Company.						
4.A. 1: Protect natural weuditus triactinay absorb floodwaters.						
4.A.2: Implement programs deemed						
necessary by the Conservation District.						
4.B.1: Coordinate with the conservation and extension offices to provide education and						
training to emergency responders,						
5 A 1. Recruit SkyWarn Snotters in the						
County.						
5.A.2. Encourage major employers and other						
facilities to participate in the subordinate StormReady programs						
5.B.1: Seek relevant input from all						
apartments during the pre-impact, impact, and post-impact phases of an emergency.						
5.C.1: Identify and fill gaps in information						
needed to conduct vulnerability analysis in hazard areas.						
5.C.2: Evaluate GIS and other software packages to find the ideal system for the						
Coully's use.						

DMA 2000 Hazard Mitigation Plan – Fulton County, Pennsylvania

Evaluation of Identified Hazards and Risk

Name: DELMAS F BARD Title: Super Visor Jurisdiction: BRUSH CREEK TWP

PART I

Identified Hazards 2010 HMP	How has the frequency of occurrence, magnitude of impact, and/or geographic extent changed in your community? NC = No Change; I = Increase; D = Decrease (Please provide an explanation for any hazards marked I or D in the "Additional Comments" column)	Additional Comments
Drought	Ne	
Earthquakes	NC	
Environmental Hazards	NC	
Floods, Flash Floods, and Ice Jams	NC	
Hailstorms	Ne	
Severe Wind Storms	NC	
Severe Winter Storms	Ne	
Subsidence and Sinkholes	Ne	
Transportation Hazards	NC	
Wildfires	Ne	



1

PART II

Other Hazards:

Do any of these hazards, not previously profiled in the County's hazard mitigation plan; have the potential to affect your municipality significantly? (If so, please check the box)

Natural

	Avalanche/Glacier	Landslides
	Coastal Erosion	Lighting Strike
	Dust, Sand Storm	Pandemic and Infectious Disease
	Expansive Soils	Radon Exposure
	Extreme Temperature	Tsunami
	Hurricane, Tropical Storm, Nor'easter	Volcano
	Invasive Species	
Hun	nan-Caused	
	Building or Structure Collapse	Fixed Nuclear Facility
	Civil Disturbance	Levee Failure
	Dam Failures	Nuclear Attack
	Disorientation	Terrorism
	Drowning	Urban Explosion
	Energy Emergencies	Utility Interruption
_	Ø	



Other Comments:



ς,

Capability Assessment Survey

Phone: 301 667 3219 Jurisdiction: BRUCH CREEK

Point of Contact Name and Title: DELMAS F BARD

Email: dfbagd @ YAHOO, COM

1. Planning and Regulatory Capability: Please indicate whether the following planning or regulatory tools and programs are currently in place or under development for your jurisdiction by placing an "X" in the appropriate box, followed by the date of adoption/update. Then, for each effect on hazard loss reduction (Supports, Neutral or Hinders) with the appropriate symbol and also indicate if there has been a change in the ability of the tool/program to result in loss reduction. Finally, please provide additional comments or explanations in the space provided. particular item in place, identify the department or agency responsible for its implementation and indicate it's estimated or anticipated

		Status Date	Under	Dept./Agency	Effect on Loss Reduction:	Change Since Last Plan:	
Tool / Program	ln Place	or Updated	Develop- ment	Responsible	+ Support O Neutral - Hinder	+ Positive - Negative	Comments
EXAMPLE: Hazard Mitidation Plan	×	1/1/2006		Hazard County LMA	÷		Interim update in 2008 revised mitigation strategy; completed one
Unitiantian Dian		0 0010					
	. \						
Emergency Operations Plan	~	2009					
Disaster Recovery Plan							
Evacuation Plan							
Continuity of Operations Plan							
NFIP	×	2-19-11					
NFIP – Community Rating System							
Floodplain Regulations (spec. NFIP Flood Damage Prevention Ordinance)							
Floodplain Management Plan							

ק

DMA 2000 Hazard Mitigation Plan - Fulton County, Pennsylvania

		Status			Effect on Loss	Change Since	
		Date	Under	Dept./Agency	Reduction:	Last Plan:	
Tool / Program	ln .	Or	Develop-	Responsible	Sup	+ Positive	Comments
	Place	Updated	ment		0 Neutral - Hinder	- Negative	
Zoning Regulations							
Subdivision Regulations	7	2011					
Comprehensive Land Use Plan (or General, Master or Growth Mgt. Plan)	7	Joon					
Open Space Management Plan (or Parks/Rec or Greenways Plan)	\						
Stormwater Management Plan / Ordinance	¥	aoll					
Natural Resource Protection Plan					-		
Capital Improvement Plan			-				
Economic Development Plan							
Historic Preservation Plan							
Farmland Preservation	, r						
Building Code	~						
Fire Code							
Firewise							
Storm Ready	<	6-13-13					
Other							

2. Administrative and Technical Capability: Please indicate whether your jurisdiction maintains the following staff members within its current provide any other comments you may have in the space provided or with attachments. personnel resources by placing an "X" in the appropriate box. Then, if YES, please identify the department or agency they work under and

Staff/Personnel Resources	Yes	No	Department/Agency	Comments
Planners (with land use / land development knowledge)				
Planners or engineers (with natural and/or human caused hazards knowledge)		+		
Engineers or professionals trained in building and/or infrastructure construction practices (includes building inspectors)				
Emergency Manager	ľ			
NFIP Floodplain Administrator	/			
Land Surveyors	/			
Scientists or staff familiar with the hazards of the community				
Personnel skilled in Geographic Information Systems (GIS) and/or FEMIA's HAZUS program				
Grant writers or fiscal staff to handle large/complex grants	-			
Staff with expertise or training in Benefit-Cost Analysis				
Other				

ω Fiscal Capability: Please indicate whether your jurisdiction has access to or is eligible to use the following local financial resources for attachments. agency responsible for its administration or allocation and provide any other comments you may have in the space provided or with hazard mitigation purposes (including as match funds for State of Federal mitigation grant funds). Then, identify the primary department or

Financial Resources	Yes	No	Department/Agency	Comments
Capital Improvement Programming				
Community Development Block Grants (CDBG)				
Special Purpose Taxes				
Gas / Electric Utility Fees				
Water / Sewer Fees				
Stormwater Utility Fees				
Development Impact Fees				
General Obligation, Revenue, and/or Special Tax Bonds				
Partnering Arrangements or Intergovernmental Agreements				
Other				

DMA 2000 Hazard Mitigation Plan - Fulton County, Pennsylvania

ц ц

4 Community Political Capability: Political capability in this instance is being measured by the degree to which local political leadership vulnerabilities on a scale from 0 to 5. Generally, a higher the score corresponds to a higher degree of community political capability. building codes, floodplain management, etc.). Rate the jurisdiction's political capability to enact policies and programs that reduce hazard improvements within hazard areas, or enforcing local development standards that go beyond minimum State or Federal requirements (e.g., some opposition. Examples may include guiding development away from identified hazard areas, restricting public investments or capital (including appointed boards) is willing to enact policies and programs that reduce hazard vulnerabilities in your community, even if met with

5-Very Willing 3-Moderately Willing 0-Unwilling to Adopt Policies/Programs Score: 9

DMA 2000 Hazard Mitigation Plan – Fulton County, Pennsylvania

S

'n Self-Assessment of Capability: Please provide an approximate measure of your jurisdiction's capability to effectively implement hazard survey. For multi-jurisdictional plans, record the results of this section into the Self-Assessment Capability Matrix in Appendix 4. degree of capability (Limited, Moderate or High) based upon best available information and the responses provided in Sections 1-5 of this mitigation strategies to reduce hazard vulnerabilities. Using the following table, please place an "X" in the box marking the most appropriate

		Degree of Capability	
Area	Limited	Moderate	High
Planning and Regulatory Capability			
Administrative and Technical Capability			7
Fiscal Capability		*	
Community Political Capability		×	
Community Resiliency Capability			

Purpose: To fulfill requirement that plan maintenance from previous plan has been completed and to obtain early feedback from the local mitigation planning committee on the plan update to incorporate into the update process.

pages keeping the following questions in mind: Instructions: Complete the Goal and Objective Review Worksheet and Mitigation Action Plan Review Worksheet on the next two

	 Progress on actions should be noted. For each action the following questions should be answered. What is status? What progress has been made? Should action be continued in updated plan? Should action be discontinued and if so why? Has the nature or magnitude of hazard risk changed? Are current resources adequate to implement the Plan? Should additional local resources be committed to address identified hazard threats? Are there any issues that have limited the current implementation schedule? Have the implementation of identified mitigation actions resulted in expected outcomes? Have the Mitigation Planning Committee measured the effectiveness of completed hazard mitigation projects in terms of specific dollar losses avoided? Did the jurisdictions, agencies and other partners participate in the plan implementation process as proposed? Other? 		
--	---	--	--

Before completing the worksheets, the group may wish to discuss the above questions in a round robin format, using a flip chart. The questions are standard questions; however it is important to check the existing hazard mitigation plan maintenance section to see if there are additional questions that need to be considered.

Goal and Objective Review Worksheet

Jurisdiction: BRUSH CREEK TWP

Point of Contact Name and Title: DELYMAS F BARD

Phone: Instructions: Write each goal and objective identified in the existing hazard mitigation plan. Use the comment boxes to provide 301 667 3219 Email: dfbARD @ YAHOO. Com

goal, or new goals and objectives on the last page of this exercise. feedback or to suggest modification of any of the proposed goals or objectives. You may suggest additional objectives below each

	Existing Goals and Objectives	Comments
Goal 1	Prevent hazards from impacting the community.	
Ohiective 1 A	Work with the municipalities to create and/or update land use	
Objective 1.4	regulations (e.g., zoning, subdivision, and land development).	
Objective 1.B	Complete and/or update stormwater management plans for all the watersheds in the County.	
Objective 1.C	Address areas of roadways that are vulnerable to hazard impacts.	
6 <u>8</u> 3 9	Cost 2 Protect the needle property and environment in hazard areas	

Goal 2	Protect the people, property, and environment in hazard areas.	
Objective 2 A	Examine property protection measures and their applicability to	
Objective 7.4	the community.	
Objective 3 D	Identify hazard areas in which property protection measures	
onlective 7.0	would be most effective.	

	Existing Goals and Objectives	Comments
Goal 3	Maintain and enhance emergency services capabilities in the co	nmunity.
Objective 3.A	Ensure adequate communications capabilities among emergency response organizations.	
Objective 3.B	Continue to train municipal Emergency Management Coordinators on hazard protection and response.	
Objective 3.C	Ensure adequate water supply to fight urban and wildland fires.	
Goal 4	Protect natural resources within the hazard areas.	
Objective 4.A	Continue working with the Conservation District to ensure that the County's natural resources are protected.	
Objective 4.B	Maintain environmental education programs that the conservation and extension offices conduct, and perhaps create new ones.	

Goal 5 Objective 5.A	Ensure that stakeholder groups have necessary information to mitigate against hazard impacts. Continue StormReady program participation.
Objective 5.B	Update and maintain the County Web site with current information from all departments.
Objective 5.C	Maintain the linkage between the County GIS and tax assessment records to obtain information on condition, number of stories, and age of construction.

DMA 2000 Hazard Mitigation Plan – Fulton County, Pennsylvania

ω

Objective	Objective	Objective	Goal	Objective	Objective	Objective	Goal	Objective	Objective	-

Objective Goal Suggested Additional Geals and/or Objectives Comments

Mitigation
ation Strategy 5
-Year I
Mitigation I
Plan
Review

Mitigation Action Plan Review Worksheet

.,

Instructions: List each mitigation action from the existing hazard mitigation plan and identify its status as "No Progress / Unknown," "In Progress / Not Yet Complete," "Continuous," "Completed," or "Discontinued." Include review comments for each action.

			Status			
Existing Mitigation Action	No Progress	In Progress/ Not Yet	Continuous	Completed	Discontinued	Review Comments
1.A.1: Conduct workshops and training for	Unknown	Complete	「「「」」「「」」」」」」」			
municipal officials on the benefits of land use						
regulations to protect new and existing						
structures and infrastructure.						
1.B.1: Create and maintain stormwater						
management plans tor the County's watersheds.						
1.C.1: Redesign the Timber Ridge Road,						
Great Cove Road (US-522) intersection to						
provide adequate sight distance for motorists						
turning from Limber Klage Koad.						
intersection of Sibes Mill Road (SR 4001)						
and Palmer Road (T-383) to increase						
visibility when entering Sipes Mill Road.						
1.C.3: Replace three tiles on Johnstons Drive						
with one squash tile.						
1.C.4: Construct a bridge on Creek Road (T-						
388) in Licking Creek Township over the creek fording.						
1.C.5: Replace the road tile on Back Hollow						
Road in Harrisonville.						
1.C.6: Increase visibility at the intersection of Great Cove Road (US-522) and Albine Road.						
1.C.7: Increase visibility at the intersection of						
Great Cove Road (US-522) and Bethel						

DMA 2000 Hazard Mitigation Plan – Fulton County, Pennsylvania

ħ

G

Mitigation Strateg
~
5-Year N
Mitigation
Plai
ר Review

			Status			
Existing Mitigation Action	No Progress / Unknown	In Progress/ Not Yet Complete	Continuous Completed	Completed	Discontinued	Review Comments
1.C.8: Increase visibility at the intersection of State Route 643 and Spring Road.					;	
1.C.9: Increase visibility at the intersection of				:		
Stoney Break Road and Black Oak Road.						
1.C.10: Increase visibility at the intersection						
of Buck Valley Road and Mays Chapel Road.						
proposed new structures in the areas with						
the highest relative vulnerability to determine						
the best property protection methods. The						
following information should be obtained:						
Number of stories	<u>.</u>					
Presence of a basement						
Market and/or replacement value						
2.A.2: Obtain information for all existing and					<u>.</u>	
proposed new structures in the 1% chance						
floodplain to determine the best property						
protection methods to promote with individual						
property owners.						
2.A.3: Examine the effects of requiring						
anchor straps and improved roofing shingles						
and residences of the County.						
2.B.1: Establish a Firewise Program in the						
County, especially around the Meadow						
Breezewood Park.						
3.A.1: Identify and apply for funding to						
enhance the County's radio system.						
3.A.2: Identify and apply for funding to						
upgrade the County's emergency						
responders radio equipment.						

DMA 2000 Hazard Mitigation Plan – Fulton County, Pennsylvania

F

ი

			Status			
Existing Mitigation Action	No	In Progress/				Review Comments
	Unknown	Not Yet	Continuous	Completed	Discontinued	
3.A.3: Identify and implement backup		Annual				
communications systems for emergency response organizations.						
3.B.1: Include hazard mitigation periodically			:			
as a topic in the Quarterly Emergency						
session(s).						
3.C.1: Install dry hydrant locations along PA-						
4 A A Better at the Needlindle rite Collipany.						
4.A. 1: Protect natural weitands that may absorb floodwaters.						
4.A.2: Implement programs deemed						
necessary by the Conservation District.						
4.B.1: Coordinate With the conservation and						
Exterising to omorpoon to provide education and						
managers, and municipal officials.						
5.A.1: Recruit SkyWarn Spotters in the						
County.						
5.A.2: Encourage major employers and other						
facilities to participate in the subordinate						
5.B.1: Seek relevant input from all						
departments during the pre-impact, impact,						
and post-impact phases of an emergency.						
5.C.1: Identify and fill gaps in information						
hazard areas.						
5.C.2: Evaluate GIS and other software						
packages to find the ideal system for the						
Coulty a use.						

20 - 5 - 6

Mitigation Strategy 5-Year Mitigation Plan Review

DMA 2000 Hazard Mitigation Plan – Fulton County, Pennsylvania

Evaluation of Identified Hazards and Risk

۰.

Name: _	JEFFREY	CROFT	Title: _	CHAIRMAN	
Jurisdict	ion: <u>DUBL</u>	IN TOWNSHIP			

PART I

	How has the frequency of occurrence, magnitude of impact, and/or geographic extent changed in your community?	
Identified Hazards 2010 HMP	NC = No Change; I = Increase; D = Decrease	Additional Comments
	(Please provide an explanation for any hazards marked I or D in the "Additional Comments" column)	
Drought	NC	
Earthquakes	NC	
Environmental Hazards	NE D	sewer plants
Floods, Flash Floods, and Ice Jams	NC	
Hailstorms	NC	
Severe Wind Storms	NC	
Severe Winter Storms	NC	
Subsidence and Sinkholes	NC	
Transportation Hazards	NC	
Wildfires	NC	



PART II

Other Hazards:

Do any of these hazards, not previously profiled in the County's hazard mitigation plan; have the potential to affect your municipality significantly? (If so, please check the box)

Natural

	Avalanche/Glacier	Landslides
	Coastal Erosion	Lighting Strike
	Dust, Sand Storm	Pandemic and Infectious Disease
	Expansive Soils	Radon Exposure
	Extreme Temperature	Tsunami
V	• Hurricane, Tropical Storm, Nor'easter	Volcano
	Invasive Species	
Hun	nan-Caused	
	Building or Structure Collapse	Fixed Nuclear Facility
	Civil Disturbance	Levee Failure
2	Dam Failures	Nuclear Attack
	Disorientation	Terrorism
	Drowning	Urban Explosion
	Energy Emergencies	Utility Interruption
	Fire	War and Criminal Activity

Other Comments:



Jurisdiction: DUBLIN TOWNSHIP

Phone: 717 - 491 - 0676

Point of Contact Name and Title: <u>VEFFREY CROFT, CHAIRIMAIN</u> Email: <u>JCROFT IG61 ©YAHOO, COM</u>

<u>+</u> Planning and Regulatory Capability: Please indicate whether the following planning or regulatory tools and programs are currently in place the ability of the tool/program to result in loss reduction. Finally, please provide additional comments or explanations in the space provided. effect on hazard loss reduction (Supports, Neutral or Hinders) with the appropriate symbol and also indicate if there has been a change in particular item in place, identify the department or agency responsible for its implementation and indicate it's estimated or anticipated or under development for your jurisdiction by placing an "X" in the appropriate box, followed by the date of adoption/update. Then, for each

Tool / Program	n an	Status Date Adopted or	Under Develop-	Dept./Agency Responsible	Effect on Loss Reduction: + Support	Change Since Last Plan: + Positive	Comments
looi, trogram	In Place	or Updated	Develop- ment	Responsible		+ Positive - Negative	
EVANDIE. Descel Nitiontion Dian	<	1/1/2006		Hazard County	ļ.	j.	Interim update in 2008 revised mitigation
באאושורבב. המצמו מ זשוונוקמנוטהו רומה	>	7/ 1/ /1		EMA			strategy; completed one action.
Hazard Mitigation Plan	⊁	8/2010		PLANNING +			
Emergency Operations Plan	X	LIOE		Fulter CC. EMA			
Disaster Recovery Plan							
Evacuation Plan							
Continuity of Operations Plan							-
NFIP	X	2-18-11					
NFIP – Community Rating System							
Floodplain Regulations (spec. NFIP Flood Damage Prevention Ordinance)							
Floodplain Management Plan	×	2/8/2011					
					1		ـــ

NG **PL**

DMA 2000 Hazard Mitigation Plan - Fulton County, Pennsylvania

						×	Other AG SECURITY
					7-13-13	×	Storm Ready
							Firewise
							Fire Code
					2002	×	Building Code
		-					Farmland Preservation
							Historic Preservation Plan
							Economic Development Plan
							Capital Improvement Plan
							Natural Resource Protection Plan
			FULTERS CO. PLANNING		2/5/2005	×	Stormwater Management Plan / Ordinance
			FULTON CO. PLANNING		5/2007	×	Open Space Management Plan (or Parks/Rec or Greenways Plan)
			FULTEN' CO. PLANINING			×	Comprehensive Land Use Plan (or General, Master or Growth Mgt. Plan)
			TOWNSHIP		1995	×	Subdivision Regulations
			•				Zoning Regulations
Comments	+ Positive - Negative	+ Support O Neutral - Hinder	Responsible	Develop- ment	Adopted or Updated	In Place	Tool / Program
	Change Since Last Plan:	Effect on Loss Reduction:	Dept./Agency	Under	Status Date		

DMA 2000 Hazard Mitigation Plan – Fulton County, Pennsylvania

Ν

F

2 provide any other comments you may have in the space provided or with attachments. Administrative and Technical Capability: Please indicate whether your jurisdiction maintains the following staff members within its current personnel resources by placing an "X" in the appropriate box. Then, if YES, please identify the department or agency they work under and

Staff/Personnel Resources	Yes	No	Department/Agency	Comments
Planners (with land use / land development knowledge)	X		KELLER ENGINEERS INC.	
Planners or engineers (with natural and/or human caused hazards knowledge)	×		Keller Engineers inc.	
Engineers or professionals trained in building and/or infrastructure construction practices (includes building inspectors)	×		Keller Engineers inc.	
Emergency Manager	×		LISA MCCONAHY	
NFIP Floodplain Administrator	×		burshing Taup	
Land Surveyors				
Scientists or staff familiar with the hazards of the community				
Personnel skilled in Geographic Information Systems (GIS) and/or FEMA's HAZUS program				
Grant writers or fiscal staff to handle large/complex grants				
Staff with expertise or training in Benefit-Cost Analysis				
Other				

ω Fiscal Capability: Please indicate whether your jurisdiction has access to or is eligible to use the following local financial resources for attachments. agency responsible for its administration or allocation and provide any other comments you may have in the space provided or with hazard mitigation purposes (including as match funds for State of Federal mitigation grant funds). Then, identify the primary department or

Financial Resources	Yes	No	Department/Agency	Comments
Capital Improvement Programming				
Community Development Block Grants (CDBG)	×		FULTEN COUNTY KAREN HANN	
Special Purpose Taxes				
Gas / Electric Utility Fees				
Water Sewer Fees	×		WBLIN TOWNSHIP	
Stormwater Utility Fees				
Development Impact Fees				
General Obligation, Revenue, and/or Special Tax Bonds		:		
Partnering Arrangements or Intergovernmental Agreements				
Other				

4 Community Political Capability: Political capability in this instance is being measured by the degree to which local political leadership vulnerabilities on a scale from 0 to 5. Generally, a higher the score corresponds to a higher degree of community political capability. building codes, floodplain management, etc.). Rate the jurisdiction's political capability to enact policies and programs that reduce hazard improvements within hazard areas, or enforcing local development standards that go beyond minimum State or Federal requirements (e.g., some opposition. Examples may include guiding development away from identified hazard areas, restricting public investments or capital (including appointed boards) is willing to enact policies and programs that reduce hazard vulnerabilities in your community, even if met with

5-Very Willing 3-Moderately Willing 0-Unwilling to Adopt Policies/Programs Score: 5

ធ survey. For multi-jurisdictional plans, record the results of this section into the Self-Assessment Capability Matrix in Appendix 4. degree of capability (Limited, Moderate or High) based upon best available information and the responses provided in Sections 1-5 of this mitigation strategies to reduce hazard vulnerabilities. Using the following table, please place an "X" in the box marking the most appropriate Self-Assessment of Capability: Please provide an approximate measure of your jurisdiction's capability to effectively implement hazard

		Degree of Capability	
Area	Limited	Moderate	High
Planning and Regulatory Capability		×	
Administrative and Technical Capability		X	
Fiscal Capability		×	
Community Political Capability		×	
Community Resiliency Capability		\times	

井

Before completing the worksheets, the group may wish to discuss the above questions in a round robin format, using a flip chart. The questions are standard questions; however it is important to check the existing hazard mitigation plan maintenance section to see if there are additional questions that need to be considered. MA 2000 Hazard Mitigation Plan – Fulton County, Pennsylvania	 Do the goals, objectives, and actions address current and expected conditions? Go through each goal and objective to determine: Should goal be carried forward into updated plan? Should goal be changed based on current conditions in community? Should goal be discontinued and if so why? Progress on actions should be noted. For each action the following questions should be answered: What is status? What progress has been made? Should action be continued in updated plan? Should action be discontinued and if so why? Has the nature or magnitude of hazard risk changed? Are current resources adequate to implement the Plan? Should additional local resources be committed to address identified hazard threats? Have the implementation of identified mitigation actions resulted in expected outcomes? Has the Mitigation Planning Committee measured the effectiveness of completed hazard mitigation projects in terms of specific dollar losses avoided? Did the jurisdictions: agencies and other partners participate in the plan implementation process as proposed? Other? 	Mitigation Strategy 5-Year Mitigation Plan Review Purpose: To fulfill requirement that plan maintenance from previous plan has been completed and to obtain early feedback from the local mitigation planning committee on the plan update to incorporate into the update process. Instructions: Complete the Goal and Objective Review Worksheet and Mitigation Action Plan Review Worksheet on the next two pages keeping the following questions in mind:
--	---	---

·

Goal and Objective Review Worksheet

Jurisdiction: Phone: DUBLIN TOWNSHIP - 117 - 491 - 0676 Email: Point of Contact Name and Title:

JCROFT 1961 (2) YAHOO, COM LEFFREX CROFT

goal, or new goals and objectives on the last page of this exercise. feedback or to suggest modification of any of the proposed goals or objectives. You may suggest additional objectives below each Instructions: Write each goal and objective identified in the existing hazard mitigation plan. Use the comment boxes to provide

	Existing Goals and Objectives	Comments
Goalit	Goal 1 Prevent hazards from impacting the community	
Objective 1.A	Work with the municipalities to create and/or update land use regulations (e.g., zoning, subdivision, and land development).	
Objective 1.B	Complete and/or update stormwater management plans for all the watersheds in the County.	I.B. COMPLETED
Objective 1.C	Address areas of roadways that are vulnerable to hazard impacts.	2.PARK KD. FLOODING
Goal 2	Goal 2 Protect the people, property, and environment in hazard areas.	

Goal 2 Objective 2.A	Protect the people, property, and environment in hazard areas. Examine property protection measures and their applicability to the community
Objective 2.A	Examine property protection measures and their applicability to the community.
Objective 3 D	Identify hazard areas in which property protection measures
	would be most effective.

	Existing Goals and Objectives	Comments
Goal 3	Maintain and enhance emergency services capabilities in the community	mmunity.
Objective 3.A	Ensure adequate communications capabilities among emergency response organizations.	J.C. NOT SURE HOW
Objective 3.B	Continue to train municipal Emergency Management Coordinators on hazard protection and response.	SHOULD PROBABLY BE REVNOVED FROM LIST
Objective 3.C	Ensure adequate water supply to fight urban and wildland fires.	
Goal 4	Protect natural resources within the hazard areas	
Objective 4.A	Continue working with the Conservation District to ensure that the County's natural resources are protected.	
Objective 4.B	Maintain environmental education programs that the conservation and extension offices conduct, and perhaps create new ones.	
Goal 5	Ensure that stakeholder groups have necessary information to n	mitigate against hazard impacts
Objective 5.A	Continue StormReady program participation.	
Objective 5.B	Update and maintain the County Web site with current information from all departments.	
Objective 5.C	Maintain the linkage between the County GIS and tax assessment	

DMA 2000 Hazard Mitigation Plan – Fulton County, Pennsylvania

₣

ω

,

		Objective
		Objective
		Objective
		Goal
		Objective
		Objective
		Objective
		Goal
	RESEARCH CORRECTIVE ACTION TO PREVENT FLOODING OF PARK RD,	Objective
	IMPROVE THE CONDITION OF TANNERY RD, BRIDGE	Objective
		Objective
		Goal
<u>Gommens</u>	Suggested Additional Seals and/or Objectives	

₣

Mitigation
) Strategy 5
-Year
Mitigation Pla
Ľ
Review

Mitigation Action Plan Review Worksheet

į

Instructions: List each mitigation action from the existing hazard mitigation plan and identify its status as "No Progress / Unknown," "In Progress / Not Yet Complete," "Continuous," "Completed," or "Discontinued." Include review comments for each action.

			Status			
Existing Mitigation Action	No	In				Review Comments
	Progress / Unknown	Progress/ Not Yet Complete	Continuous	Completed	Discontinued	
1.A.1: Conduct workshops and training for	>					ANY TRAINING DA
regulations to protect new and existing	2					THIS TOPIC/SUBJECT
structures and infrastructure.						
1.B.1: Create and maintain stormwater			90	1		
management plans for the County's				>		
1.C.1: Redesign the Timber Ridge Road,						
Great Cove Road (US-522) intersection to						
provide adequate sight distance for motorists						
1.C.2: Lower and slope the road bank at the						
intersection of Sipes Mill Road (SR 4001)						
and Palmer Road (T-383) to increase						
visibility when entering Sipes Mill Road.						
1.C.3: Replace three tiles on Johnstons Drive with one squash file						
1.C.4: Construct a bridge on Creek Road (T-						
388) in Licking Creek Township over the						
1.C.5: Replace the road tile on Back Hollow						
1.C.6: Increase visibility at the intersection of						
1 C 7. Increase visibility at the intersection of						
Great Cove Road (US-522) and Bethel						

DMA 2000 Hazard Mitigation Plan – Fulton County, Pennsylvania

F

сл

Mitigation Strateg
Strategy
y 5-Year N
ar Mitigation Pl
n Plan F
Plan Review

			Status			
Existing Mitigation Action	No Progress / Unknown	In Progress/ Not Yet Complete	Continuous	Completed	Discontinued	Review Comments
1.C.8: Increase visibility at the intersection of State Route 643 and Spring Road.						
1.C.9: Increase visibility at the intersection of Stoney Break Road and Black Oak Road						
1.C. 10: Increase visibility at the intersection						
2.A.1: Obtain information on existing and						
proposed new structures in the areas with						
the highest relative vulnerability to determine the best property protection methods. The						
following information should be obtained:						
Lowest-floor elevation						
Presence of a basement						
Market and/or replacement value						
2.A.2: Obtain information for all existing and						
proposed new structures in the 1% chance						
protection methods to promote with individual						
property owners.						
2.A.3: Examine the effects of requiring						
on new and existing manufactured homes						
and residences of the County.						
2.B.1: Establish a Firewise Program in the						
Groundy, especially around the Meadow Grounds Lake. Cowans Gap State Park. and						
Breezewood Park.						
3.A.1: Identify and apply for funding to enhance the County's radio system.						
3.A.2: Identify and apply for funding to						
upgrade the County's emergency						

DMA 2000 Hazard Mitigation Plan – Fulton County, Pennsylvania

₣

Mitigation Strategy
5-Year Miti
gation
Plan Review

• • •

			Status			
Existing Mitigation Action	No Progress / Unknown	In Progress/ Not Yet Complete	Continuous	Completed	Discontinued	Review Comments
3.A.3: Identify and implement backup communications systems for emergency						
3.B.1: Include hazard mitigation periodically						
as a topic in the Quarterly Emergency						
Management Coordinator Training						
3.C.1: Install dry hydrant locations along PA-						
655 to assist the Needmore Fire Company.						
4.A.1: Protect natural wetlands that may						
absorb floodwaters.						
4.A.2: Implement programs deemed						
necessary by the Conservation District.						
4.B.1: Coordinate with the conservation and		_				
extension offices to provide education and						
training to emergency responders,						
managers, and municipal officials.						
5.A.1: Recruit SkyWarn Spotters in the						
County.						
5.A.2: Encourage major employers and other						
facilities to participate in the subordinate						
StormReady programs.						
5.B.1: Seek relevant input from all						
departments during the pre-impact, impact,						
and post-impact phases of an emergency.						
5.C.1: Identify and fill gaps in information						
needed to conduct vulnerability analysis in						
5.C.2: Evaluate GIS and other software						
packages to find the ideal system for the						
County's use.						

Capability Assessment Survey

Jurisdiction: Fulton County Phone: 111-485-3717

Point of Contact Name and Title: <u>Mary K. Seille, Plancie Director</u> Email: <u>Mkseville Co., Fulton. pr. us</u>

1. Planning and Regulatory Capability: Please indicate whether the following planning or regulatory tools and programs are currently in place particular item in place, identify the department or agency responsible for its implementation and indicate it's estimated or anticipated or under development for your jurisdiction by placing an "X" in the appropriate box, followed by the date of adoption/update. Then, for each the ability of the tool/program to result in loss reduction. Finally, please provide additional comments or explanations in the space provided. effect on hazard loss reduction (Supports, Neutral or Hinders) with the appropriate symbol and also indicate if there has been a change in

Tool / Program	In Place	Status Date Adopted or Updated	Under Develop- ment	Dept./Agency Responsible	Effect on Loss Reduction: + Support O Neutral Hinder	Change Since Last Plan: + Positive - Negative	Comments
EXAMPLE: Hazard Mitigation Plan	×	1/1/2006		Hazard County EMA	+	+	Interim update in 2008 revised mitigation strategy; completed one action.
Hazard Mitigation Plan	\times	8/2010		Planning EMA			
Emergency Operations Plan	\times	1/2012		Ema		+	In process of yoldshig Now.
Disaster Recovery Plan							
Evacuation Plan							
Continuity of Operations Plan	×	IIIaoIV		EMA		+	
NFIP	\times	2/18/11				+	
NFIP – Community Rating System							
Floodplain Regulations (spec. NFIP Flood Damage Prevention Ordinance)							
Floodplain Management Plan							
J							_

╞╦

DMA 2000 Hazard Mitigation Plan – Fulton County, Pennsylvania

.

		Status Date	Under	Dept./Agency	Effect on Loss Reduction:	Change Since Last Plan:	
Tool / Program	In Place	Adopted or Updated	Develop- ment	Responsible	+ Support <i>O</i> Neutral - Hinder	+ Positive - Negative	Comments
Zoning Regulations							
Subdivision Regulations							
Comprehensive Land Use Plan (or General, Master or Growth Mgt. Plan)	\times	1/2007		Planing			
Open Space Management Plan (or Parks/Rec or Greenways Plan)	\times	5/2009		Planning			In conduction w/ Planuig + Southern Alugherice Planning + Dev. Commission
Stormwater Management Plan / Ordinance	Х	2011		Planningt		+	
Natural Resource Protection Plan							
Capital Improvement Plan							
Economic Development Plan							
Historic Preservation Plan							
Farmland Preservation							
Building Code	~						
Fire Code							
Firewise				-			
Storm Ready	\times	71/13/13				+	
Other							

DMA 2000 Hazard Mitigation Plan – Fulton County, Pennsylvania

F

2 Administrative and Technical Capability: Please indicate whether your jurisdiction maintains the following staff members within its current provide any other comments you may have in the space provided or with attachments. personnel resources by placing an "X" in the appropriate box. Then, if YES, please identify the department or agency they work under and

Staff/Personnel Resources	Yes	No	Department/Agency	Comments
Planners (with land use / land development knowledge)	×		Planning Commussion	I staff person
Planners or engineers (with natural and/or human caused hazards knowledge)		×		
Engineers or professionals trained in building and/or infrastructure construction practices (includes building inspectors)		×		
Emergency Manager	\times		EMA	2 staff
NFIP Floodplain Administrator		×		
Land Surveyors		×		
Scientists or staff familiar with the hazards of the community	×		Planning & EMA	
Personnel skilled in Geographic Information Systems (GIS) and/or FEMA's HAZUS program	\times		Planning	
Grant writers or fiscal staff to handle large/complex grants	×			
Staff with expertise or training in Benefit-Cost Analysis		\times		
Other				

م

ω attachments. agency responsible for its administration or allocation and provide any other comments you may have in the space provided or with Fiscal Capability: Please indicate whether your jurisdiction has access to or is eligible to use the following local financial resources for hazard mitigation purposes (including as match funds for State of Federal mitigation grant funds). Then, identify the primary department or

Financial Resources	Yes	No	Department/Agency	Comments
Capital Improvement Programming				
Community Development Block Grants (CDBG)	\star		Planning	
Special Purpose Taxes				
Gas / Electric Utility Fees				
Water / Sewer Fees				
Stormwater Utility Fees				
Development Impact Fees				
General Obligation, Revenue, and/or Special Tax Bonds				
Partnering Arrangements or Intergovernmental Agreements				
Other				

-

ħ

4 vulnerabilities on a scale from 0 to 5. Generally, a higher the score corresponds to a higher degree of community political capability. building codes, floodplain management, etc.). Rate the jurisdiction's political capability to enact policies and programs that reduce hazard improvements within hazard areas, or enforcing local development standards that go beyond minimum State or Federal requirements (e.g., some opposition. Examples may include guiding development away from identified hazard areas, restricting public investments or capital Community Political Capability: Political capability in this instance is being measured by the degree to which local political leadership (including appointed boards) is willing to enact policies and programs that reduce hazard vulnerabilities in your community, even if met with

5-Very Willing	Î
3-Moderately Willing	
0-Unwilling to Adopt Policies/Programs	
Score:	

'n Self-Assessment of Capability: Please provide an approximate measure of your jurisdiction's capability to effectively implement hazard survey. For multi-jurisdictional plans, record the results of this section into the Self-Assessment Capability Matrix in Appendix 4. degree of capability (Limited, Moderate or High) based upon best available information and the responses provided in Sections 1-5 of this mitigation strategies to reduce hazard vulnerabilities. Using the following table, please place an "X" in the box marking the most appropriate

		Degree of Capability	
Area	Limited	Moderate	High
Planning and Regulatory Capability		×	
Administrative and Technical Capability		×	
Fiscal Capability	×		
Community Political Capability		×	
Community Resiliency Capability		×	

ħ

Filten County - completed by Right Strait + Mary & Seville
Filten County - Completed by kith strait + Mary & Seville

É

Goal and Objective Review Worksheet

Instructions: Write each goal and objective identified in the existing hazard mitigation plan. Use the comment boxes to provide feedback or to suggest modification of any of the proposed goals or objectives. You may suggest additional objectives below each goal, or new goals and objectives on the last page of this exercise.

	Existing Goals and Objectives	Comments
Goal 1	Prevent hazards from impacting the community.	
Objective 1.A	Work with the municipalities to create and/or update land use regulations (e.g., zoning, subdivision, and land development).	
Objective 1.B	Complete and/or update stormwater management plans for all thewatersheds in the County.	A Shamurater Munequinert Plan was completed in 2011.
Objective 1.C	Address areas of roadways that are vulnerable to hazard impacts.	
Goal 2	Protect the people, property, and environment in hazard areas.	

Objective 3 A	Examine property protection measures and their applicability to
	the community.
	Identify hazard areas in which property protection measures
Onlective 7.0	would be most effective.

Mitigation
ation Strategy 5
5-Year Mi
tigation I
Plan
Review

	Existing Goals and Objectives	Comments
Goal 3	Maintain and enhance emergency services capabilities in the co	ommunity.
Objective 3.A	Ensure adequate communications capabilities among emergency response organizations.	
Objective 3.B	Continue to train municipal Emergency Management Coordinators on hazard protection and response.	
Objective 3.C	Ensure adequate water supply to fight urban and wildland fires.	
Goal 4	Protect natural resources within the hazard areas.	
Objective 4.A	Continue working with the Conservation District to ensure that the County's natural resources are protected.	
Objective 4.B	Maintain environmental education programs that the conservation and extension offices conduct, and perhaps create new ones.	
Goal 5	Ensure that stakeholder groups have necessary information to mitigate against hazard impacts	mitigate against hazard impacts.
Objective 5.A	Continue StormReady program participation.	We are Storm Ready, Pernew In 2010,
Objective 5.B	Update and maintain the County Web site with current information from all departments.	
Objective 5.C	Maintain the linkage between the County GIS and tax assessment records to obtain information on condition, number of stories, and age of construction.	405

DMA 2000 Hazard Mitigation Plan – Fulton County, Pennsylvania

a

ယ

Mitigation Strategy 5-Year Mitigation Plan Review

P23	Objective	Objective	Objective	Goal	Objective	Objective	Objective	Goal
								Suggested A
								Suggested Additional Goals and/or Objectives
								and/or Objectiv
								R
								Comm
								anis



Goal Objective Objective Objective

4

)

Mitigation Strateg
~
5-Year M
litigation
Plan
Plan Review

Mitigation Action Plan Review Worksheet

Instructions: List each mitigation action from the existing hazard mitigation plan and identify its status as "No Progress / Unknown," "In Progress / Not Yet Complete," "Continuous," "Completed," or "Discontinued." Include review comments for each action.

Existing Mitigation Action No In Review Comments
\mathbf{i}
1.B.1: Create and maintain stormwater A011 - Stormwater management plans for the County's V
1.C.1: Redesign the Timber Ridge Road, Great Cove Road (US-522) intersection to
turning from Timber Ridge Road.
1.C.2: Lower and slope the road bank at the intersection of Sipes Mill Road (SR 4001)
and Palmer Road (T-383) to increase
1.C.3: Replace three tiles on Johnstons Drive
with one squash tile.
1.C.4: Construct a bridge on Creek Road (T- 388) in Licking Creek Township over the creek fording.
1.C.5: Replace the road tile on Back Hollow Road in Harrisonville.
1.C.6: Increase visibility at the intersection of Great Cove Road (US-522) and Alpine Road.
1.C.7: Increase visibility at the intersection of Great Cove Road (US-522) and Bethel Church Road.

DMA 2000 Hazard Mitigation Plan – Fulton County, Pennsylvania

5

თ

Mitigation Strategy 5-Year Mitigation Plan Review

1	/	1										
3.A.2: Identify and apply for funding to upgrade the County's emergency responders' radio equipment.	3.A.1: Identify and apply for funding to enhance the County's radio system.	2.B.1: Establish a Firewise Program in the County, especially around the Meadow Grounds Lake, Cowans Gap State Park, and Breezewood Park.	2.A.3: Examine the effects of requiring anchor straps and improved roofing shingles on new and existing manufactured homes and residences of the County.	proposed new structures in the 1% chance floodplain to determine the best property protection methods to promote with individual property owners.	Presence of a basement Market and/or replacement value A 3- Obtain information for all existing and	Lowest-floor elevation Number of stories	2.A. I. Obtain information on existing and proposed new structures in the areas with the highest relative vulnerability to determine the best property protection methods. The following information should be obtained:	1.C.10: Increase visibility at the intersection of Buck Valley Road and Mays Chapel Road.	1.C.9: Increase visibility at the intersection of Stoney Break Road and Black Oak Road.	1.C.8: Increase visibility at the intersection of State Route 643 and Spring Road.		Existing Mitigation Action
											Progress / Unknown	No
5											Progress/ Not Yet Complete	ā
											Continuous	Status
											Continuous Completed	
											Discontinued	
Liberti Red- Oracess for Funding Will Short In Near Puture.												Review Comments

DMA 2000 Hazard Mitigation Plan – Fulton County, Pennsylvania

S

4

		1	1	1						1	/	1	/			(Sport Ball	
5.C.2: Evaluate GIS and other software packages to find the ideal system for the County's use.	5.C.1: Identify and fill gaps in information needed to conduct vulnerability analysis in hazard areas.	5.B.1: Seek relevant input from all departments during the pre-impact, impact, and post-impact phases of an emergency.	5.A.2: Encourage major employers and other facilities to participate in the subordinate StormReady programs.	5.A.1: Recruit SkyWarn Spotters in the County.	training to emergency responders, managers, and municipal officials.	4.B.1: Coordinate with the conservation and	4.A.2. Implement programs deemed necessary by the Conservation District.	4.A.1: Protect natural wetlands that may absorb floodwaters.	3.C.1: Install dry hydrant locations along PA- 655 to assist the Needmore Fire Company.	Management Coordinator Training session(s).	3.B.1: Include nazard mitigation periodically as a topic in the Quarterly Emergency	response organizations.	3.A.3: Identify and implement backup communications systems for emergency			Existing Mitigation Action	
														Unknown	Progress	No	
														Complete	Progress/ Nof Yet	h	
5	<				7	١				7					Continuous		Status
				<	2										nuous Completed		
															Discontinued		
Plannis (GIS				Class given during												Review Comments	

DMA 2000 Hazard Mitigation Plan – Fulton County, Pennsylvania

7

Evaluation of Identified Hazards and Risk

Name: <u>LuAnne Keebaugh</u> Jurisdiction: <u>Licking Creek Township</u>

PART I

	How has the frequency of occurrence, magnitude of impact, and/or geographic extent changed in your community?	
Identified Hazards 2010 HMP	NC = No Change; I = Increase; D = Decrease	Additional Comments
	(Please provide an explanation for any hazards marked I or D in the "Additional Comments" column)	
Drought	NC	
Earthquakes	NC	
Environmental Hazards	NC	
Floods, Flash Floods, and Ice Jams	NC	
Hailstorms	NC	
Severe Wind Storms	I	
Severe Winter Storms	I	
Subsidence and Sinkholes	NC	
Transportation Hazards	NC	
Wildfires	NC	



PART II

Other Hazards:

Do any of these hazards, not previously profiled in the County's hazard mitigation plan; have the potential to affect your municipality significantly? (If so, please check the box)

Natural

		— ¬	
	Avalanche/Glacier		Landslides
	Coastal Erosion		Lighting Strike
	Dust, Sand Storm		Pandemic and Infectious Disease
	Expansive Soils		Radon Exposure
	Extreme Temperature		Tsunami
X	Hurricane, Tropical Storm, Nor'easter		Volcano
	Invasive Species		
Hun	nan-Caused		
	Building or Structure Collapse		Fixed Nuclear Facility
	Civil Disturbance		Levee Failure
	Dam Failures		Nuclear Attack
	Disorientation		Terrorism
	Drowning		Urban Explosion
X	Energy Emergencies	X	Utility Interruption
Ŕ	Fire		War and Criminal Activity



Other Comments:



Capability Assessment Survey

Capability Assessment Survey

Jurisdiction: Licking Creek Township

Phone: 717-8.30-3115

Point of Contact Name and Title: Lultine Keebaugh, Secretary / Treesurer Email: <u>licking creek of pfrontiernet. Net</u>

1. Planning and Regulatory Capability: Please indicate whether the following planning or regulatory tools and programs are currently in place effect on hazard loss reduction (Supports, Neutral or Hinders) with the appropriate symbol and also indicate if there has been a change in or under development for your jurisdiction by placing an "X" in the appropriate box, followed by the date of adoption/update. Then, for each the ability of the tool/program to result in loss reduction. Finally, please provide additional comments or explanations in the space provided. particular item in place, identify the department or agency responsible for its implementation and indicate it's estimated or anticipated

		Status Date			Effect on Loss Reduction:	Change Since Last Plan:	
Tool / Program	ln Place	Adopted or Updated	Develop- ment	Responsible	+ Support <i>O</i> Neutral - Hinder	+ Positive - Negative	Comments
EXAMPLE: Hazard Mitigation Plan	×	1/1/2006		Hazard County EMA	÷	+	Interim update in 2008 revised mitigation strategy; completed one
							action.
Hazard Mitigation Plan	\times	8/2010		Futor County			
Emergency Operations Plan	×^	2012		Fulton & EMA			
Disaster Recovery Plan		-					
Evacuation Plan							
Continuity of Operations Plan	\times	1/1/09		Futton Co ENA			
NFIP	\times	2-18-11					
NFIP – Community Rating System							
Floodplain Regulations (spec. NFIP Flood Damage Prevention Ordinance)	\times	1/12/11		Creek			ordinance oudopted
Floodplain Management Plan							
J							_

7

Capability Assessment Survey

ан. -

Tool / Program	In Place	Status Date Adopted or Updated	Under Develop- ment	Dept./Agency Responsible	Effect on Loss Reduction: + Support O Neutral - Hinder	Change Since Last Plan: + Positive - Negative	Comments
Zoning Regulations							
Subdivision Regulations	\times	1-12-11		Licking		+	rew or a menue
Comprehensive Land Use Plan (or General, Master or Growth Mgt. Plan)	Х	1-12-11		Licking Creek		+	New or dinance
Open Space Management Plan (or Parks/Rec or Greenways Plan)	\times	Lwe		Fulton G.			
Stormwater Management Plan /	<			Licking		٣	New ordinance
		11.61		CICCN			a a optimized
Natural Resource Protection Plan							
Capital Improvement Plan							
Economic Development Plan							
Historic Preservation Plan							
Farmland Preservation							
Building Code	\succ						
Fire Code							
Firewise							
Storm Ready	\times	7-13-13					
Other Ag Security Areas	×						

DMA 2000 Hazard Mitigation Plan – Fulton County, Pennsylvania

۲Ţ

2

2 Administrative and Technical Capability: Please indicate whether your jurisdiction maintains the following staff members within its current provide any other comments you may have in the space provided or with attachments. personnel resources by placing an "X" in the appropriate box. Then, if YES, please identify the department or agency they work under and

1

			Other
			Staff with expertise or training in Benefit-Cost Analysis
			Grant writers or fiscal staff to handle large/complex grants
			Personnel skilled in Geographic Information Systems (GIS) and/or FEMA's HAZUS program
			Scientists or staff familiar with the hazards of the community
			Land Surveyors
			NFIP Floodplain Administrator
			Emergency Manager
	Keller Engineers	\times	Engineers or professionals trained in building and/or infrastructure construction practices (includes building inspectors)
			Planners or engineers (with natural and/or human caused hazards knowledge)
			Planners (with land use / land development knowledge)
Comments	No Department/Agency	Yes N	Staff/Personnel Resources

ħ

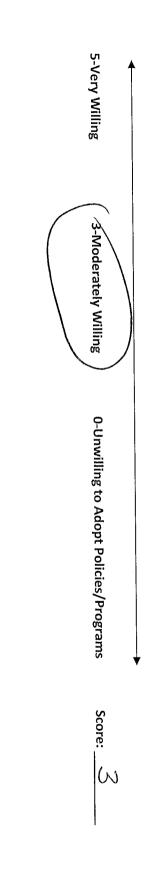
ယ္ Fiscal Capability: Please indicate whether your jurisdiction has access to or is eligible to use the following local financial resources for attachments. agency responsible for its administration or allocation and provide any other comments you may have in the space provided or with hazard mitigation purposes (including as match funds for State of Federal mitigation grant funds). Then, identify the primary department or

:

Agreements with all 3 fire Companies	\times	Other
		Partnering Arrangements or Intergovernmental Agreements
		General Obligation, Revenue, and/or Special Tax Bonds
X		Development Impact Fees
6		Stormwater Utility Fees
		Water / Sewer Fees
*		Gas / Electric Utility Fees
×		Special Purpose Taxes
Falton County Commissioners	\times	Community Development Block Grants (CDBG)
κ		Capital Improvement Programming
No Department/Agency Comments	Yes	Financial Resources

ቻ

4 Community Political Capability: Political capability in this instance is being measured by the degree to which local political leadership vulnerabilities on a scale from 0 to 5. Generally, a higher the score corresponds to a higher degree of community political capability. building codes, floodplain management, etc.). Rate the jurisdiction's political capability to enact policies and programs that reduce hazard improvements within hazard areas, or enforcing local development standards that go beyond minimum State or Federal requirements (e.g., some opposition. Examples may include guiding development away from identified hazard areas, restricting public investments or capital (including appointed boards) is willing to enact policies and programs that reduce hazard vulnerabilities in your community, even if met with



ħ

ហ Self-Assessment of Capability: Please provide an approximate measure of your jurisdiction's capability to effectively implement hazard survey. For multi-jurisdictional plans, record the results of this section into the Self-Assessment Capability Matrix in Appendix 4. degree of capability (Limited, Moderate or High) based upon best available information and the responses provided in Sections 1-5 of this mitigation strategies to reduce hazard vulnerabilities. Using the following table, please place an "X" in the box marking the most appropriate

		Degree of Capability	
Area	Limited	Moderate	High
Planning and Regulatory Capability		\times	
Administrative and Technical Capability		×	
Fiscal Capability	×		
Community Political Capability	×`		
Community Resiliency Capability	_	X	

DMA 2000 Hazard Mitigation Plan - Fulton County, Pennsylvania

တ

Mitigation Strategy 5
Strategy
5-Year
Mitigation
Plan
Review

ŝ

local mitigation planning committee on the plan update to incorporate into the update process. Purpose: To fulfill requirement that plan maintenance from previous plan has been completed and to obtain early feedback from the

pages keeping the following questions in mind: Instructions: Complete the Goal and Objective Review Worksheet and Mitigation Action Plan Review Worksheet on the next two

 Go through each goal and objective to determine: Should goal be carried forward into updated plan? Should you be changed based on current conditions in community? Should goal be discontinued and if so why? Progress on actions should be noted. For each action the following questions should be answered: What is status? What progress has been made? Should action be continued in updated plan? Should action be discontinued and if so why? Has the nature or magnitude of hazard risk changed? Are current resources adequate to implement the Plan? Should additional local resources be committed to address identified hazard threats? Are there any issues that have limited the current implementation schedule? Have the implementation of identified mitigation actions resulted in expected outcomes? Has the Mitigation Planning Committee measured the effectiveness of completed hazard mitigation projects in terms of specific dollar losses avoided? Did the jurisdictions, agencies and other partners participate in the plan implementation process as proposed? Other? 	Do the goals, objectives, and actions address current and expected conditions?
torward into updated plant, Should goal be tinued and if so why? ons should be answered: What is status? What ould action be discontinued and if so why? ard threats? le? hed outcomes? npleted hazard mitigation projects in terms of npleted hazard mitigation projects in terms of nplementation process as proposed?	itions?

see if there are additional questions that need to be considered. Before completing the worksheets, the group may wish to discuss the above questions in a round robin format, using a flip chart. The questions are standard questions; however it is important to check the existing hazard mitigation plan maintenance section to

ħ

Mitigation Strategy 5-Year Mitigation Plan Review

Goal and Objective Review Worksheet

Jurisdiction: LICKING Creek Township 717-830-3115

Phone:

Email: lickingereek ol@frontier net.net Point of Contact Name and Title: LnAnne Keeb augh, Secretary

goal, or new goals and objectives on the last page of this exercise. feedback or to suggest modification of any of the proposed goals or objectives. You may suggest additional objectives below each Instructions: Write each goal and objective identified in the existing hazard mitigation plan. Use the comment boxes to provide

	Existing Goals and Objectives	Comments
Goal (Prevent hazards from impacting the community	
Objective 1.A	Work with the municipalities to create and/or update land use regulations (e.g., zoning, subdivision, and land development).	
Objective 1.B	Complete and/or update stormwater management plans for all the watersheds in the County.	
Objective 1.C	Address areas of roadways that are vulnerable to hazard impacts.	
Goal 2	Protect the people, property, and environment in hazard areas.	

Goal 2 Objective 2.A	Protect the people, property, and environment in hazard areas. Examine property protection measures and their applicability to the community.
Objective 2.A	Examine property protection measures and their applicability to the community.
Objective 2.B	Identify hazard areas in which property protection measures would be most effective.

ħ

Mitigation Strategy 5-Year Mitigation Plan Review

	Existing Goals and Objectives	Comments
Goal 3	Maintain and enhance emergency services capabilities in the co	ommunity
Objective 3.A	Ensure adequate communications capabilities among emergency response organizations.	
Objective 3.B	Continue to train municipal Emergency Management Coordinators on hazard protection and response.	
Objective 3.C	Ensure adequate water supply to fight urban and wildland fires.	
Coal 4	Protect natural resources within the hazard areas:	
Objective 4.A	Continue working with the Conservation District to ensure that the County's natural resources are protected.	
Objective 4.B	Maintain environmental education programs that the conservation and extension offices conduct, and perhaps create new ones.	
Goal5	Ensure that stakeholder groups have necessary information to	nitigate against hazard impacts.
Objective 5.A	Continue StormReady program participation.	
Objective 5.B	Update and maintain the County Web site with current information from all departments.	
Objective 5.C	Maintain the linkage between the County GIS and tax assessment records to obtain information on condition, number of stories, and age of construction.	

DMA 2000 Hazard Mitigation Plan - Fulton County, Pennsylvania

5

ω

Mitigation Strategy
Strategy
5-Year l
Mitigation Plan Review
i Plan
Review

Objective	Objective	Goa	Objective	Objective	Objective	Goal	Objective	Objective	Objective	Goal
										Suggested Additional Goals and/or Objectives
										ojectives
_1	,							- I		Comments

DMA 2000 Hazard Mitigation Plan - Fulton County, Pennsylvania

لج

Objective

4

Mitigation Strategy
Strategy
5-Year N
Vitigation
Plan
Review

Mitigation Action Plan Review Worksheet

Instructions: List each mitigation action from the existing hazard mitigation plan and identify its status as "No Progress / Unknown," "In Progress / Not Yet Complete," "Continuous," "Completed," or "Discontinued." Include review comments for each action.

			Status			
Existing Mitigation Action	No	In				Review Comments
	Progress /	Progress/ Not Yet	Continuous	Completed	Discontinued	
	Unknown	Complete				
1.A.1: Conduct workshops and training for						
municipal officials on the benefits of land use						
regulations to protect new and existing						
structures and intrastructure.						
1.B.1: Create and maintain stormwater						
management plans for the County's						
watersheds.						
1.C.1: Redesign the Timber Ridge Road,						
Great Cove Road (US-522) intersection to						
provide adequate sight distance for motorists						
turning from Timber Ridge Road.						
1.C.2: Lower and slope the road bank at the						
intersection of Sipes Mill Road (SR 4001)						
and Palmer Road (T-383) to increase						
visibility when entering Sipes Mill Road.						
1.C.3. Replace three tiles on Johnstons Drive						
with one squash tile.						
1.C.4: Construct a bridge on Creek Road (T-	•					
388) in Licking Creek Township over the	\times					
1.C.5: Replace the road tile on Back Hollow				<		
Road in Harrisonville.						
1.C.6: Increase visibility at the intersection of						
Great Cove Road (US-522) and Alphile Road.						
1.C.7: Increase visibility at the intersection of Great Cove Road (US-522) and Bethel						
Church Road.						

DMA 2000 Hazard Mitigation Plan – Fulton County, Pennsylvania

ħ

сı

Mitigation Strategy
ų
Year Mitigation
tion Plan I
Review

			Status			
Existing Mitigation Action	No Progress /	In Progress/ Not Yet Complete	Continuous	Completed	Discontinued	Review Comments
1.C.8: Increase visibility at the intersection of						
1.C.9: Increase visibility at the intersection of						
Stoney Break Road and Black Oak Road.						
1.C.10: Increase visibility at the intersection of Buck Valley Road and Mays Chapel Road.						
2.A.1: Obtain information on existing and						
proposed new structures in the areas with						
the best property protection methods. The						
I owest-floor elevation						
Number of stories						
Presence of a basement						
2.A.2: Obtain information for all existing and						
proposed new structures in the 1% chance						
protection methods to promote with individual						
property owners.						
2.A.3: Examine the effects of requiring						
on new and existing manufactured homes						
2.B.1: Establish a Firewise Program in the						
County, especially around the Meadow						
Breezewood Park.						
3.A.1: Identify and apply for funding to enhance the County's radio system.						
3.A.2. Identify and apply for funding to						
upgrade the County's emergency responders' radio equipment.						

DMA 2000 Hazard Mitigation Plan – Fulton County, Pennsylvania

F

თ

Mitigation Strateg
Strategy
5-Year N
Mitigation
n Plan Review
eview

e r

			Status			
Existing Mitigation Action	No Progress / Unknown	In Progress/ Not Yet Complete	Continuous	Completed	Discontinued	Review Comments
3.A.3: Identify and implement backup communications systems for emergency						
3 R 1. Include hazard mitigation periodically						
as a topic in the Quarterly Emergency						
Management Coordinator Training						
3 C 1. Install day budgant locations along DA-						
655 to assist the Needmore Fire Company.						
4.A.1: Protect natural wetlands that may						
absorb floodwaters.						
4.A.2: Implement programs deemed						
necessary by the Conservation District.					Ī	
4.B.1: Coordinate with the conservation and						
extension offices to provide education and					_	
training to emergency responders,						
managers, and municipal officials.						
5.A.1: Recruit SkyWarn Spotters in the County.						
5.A.2: Encourage major employers and other						
facilities to participate in the subordinate						
StormReady programs.						
5.B.1: Seek relevant input from all					~~~~~~~~~~~~~~~~~~~~~~~~~~~~~~~~~~~~~~~	
departments during the pre-impact, impact,						
5.C.1: Identify and fill gaps in information						
needed to conduct vulnerability analysis in						
5.C.2: Evaluate GIS and other software						
packages to find the ideal system for the	<i>6</i>					
County's use.						

F

Evaluation of Identified Hazards and Risk

Name: <u>Richard L. Buterbaugh</u> Jurisdiction: <u>McConvellsburg</u> Boro

Title: $\underline{E. M. C.}$

PART I

	How has the frequency of occurrence, magnitude of impact, and/or geographic extent changed in your community?	
Identified Hazards 2010 HMP	NC = No Change; I = Increase; D = Decrease	Additional Comments
	(Please provide an explanation for any hazards marked I or D in the "Additional Comments" column)	
Drought	N.C.	
Earthquakes	N.C.	
Environmental Hazards	N.C.	
Floods, Flash Floods, and Ice Jams	N. C.	
Hailstorms	N. C.	
Severe Wind Storms	N. C.	
Severe Winter Storms	N.C.	
Subsidence and Sinkholes	N. C.	
Transportation Hazards	I	weight Limit N. 3rd bridge
Wildfires	N.C.	



PART II

Other Hazards:

Do any of these hazards, not previously profiled in the County's hazard mitigation plan; have the potential to affect your municipality significantly? (If so, please check the box)

Natural

	Avalanche/Glacier		Landslides
	Coastal Erosion		Lighting Strike
	Dust, Sand Storm		Pandemic and Infectious Disease
	Expansive Soils		Radon Exposure
	Extreme Temperature		Tsunami
Y	Hurricane, Tropical Storm, Nor'easter		Volcano
	Invasive Species		
Hun	nan-Caused		
	Building or Structure Collapse		Fixed Nuclear Facility
	Civil Disturbance		Levee Failure
	Dam Failures		Nuclear Attack
	Disorientation		Terrorism
	Drowning		Urban Explosion
	Energy Emergencies	ď	Utility Interruption
Ľ	Fire		War and Criminal Activity

Capability Assessment Survey

Capability Assessment Survey

Jurisdiction: MCCba.

Phone: 125-284

Point of Contact Name and Title: Kickod L. Bot exbo Jak

1. Planning and Regulatory Capability: Please indicate whether the following planning or regulatory tools and programs are currently in place Email:

effect on hazard loss reduction (Supports, Neutral or Hinders) with the appropriate symbol and also indicate if there has been a change in or under development for your jurisdiction by placing an "X" in the appropriate box, followed by the date of adoption/update. Then, for each the ability of the tool/program to result in loss reduction. Finally, please provide additional comments or explanations in the space provided. particular item in place, identify the department or agency responsible for its implementation and indicate it's estimated or anticipated

		Status Date	Inder		Effect on Loss Reduction:	Change Since Last Plan:	
Tool / Program	In Place	Adopted or Updated	Develop- ment	Responsible	+ Support <i>O</i> Neutral - Hinder	+ Positive - Negative	Comments
EXAMPLE: Hazard Mitigation Plan	×	1/1/2006		Hazard County EMA	+	+	Interim update in 2008 revised mitigation strategy; completed one action.
Hazard Mitigation Plan	X	8/2010					
Emergency Operations Plan	Х	2009					
Disaster Recovery Plan							
Evacuation Plan							
Continuity of Operations Plan	,						
NFIP	Х	2-18-11					
NFIP – Community Rating System							
Floodplain Regulations (spec. NFIP Flood Damage Prevention Ordinance)							
Floodplain Management Plan	×	2011					
							ـ ـ

ᆏ DMA 2000 Hazard Mitigation Plan – Fulton County, Pennsylvania

Capability
Assessment Survey

		Status Date			Effect on Loss Reduction:	Change Since Last Plan:	
Tool / Program	ln Place	Adopted or Updated	Develop- ment	Responsible	+ Support O Neutral - Hinder	+ Positive - Negative	Comments
Zoning Regulations	×	11-17-12					
Subdivision Regulations	\times	11-17-12					
Comprehensive Land Use Plan (or General, Master or Growth Mgt. Plan)	×	1/2007		Fullon Cs. Plannis			
Open Space Management Plan (or Parks/Rec or Greenways Plan)	×	Slawn		Futon Co. Planue			
Stormwater Management Plan / Ordinance	×	2011					
Natural Resource Protection Plan							
Capital Improvement Plan							
Economic Development Plan							
Historic Preservation Plan							
Farmland Preservation							
Building Code	×						
Fire Code							
Firewise							
Storm Ready	\times	7-13-13					
Other							

DMA 2000 Hazard Mitigation Plan – Fulton County, Pennsylvania

۲.

2 Administrative and Technical Capability: Please indicate whether your jurisdiction maintains the following staff members within its current provide any other comments you may have in the space provided or with attachments. personnel resources by placing an "X" in the appropriate box. Then, if YES, please identify the department or agency they work under and

Staff/Personnel Resources	Yes	No	Department/Agency	Comments
Planners (with land use / land development knowledge)		X		
Planners or engineers (with natural and/or human caused hazards knowledge)	×		Keller Ergineers	
Engineers or professionals trained in building and/or infrastructure construction practices (includes building inspectors)	\times		Killer Engineers	
Emergency Manager	X		Rick Buterburgh	
NFIP Floodplain Administrator	×			
Land Surveyors		×		
Scientists or staff familiar with the hazards of the community		×		
Personnel skilled in Geographic Information Systems (GIS) and/or FEMA's HAZUS program		×		
Grant writers or fiscal staff to handle large/complex grants		×		
Staff with expertise or training in Benefit-Cost Analysis		×		
Other				

h

ώ Fiscal Capability: Please indicate whether your jurisdiction has access to or is eligible to use the following local financial resources for attachments. agency responsible for its administration or allocation and provide any other comments you may have in the space provided or with hazard mitigation purposes (including as match funds for State of Federal mitigation grant funds). Then, identify the primary department or

Capital Improvement Programming	\times	
Community Development Block Grants (CDBG)	X	
Special Purpose Taxes	×	
Gas / Electric Utility Fees	X	
Water / Sewer Fees	X	
Stormwater Utility Fees	\mathbf{x}	
Development Impact Fees	×	
General Obligation, Revenue, and/or Special Tax Bonds	×	
Partnering Arrangements or Intergovernmental Agreements	$\boldsymbol{\times}$	
Other		

DMA 2000 Hazard Mitigation Plan - Fulton County, Pennsylvania

لم الم

4

Capability Assessment Survey

4 Community Political Capability: Political capability in this instance is being measured by the degree to which local political leadership vulnerabilities on a scale from 0 to 5. Generally, a higher the score corresponds to a higher degree of community political capability. building codes, floodplain management, etc.). Rate the jurisdiction's political capability to enact policies and programs that reduce hazard improvements within hazard areas, or enforcing local development standards that go beyond minimum State or Federal requirements (e.g., some opposition. Examples may include guiding development away from identified hazard areas, restricting public investments or capital (including appointed boards) is willing to enact policies and programs that reduce hazard vulnerabilities in your community, even if met with

5-Very Willing 3-Moderately Willing

0-Unwilling to Adopt Policies/Programs

Score: 5

DMA 2000 Hazard Mitigation Plan – Fulton County, Pennsylvania

ہ

'n Self-Assessment of Capability: Please provide an approximate measure of your jurisdiction's capability to effectively implement hazard survey. For multi-jurisdictional plans, record the results of this section into the Self-Assessment Capability Matrix in Appendix 4. degree of capability (Limited, Moderate or High) based upon best available information and the responses provided in Sections 1-5 of this mitigation strategies to reduce hazard vulnerabilities. Using the following table, please place an "X" in the box marking the most appropriate

		Degree of Capability	
Area	Limited	Moderate	High
Planning and Regulatory Capability			
Administrative and Technical Capability		X	
Fiscal Capability	\times		
Community Political Capability		\times	
Community Resiliency Capability		\times	

თ

ħ

Mitigation Strategy
5-Year N
Vitigation
Plan
Review

÷

local mitigation planning committee on the plan update to incorporate into the update process. Purpose: To fulfill requirement that plan maintenance from previous plan has been completed and to obtain early feedback from the

pages keeping the following questions in mind: Instructions: Complete the Goal and Objective Review Worksheet and Mitigation Action Plan Review Worksheet on the next two

Other?		 Are there any issues that have limited the current implementation schedule? Have the implementation of identified mitigation actions resulted in expected outcomes? 	 Are current resources adequate to implement the Plan? Should additional local resources be committed to address identified hazard threats? 	 Progress has been made? Should action be continued in updated plan? Should action be discontinued and if so why? Has the nature or magnitude of hazard risk changed? 		 Do the goals objectives, and actions address current and expected conditions? Go through each goal and objective to determine: Should goal be carried forward into updated plan? Should goal be 	
	ation Planning Committee measured the effectiveness of completed hazard mitigation projects in terms of osses avoided?	Issues that have limited the current implementation schedule? Iementation of identified mitigation actions resulted in expected outcomes?	sources adequate to implement the Plan? onal local resources be committed to address identified hazard threats?	een made? Should action be continued in updated plan? Should action be discontinued and if so why? e or magnitude of hazard risk changed?	I on current conditions in community? Should goal be discontinued and if so why? actions should be noted. For each action the following questions should be answered. What is status? What	d into u	は「「「「「」」」では、「「」」」では、「」」」では、「」」」、「」」、「」」、「」」、「」」、「」」、「」」、「」」、「」」、「

Before completing the worksheets, the group may wish to discuss the above questions in a round robin format, using a flip chart. see if there are additional questions that need to be considered. The questions are standard questions; however it is important to check the existing hazard mitigation plan maintenance section to

Mitigation Strategy 5-Year Mitigation Plan Review

Goal and Objective Review Worksheet

Jurisdiction: MCCba.

185255

Phone:

Point of Contact Name and Title: Michard L. Bob usaugh

Email:

goal, or new goals and objectives on the last page of this exercise. feedback or to suggest modification of any of the proposed goals or objectives. You may suggest additional objectives below each Instructions: Write each goal and objective identified in the existing hazard mitigation plan. Use the comment boxes to provide

	Existing Goals and Objectives	Comments
Goal 1	Prevent hazards from impacting the community	
Objective 1.A	Work with the municipalities to create and/or update land use regulations (e.g., zoning, subdivision, and land development).	
Objective 1.B	Complete and/or update stormwater management plans for all the watersheds in the County.	
Objective 1.C	Address areas of roadways that are vulnerable to hazard impacts.	

Goal 2	Protect the people, property; and environment in hazard areas.
Objective 2.A	Examine property protection measures and their applicability to
Objective 3 R	Identify hazard areas in which property protection measures
Objective 7.0	would be most effective.

ħ

i E

...

	Existing Goals and Objectives	Comments
Goal 3	vices capabilities in the c	ommunity
Objective 3.A	Ensure adequate communications capabilities among emergency response organizations.	
Objective 3.B	Continue to train municipal Emergency Management Coordinators on hazard protection and response.	
Objective 3.C	Ensure adequate water supply to fight urban and wildland fires.	
Goal 4	Protect natural resources within the hazard areas:	
Objective 4.A	Continue working with the Conservation District to ensure that the County's natural resources are protected.	
Objective 4.B	Maintain environmental education programs that the conservation and extension offices conduct, and perhaps create new ones.	
Goal 5	Ensure that stakeholder groups have necessary information to	mitigate against hazard impacts
Objective 5.A	Continue StormReady program participation.	
Objective 5.B	Update and maintain the County Web site with current information from all departments.	
Objective 5.C	Maintain the linkage between the County GIS and tax assessment records to obtain information on condition, number of stories, and age of construction.	

DMA 2000 Hazard Mitigation Plan - Fulton County, Pennsylvania

لج

1

Objective	Objective	Objective	Goal	Objective	Objective	Objective	Goal	Objective	Objective	Objective	Goal Suggested Additional Geals and/or Objectives

₣

DMA 2000 Hazard Mitigation Plan – Fulton County, Pennsylvania

4

Mitigation Action Plan Review Worksheet

Instructions: List each mitigation action from the existing hazard mitigation plan and identify its status as "No Progress / Unknown," "In Progress / Not Yet Complete," "Continuous," "Completed," or "Discontinued." Include review comments for each action.

			Status			
Existing Mitigation Action		In Progress/) ; ;) 		Review Comments
	Progress / Unknown	Progress/ Not Yet Complete	Continuous	Completed	Discontinued	
1.A.1: Conduct workshops and training for						
municipal officials on the benefits of land use						
regulations to protect new and existing					_	
structures and infrastructure.						
1.B.1: Create and maintain stormwater						
management plans for the County's						
1.C.1: Redesign the Timber Ridge Road,						
Great Cove Road (US-522) intersection to						
provide adequate sight distance for motorists						
turning from Timber Ridge Road.						
1.C.2: Lower and slope the road bank at the intersection of Sines Mill Road (SR 4001)						
illulocutori or orboo imir room (or roor)						
visibility when entering Sipes Mill Road.						
1.C.3: Replace three tiles on Johnstons Drive						
with one squash tile.						
1.C.4: Construct a bridge on Creek Road (T-						
388) in Licking Creek Township over the						
1.C.5: Replace the road tile on Back Hollow						
Road in Harrisonville						
1.C.6: Increase visibility at the intersection of Great Cove Road (IIS-522) and Alnine Road						
1.C.7: Increase visibility at the intersection of						
Great Cove Road (US-522) and Betrier Church Road.						

DMA 2000 Hazard Mitigation Plan - Fulton County, Pennsylvania

Mitigation Strateg
Strategy
5-Year N
Vitigation
Plan
Review

			Status			
Existing Mitigation Action	No Progress /	In Progress/ Not Yet Complete	Continuous	Completed	Discontinued	Review Comments
1.C.8: Increase visibility at the intersection of						
1 C 9. Increase visibility at the intersection of						
Stoney Break Road and Black Oak Road.						
1.C.10: Increase visibility at the intersection						
of Buck Valley Road and Mays Chapel Road.						
2.A.1: Obtain information on existing and						
proposed new structures in the areas with						
the highest relative vulnerability to determine						
following information should be obtained:						
 Lowest-floor elevation 						
Number of stories				-		
Presence of a basement Market and/or replacement value						
2.A.2: Obtain information for all existing and						
proposed new structures in the 1% chance						
floodplain to determine the best property						
protection methods to promote with individual						
property owners.						
2.A.3: Examine the effects of requiring						
anchor straps and improved rooting shingles			·			
and residences of the County.						
2.B.1: Establish a Firewise Program in the						
County, especially around the Meadow						
Breezewood Park.						
3.A.1: Identify and apply for funding to						
3.A.2. Identify and apply for funding to						
upgrade the County's emergency						
			1			

₣

Mitigation Strateg
<
5-Year N
Mitigation
Plan Review
riew

r ,

			Status			
Existing Mitigation Action	No	In				Review Comments
	/ /	Not Yet	Continuous Completed	Completed	Discontinued	
2 A 3. Identify and implement backlin		Complete			and the second	
communications systems for emergency						
response organizations.						
3.B.1: Include hazard mitigation periodically						
as a topic in the Quarterly Emergency						
Management Coordinator Training						
session(s).						
3.C.1: Install dry hydrant locations along PA-						
655 to assist the Needmore Fire Company.						
4.A.1: Protect natural wetlands that may						
absorb floodwaters.						
4.A.2: Implement programs deemed						
necessary by the Conservation District.						
4.B.1: Coordinate with the conservation and						
extension offices to provide education and						
training to emergency responders,						
managers, and municipal officials.						
5.A.1: Recruit SkyWarn Spotters in the						
County.						
5.A.2: Encourage major employers and other						
facilities to participate in the subordinate						
StormReady programs.						
5.B.1: Seek relevant input from all						
departments during the pre-impact, impact,						
and post-impact phases of an energency.						
5.C.1: Identify and fill gaps in information						
needed to conduct vulnerability analysis in						
hazard areas.						
5.C.2: Evaluate GIS and other software						
packages to find the ideal system for the						
County's use.						

DMA 2000 Hazard Mitigation Plan - Fulton County, Pennsylvania

F

i

Mitigation
itigation Strategy
5-Year
Mitigation I
Plan
Review

з

local mitigation planning committee on the plan update to incorporate into the update process. Purpose: To fulfill requirement that plan maintenance from previous plan has been completed and to obtain early feedback from the

pages keeping the following questions in mind: Instructions: Complete the Goal and Objective Review Worksheet and Mitigation Action Plan Review Worksheet on the next two

 Did the jurisdictions, agencies and other partners participate in the plan implementation process as proposed? Other? 	 Are there any issues that have limited the current implementation scheduler. Have the implementation of identified mitigation actions resulted in expected outcomes? Has the Mitigation Planning Committee measured the effectiveness of completed hazard mitigation projects in terms of specific dollar losses avoided? 	 Has the nature or magnitude of hazard risk changed? Are current resources adequate to implement the Plan? Should additional local resources be committed to address identified hazard threats? 	 Go through each goal and objective to determine. Should goal be carried torward into updated plan? Should goal be changed based on current conditions in community? Should goal be discontinued and if so why? Progress on actions should be noted. For each action the following questions should be answered: What is status? What progress has been made? Should action be continued in updated plan? Should action be discontinued and if so why? 	• Do the goals, objectives, and actions address current and expected conditions?

see if there are additional questions that need to be considered. Before completing the worksheets, the group may wish to discuss the above questions in a round robin format, using a flip chart. The questions are standard questions; however it is important to check the existing hazard mitigation plan maintenance section to

Ъ,

Goal and Objective Review Worksheet

.,

Jurisdiction: M_CUq.

1252580

Phone:

Point of Contact Name and Title: Michard L. Bob (rbsugh

goal, or new goals and objectives on the last page of this exercise. feedback or to suggest modification of any of the proposed goals or objectives. You may suggest additional objectives below each Instructions: Write each goal and objective identified in the existing hazard mitigation plan. Use the comment boxes to provide

	Existing Goals and Objectives	Comments
Goal1	Prevent hazards from impacting the community	
Objective 1.A	Work with the municipalities to create and/or update land use regulations (e.g., zoning, subdivision, and land development).	
Objective 1.B	Complete and/or update stormwater management plans for all the watersheds in the County.	- done
Objective 1.C	Address areas of roadways that are vulnerable to hazard impacts.	

Goal 2	Protect the people; property; and environment in hazard areas.	
Objective 2.A	Examine property protection measures and their applicability to the community.	
Objective 2.B	Identify hazard areas in which property protection measures would be most effective.	

..

	Existing Goals and Objectives	Comments
Goal 3	Maintain and enhance emergency services capabilities in the co	ommunity.
Objective 3.A	Ensure adequate communications capabilities among emergency response organizations.	
Objective 3.B	Continue to train municipal Emergency Management Coordinators on hazard protection and response.	
Objective 3.C	Ensure adequate water supply to fight urban and wildland fires.	
Goal 4	Protect natural resources within the hazard areas.	
Objective 4.A	Continue working with the Conservation District to ensure that the County's natural resources are protected.	
Objective 4.B	Maintain environmental education programs that the conservation and extension offices conduct, and perhaps create new ones.	
Goal 5	 Ensure that stakeholder groups have necessary information to 	mitigate against hazard impacts
Objective 5.A	Continue StormReady program participation.	
Objective 5.B	Update and maintain the County Web site with current information from all departments.	
Objective 5.C	Maintain the linkage between the County GIS and tax assessment records to obtain information on condition, number of stories, and age of construction.	

.

Objective	Objective	Objective	Goa	Objective	Objective	Objective	Goal	Objective	Objective	Objective	Suggested Additional Goals and/or Objedtives Goal
											Alves

₣

Mitigation Strategy
5-Year Mitigation
ion Plan Review
eview

Mitigation Action Plan Review Worksheet

Instructions: List each mitigation action from the existing hazard mitigation plan and identify its status as "No Progress / Unknown," "In Progress / Not Yet Complete," "Continuous," "Completed," or "Discontinued." Include review comments for each action.

			Status			
Existing Mitigation Action	No	In				Review Comments
	Progress / Unknown	Progress/ Not Yet Complete	Continuous Completed	Completed	Discontinued	
1.A.1: Conduct workshops and training for						
municipal officials on the benefits of land use			<			
regulations to protect new and existing			>			
structures and infrastructure.						
1.B.1: Create and maintain stormwater				<		
management plans for the County's watersheds				×		
1.C.1: Redesign the Timber Ridge Road,						
Great Cove Road (US-522) intersection to				«		
provide adequate sight distance for motorists				2		
turning from Timber Ridge Road.						
1.C.2: Lower and slope the road bank at the						
intersection of Sipes Mill Road (SR 4001)						
and Palmer Road (T-383) to increase						
visibility when entering Sipes Mill Road.						
1.C.3: Replace three tiles on Johnstons Drive						
with one squash tile.						
1.C.4: Construct a bridge on Creek Road (T-						
388) in Licking Creek Township over the						
1 C.5: Replace the road tile on Back Hollow						
Road in Harrisonville.						
1.C.6: Increase visibility at the intersection of						
Great Cove Road (US-522) and Alpine Road.						
1.C.7: Increase visibility at the intersection of Great Cove Road (US-522) and Bethel						
Church Road.						

DMA 2000 Hazard Mitigation Plan - Fulton County, Pennsylvania

5

თ

Mitigation Strateg
~
ÿ
/ 5-Year N
Mitigation
Plan
lan Review

			Status			
Existing Mitigation Action	No Progress <i>I</i> Unknown	In Progress/ Not Yet Complete	Continuous	Completed	Discontinued	Review Comments
1.C.8: Increase visibility at the intersection of						
State Koute 643 and Spring Koad.						
1.C.9: Increase visibility at the intersection of Stoney Break Road and Black Oak Road.			-			
1.C.10: Increase visibility at the intersection						
2 A 1. Obtain information on existing and						
proposed new structures in the areas with						
the highest relative vulnerability to determine						
following information should be obtained:						
Lowest-floor elevation						
Presence of a basement						
Market and/or replacement value						
2.A.2: Obtain information for all existing and						
proposed new structures in the 1% chance						
protection methods to promote with individual						
property owners.						
2.A.3: Examine the effects of requiring						
on new and existing manufactured homes						
and residences of the County.						
2.B.1: Establish a Firewise Program in the	, 7					
Grounty, especially around the meadow Grounds Lake, Cowans Gap State Park, and	\times					
Breezewood Park.						
3.A.1: Identify and apply for funding to enhance the County's radio system.						
3.A.2: Identify and apply for funding to						
upgrade the County's emergency						

₣

Mitigation Strategy
Strategy 5-Year N
Year Mitigation
tion Plan Reviev
eview

r

. . .

			Status			
Existing Mitigation Action	No	In				Review Comments
	Progress / Unknown	Progress/ Not Yet	Continuous	Completed	Discontinued	
3.A.3: Identify and implement backup						
communications systems for emergency						
3.B.1: Include hazard mitigation periodically						
as a topic in the Quarterly Emergency			<			
Management Coordinator Training session(s).			>			
3.C.1: Install dry hydrant locations along PA-						
655 to assist the Needmore Fire Company.						
4.A. 1: Protect natural wettands that may absorb floodwaters.						
4.A.2: Implement programs deemed						
necessary by the Conservation District.						
4.B.1: Coordinate with the conservation and						
extension offices to provide education and						
managers, and municipal officials.						
5.A.1: Recruit SkyWarn Spotters in the						
County.						
5.A.2: Encourage major employers and other						
StormReady programs.						
5.B.1: Seek relevant input from all						
and post-impact phases of an emergency.						
5.C.1: Identify and fill gaps in information						
heeded to conduct vulnerability analysis in hazard areas						
5.C.2: Evaluate GIS and other software						
packages to find the ideal system for the						
County's use.						

F

Evaluation of Identified Hazards and Risk

Name: Murray Romig Title: Roadmaster

PART I

	How has the frequency of occurrence, magnitude of impact, and/or geographic extent changed in your community?	
Identified Hazards 2010 HMP	NC = No Change; I = Increase; D = Decrease	Additional Comments
	(Please provide an explanation for any hazards marked I or D in the "Additional Comments" column)	
Drought	NC	
Earthquakes	NC	
Environmental Hazards	NC	
Floods, Flash Floods, and Ice Jams	NC	
Hailstorms	w c	
Severe Wind Storms	NC	
Severe Winter Storms	NC	
Subsidence and Sinkholes	NC	
Transportation Hazards	NC	
Wildfires	NC	



PART II

Other Hazards:

Do any of these hazards, not previously profiled in the County's hazard mitigation plan; have the potential to affect your municipality significantly? (If so, please check the box)

Natural

	Avalanche/Glacier	Landslides
	Coastal Erosion	Lighting Strike
	Dust, Sand Storm	Pandemic and Infectious Disease
	Expansive Soils	Radon Exposure
	Extreme Temperature	Tsunami
	Hurricane, Tropical Storm, Nor'easter	Volcano
	Invasive Species	
Hun	nan-Caused	
	Building or Structure Collapse	Fixed Nuclear Facility
	Civil Disturbance	Levee Failure
	Dam Failures	Nuclear Attack
	Disorientation	Terrorism
	Drowning	Urban Explosion
	Energy Emergencies	Utility Interruption
	Fire	War and Criminal Activity



Other Comments:



Capability Assessment Survey

Capability Assessment Survey

Jurisdiction: Phone: 814-685-3857 ay Dr

Email: Point of Contact Name and Title: Murlay Komig Koadmaster

1. Planning and Regulatory Capability: Please indicate whether the following planning or regulatory tools and programs are currently in place the ability of the tool/program to result in loss reduction. Finally, please provide additional comments or explanations in the space provided. effect on hazard loss reduction (Supports, Neutral or Hinders) with the appropriate symbol and also indicate if there has been a change in particular item in place, identify the department or agency responsible for its implementation and indicate it's estimated or anticipated or under development for your jurisdiction by placing an "X" in the appropriate box, followed by the date of adoption/update. Then, for each

Tool / Program	ln Place	Status Date Adopted or	Under Develop- ment	Dept./Agency Responsible	Effect on Loss Reduction: + Support <i>O</i> Neutral	Change Since Last Plan: + Positive - Negative	Comments
	Place	Updated	ment			- Negative	
	<	111000		Hazard County	÷	÷	Interim update in 2008 revised mitigation
EXAMPLE: Hazara Milugation Plan	>	0007 /T /T		EMA	-	-	strategy; completed one action.
Hazard Mitigation Plan	\times	8/2010		Fulton G. Planning + EMA			
Emergency Operations Plan	×	6-30-09	}	Furthen Ca. EMA			
Disaster Recovery Plan							
Evacuation Plan		, ,					
Continuity of Operations Plan							
NEIP	×	2-18-11					
NFIP – Community Rating System		-					
Floodplain Regulations (spec. NFIP Flood Damage Prevention Ordinance)							
Floodplain Management Plan							
J	1						

7

DMA 2000 Hazard Mitigation Plan – Fulton County, Pennsylvania

Capability Assessment Survey

..

the second second second second

						Other
			Fulter G. ONA	7-13-13	-1-	Storm Ready
						Firewise
						Fire Code
					7	Building Code
					\times	Farmland Preservation
						Historic Preservation Plan
						Economic Development Plan
						Capital Improvement Plan
						Natural Resource Protection Plan
			Fulton G: Plannis	2/2011	2	Stormwater Management Plan / Ordinance
			Futton Cz. Plenning	5/2007	5	Open Space Management Plan (or Parks/Rec or Greenways Plan)
			Fulton Co. Munning	boon	7	Comprehensive Land Use Plan (or General, Master or Growth Mgt. Plan)
			township	1106	7	Subdivision Regulations
						Zoning Regulations
Comments	Change Since Last Plan: + Positive - Negative	Effect on Loss Reduction: + Support O Neutral - Hinder	ler Dept./Agency lop- Responsible nt	Status Date Under Adopted Develop- or ment Updated	In Ac Place Ur	Tool / Program

DMA 2000 Hazard Mitigation Plan – Fulton County, Pennsylvania

<mark>ہر</mark>

:

Ν

Ņ Administrative and Technical Capability: Please indicate whether your jurisdiction maintains the following staff members within its current provide any other comments you may have in the space provided or with attachments. personnel resources by placing an "X" in the appropriate box. Then, if YES, please identify the department or agency they work under and

			Other
			Staff with expertise or training in Benefit-Cost Analysis
			Grant writers or fiscal staff to handle large/complex grants
			Personnel skilled in Geographic Information Systems (GIS) and/or FEMA's HAZUS program
			Scientists or staff familiar with the hazards of the community
			Land Surveyors
			NFIP Floodplain Administrator
	Lisa Mc Conahy	×	Emergency Manager
	Keller Organieur	\times	Engineers or professionals trained in building and/or infrastructure construction practices (includes building inspectors)
			Planners or engineers (with natural and/or human caused hazards knowledge)
			Planners (with land use / land development knowledge)
Comments	o Department/Agency	Yes No	Staff/Personnel Resources

Ľ

Ψ Fiscal Capability: Please indicate whether your jurisdiction has access to or is eligible to use the following local financial resources for attachments. agency responsible for its administration or allocation and provide any other comments you may have in the space provided or with hazard mitigation purposes (including as match funds for State of Federal mitigation grant funds). Then, identify the primary department or

e

Financial Resources Yes	No Department/Agency	Comments
Capital Improvement Programming	7	
Community Development Block Grants (CDBG)	7	
Special Purpose Taxes	7	
Gas / Electric Utility Fees	2	
Water / Sewer Fees	5	
Stormwater Utility Fees	7	
Development Impact Fees	7	
General Obligation, Revenue, and/or Special Tax Bonds	2	
Partnering Arrangements or Intergovernmental Agreements	7	
Other		

4 Community Political Capability: Political capability in this instance is being measured by the degree to which local political leadership vulnerabilities on a scale from 0 to 5. Generally, a higher the score corresponds to a higher degree of community political capability. building codes, floodplain management, etc.). Rate the jurisdiction's political capability to enact policies and programs that reduce hazard improvements within hazard areas, or enforcing local development standards that go beyond minimum State or Federal requirements (e.g., some opposition. Examples may include guiding development away from identified hazard areas, restricting public investments or capital (including appointed boards) is willing to enact policies and programs that reduce hazard vulnerabilities in your community, even if met with

5-Very Willing 3-Moderately Willing 0-Unwilling to Adopt Policies/Programs Score:

ы Self-Assessment of Capability: Please provide an approximate measure of your jurisdiction's capability to effectively implement hazard survey. For multi-jurisdictional plans, record the results of this section into the Self-Assessment Capability Matrix in Appendix 4. degree of capability (Limited, Moderate or High) based upon best available information and the responses provided in Sections 1-5 of this mitigation strategies to reduce hazard vulnerabilities. Using the following table, please place an "X" in the box marking the most appropriate

		Degree of Capability	
Area	Limited	Moderate	High
Planning and Regulatory Capability		×	
Administrative and Technical Capability		×	
Fiscal Capability	×		
Community Political Capability		×	
Community Resiliency Capability		×	

local mitigation planning committee on the plan update to incorporate into the update process. Purpose: To fulfill requirement that plan maintenance from previous plan has been completed and to obtain early feedback from the

pages keeping the following questions in mind: Instructions: Complete the Goal and Objective Review Worksheet and Mitigation Action Plan Review Worksheet on the next two

see if there are additional questions that need to be considered. Before completing the worksheets, the group may wish to discuss the above questions in a round robin format, using a flip chart. The questions are standard questions; however it is important to check the existing hazard mitigation plan maintenance section to

Ę

Goal and Objective Review Worksheet

hone:	urisdiction:
814-685-3857	Taular
Email:	Point of Contact Name and Title:
	Murray Romia, Rundmoster

Instructions: Write each goal and objective identified in the existing hazard mitigation plan. Use the comment boxes to provide feedback or to suggest modification of any of the proposed goals or objectives. You may suggest additional objectives below each goal, or new goals and objectives on the last page of this exercise.

	Existing Goals and Objectives	Comments
Goal 1	Prevent hazards from impacting the community	
Objective 1.A	Work with the municipalities to create and/or update land use regulations (e.g., zoning, subdivision, and land development).	
Objective 1.B	Complete and/or update stormwater management plans for all the watersheds in the County.	
Objective 1.C	Address areas of roadways that are vulnerable to hazard impacts.	
n secolar da la televisión de la constanti de la constanti da constanti da constanti de la constanti da consta		

Objective 2.B	Objective 2.A	Goal 2
Identify hazard areas in which property protection measures would be most effective.	Examine property protection measures and their applicability to the community.	Protect the people, property, and environment in hazard areas.

no charger

DMA 2000 Hazard Mitigation Plan – Fulton County, Pennsylvania

.-

	Existing Goals and Objectives
Goal 3	Maintain and enhance emergency services capabilities in the co
Objective 3.A	Ensure adequate communications capabilities among emergency response organizations.
Objective 3.B	Continue to train municipal Emergency Management Coordinators on hazard protection and response.
Objective 3.C	Ensure adequate water supply to fight urban and wildland fires.
Goal 4	Protect natural resources within the hazard areas
Objective 4.A	Continue working with the Conservation District to ensure that the County's natural resources are protected.
Objective 4.B	Maintain environmental education programs that the conservation and extension offices conduct, and perhaps create new ones.
Goal 5	Ensure that stakeholder groups have necessary information to mitigate against hazard impacts
Objective 5.A	Continue StormReady program participation.
Objective 5.B	Update and maintain the County Web site with current information from all departments.
Objective 5.C	Maintain the linkage between the County GIS and tax assessment records to obtain information on condition, number of stories, and age of construction.

DMA 2000 Hazard Mitigation Plan – Fulton County, Pennsylvania

F

ω

..

Objective	Objective	Goal	Objective	Objective	Objective	Goal	Objective	Objective	Objective	Goal
										Suggested Addit
										Suggested Additional Ceals and/or Objectives
										οιουτά Αιτοικα Αιτοικά Αιτοικα Αιτοικ
										COMINGUE

DMA 2000 Hazard Mitigation Plan – Fulton County, Pennsylvania

Objective

Mitigation
n Strategy 5-
Year I
Witigation Pl
lan
Plan Review

Mitigation Action Plan Review Worksheet

Instructions: List each mitigation action from the existing hazard mitigation plan and identify its status as "No Progress / Unknown," "In Progress / Not Yet Complete," "Continuous," "Completed," or "Discontinued." Include review comments for each action.

			Status			
Existing Mitigation Action	No Progress / Unknown	In Progress/ Not Yet Complete	Continuous	Completed	Discontinued	Review Comments
1.A.1: Conduct workshops and training for						
municipal officials on the benefits of land use						
regulations to protect new and existing						
structures and infrastructure.						
1.B.1: Create and maintain stormwater						
management plans for the County's						
1.C.1: Redesign the Timber Ridge Road,						
Great Cove Road (US-522) intersection to						
provide adequate sight distance for motorists						
turning from Timber Ridge Road.						
1.C.2: Lower and slope the road bank at the						
intersection of Sipes Mill Road (SR 4001)						
and Palmer Road (T-383) to increase						
visibility when entering Sipes Mill Road.						
1.C.3: Replace three tiles on Johnstons Drive						
with one squash tile.						
1.C.4: Construct a bridge on Creek Road (T-						
388) in Licking Creek Township over the						
1.C.5: Replace the road tile on Back Hollow						
Road in Harrisonville.						
1.C.6: Increase visibility at the intersection of Great Cove Road (US-522) and Alpine Road.						
1.C.7: Increase visibility at the intersection of Great Cove Road (US-522) and Bethel						
Church Road.						

DMA 2000 Hazard Mitigation Plan – Fulton County, Pennsylvania

сл

The second secon

			Status			
Existing Mitigation Action	No Progress / Unknown	In Progress/ Not Yet Complete	Continuous	Completed	Discontinued	Review Comments
1.C.8: Increase visibility at the intersection of						
State Route 643 and Spring Road.						
1.C.9: Increase visibility at the intersection of						
Stoney Break Road and Black Oak Road.						
of Buck Valley Road and Mays Chapel Road.						
2.A.1: Obtain information on existing and						
proposed new structures in the areas with						
the highest relative vulnerability to determine						
following information should be obtained:						
Lowest-floor elevation						
Number of stories						
 Presence of a basement Market and/or replacement value 						
2.A.2: Obtain information for all existing and						
proposed new structures in the 1% chance						
floodplain to determine the best property						
protection methods to promote with individual						
property owners.						
2.A.3: Examine the effects of requiring						
on new and existing manufactured homes	÷					
and residences of the County.						
2.B.1: Establish a Firewise Program in the						
Grounty, especially around the Meadow						
Breezewood Park.						
3.A.1: Identify and apply for funding to	-					
enhance the County's radio system.						
3.A.2: Identify and apply for funding to						
upgrade the County's emergency	÷					

DMA 2000 Hazard Mitigation Plan – Fulton County, Pennsylvania

₣

თ

Mitigation Strategy 5
Strate
5-Year l
gy 5-Year Mitigation Plan Review
Plan
Review

Existing Mitigation Action 3.A.3: Identify and implement backup communications systems for emergency response organizations. 3.B.1: Include hazard mitigation periodically	No Progress / Unknown	In Progress/ Not Yet Complete	Status Continuous	Completed	Discontinued	Review Comments
3.B.1: Include hazard mitigation periodically as a topic in the Quarterly Emergency Management Coordinator Training session(s). 3.C.1: Install dry hydrant locations along PA- 655 to assist the Needmore Fire Company						
 3.C.1: Install dry hydrant locations along PA- 655 to assist the Needmore Fire Company. 4.A.1: Protect natural wetlands that may absorb floodwaters. 						
4.A.2: Implement programs deemed necessary by the Conservation District.						
4.B.1: Coordinate with the conservation and extension offices to provide education and training to emergency responders, managers and municipal officials						
5.A.1: Recruit SkyWarn Spotters in the County. 5.A.2: Encourage major employers and other						
facilities to participate in the subordinate StormReady programs. 5.B.1: Seek relevant input from all departments during the pre-impact, impact, and post impact phases of an emergency						
5.C.1: Identify and fill gaps in information needed to conduct vulnerability analysis in hazard areas.						
5.C.2: Evaluate GIS and other software packages to find the ideal system for the County's use.						

DMA 2000 Hazard Mitigation Plan - Fulton County, Pennsylvania

لج

Evaluation of Identified Hazards and Risk

Name: <u>ERIC RECKNER</u> Title: <u>COORDINATOR</u> Jurisdiction: <u>THOMPSON TWP</u>

PART I

	How has the frequency of occurrence, magnitude of impact, and/or geographic extent changed in your community?	
Identified Hazards 2010 HMP	NC = No Change; I = Increase; D = Decrease	Additional Comments
	(Please provide an explanation for any hazards marked I or D in the "Additional Comments" column)	
Drought	N/C	
Earthquakes	NIC	
Environmental Hazards	N/C N/C	UNTIL THE PIG FARM STARTS UP.
Floods, Flash Floods, and Ice Jams	NIC	
Hailstorms	N/G	
Severe Wind Storms	N/G N/C N/C	
Severe Winter Storms	Ma	
Subsidence and Sinkholes	NIC	
Transportation Hazards	N/C	
Wildfires	N/C N/C	

PART II

Other Hazards:

Do any of these hazards, not previously profiled in the County's hazard mitigation plan; have the potential to affect your municipality significantly? (If so, please check the box)

Natural

	Avalanche/Glacier	Landslides
	Coastal Erosion	Lighting Strike
	Dust, Sand Storm	Pandemic and Infectious Disease
	Expansive Soils	Radon Exposure
	Extreme Temperature	Tsunami
	Hurricane, Tropical Storm, Nor'easter	Volcano
	Invasive Species	
Hun	nan-Caused	
ſ	Building or Structure Collapse	Fixed Nuclear Facility
	Civil Disturbance	Levee Failure
7	Dam Failures	Nuclear Attack
	Disorientation	Terrorism
	Drowning	Urban Explosion
	Energy Emergencies	Utility Interruption
9	Fire	War and Criminal Activity



Other Comments:



. 3

Capability Assessment Survey

Phone: 217/294-3923 /443-871-6770 Jurisdiction: 7HOMPSON TWP

Point of Contact Name and Title: ERIC 8. RECKNER

D Email: EBR 189 Q ADL. COM

1. Planning and Regulatory Capability: Please indicate whether the following planning or regulatory tools and programs are currently in place or under development for your jurisdiction by placing an "X" in the appropriate box, followed by the date of adoption/update. Then, for each particular item in place, identify the department or agency responsible for its implementation and indicate it's estimated or anticipated effect on hazard loss reduction (Supports, Neutral or Hinders) with the appropriate symbol and also indicate if there has been a change in the ability of the tool/program to result in loss reduction. Finally, please provide additional comments or explanations in the space provided.

		Status Date	Indor		Effect on Loss Reduction:	Change Since Last Plan:	
Tool / Program	ln Place	Adopted or Updated	Develop- ment	Dept./Agency Responsible	+ Support Ø Neutral - Hinder	+ Positive - Negative	Comments
A MANAGET C. DU DURCH RELIGING THURSDAY	30	1.1.2010.		Tructor Contray X 660	H H	-	Interim update in 2008 reviewt mutgarion strategy: completed one action
Hazard Mitigation Plan	×	l l		FULTON CO EMA			
Emergency Operations Plan	×			1			
Disaster Recovery Plan	×			1			
Evacuation Plan	\mathbf{x}			,			
Continuity of Operations Plan	x			"			
NFIP	×			:			
NFIP – Community Rating System							
Floodplain Regulations (spec. NFIP				THOMPSON			
Flood Damage Prevention Ordinance)	×	2011		TWP			
Floodplain Management Plan	×	1600		IJ			

DMA 2000 Hazard Mitigation Plan – Fulton County, Pennsylvania

Capability Assessment Survey

ŝ

Tool / Program	ln Place	Status Date Adopted or Updated	Under Develop- ment	Dept./Agency Responsible	Effect on Loss Reduction: + Support O Neutral - Hinder	Change Since Last Plan: + Positive - Negative	Comments
Zoning Regulations	×			FULTON CO.		8 - 14 4 4 4	
Subdivision Regulations	×	goot		LIVORDSON TWP			
Comprehensive Land Use Plan (or General, Master or Growth Mgt. Plan)	×	1100		THOMP SOW			
Open Space Management Plan (or Parks/Rec or Greenways Plan)	×	2011		THIN PSON			
Stormwater Management Plan / Ordinance	×	2011		Los Most			
Natural Resource Protection Plan	×			FULTON CO.			
Capital Improvement Plan	X			FUCTON CO.			
Economic Development Plan	×			FULTON CO.			
Historic Preservation Plan	X			FUCTON CO.	μ <u></u>		
Farmland Preservation	×			FOCTON CO.			
Building Code	×			5747E 500E			
Fire Code	×			STATE CODE			
Firewise							
Storm Ready	\times						
Other							

TE DMA 2000 Hazard Mitigation Plan – Fulton County, Pennsylvania

Administrative and Technical Capability: Please indicate whether your jurisdiction maintains the following staff members within its current personnel resources by placing an "X" in the appropriate box. Then, if YES, please identify the department or agency they work under and provide any other comments you may have in the space provided or with attachments. 2

9 20

Staff/Personnel Resources	Yes	No	Department/Agency	Comments
Planners (with land use / land development knowledge)	×			CONTRACT & TWP.
Planners or engineers (with natural and/or human caused hazards knowledge)	×			~~~~~~~~~~~~~~~~~~~~~~~~~~~~~~~~~~~~~~~
Engineers or professionals trained in building and/or infrastructure construction practices (includes building inspectors)	×		Еистон со.	
Emergency Manager	×		FULTON CO.	
NFIP Floodplain Administrator	\times		forrow co	
Land Surveyors	×			CONTRACT & TWP
Scientists or staff familiar with the hazards of the community	×		FUCTON CO.	
Personnel skilled in Geographic Information Systems (GIS) and/or FEMA's HAZUS program				
Grant writers or fiscal staff to handle large/complex grants	×		FULTON CO.	
Staff with expertise or training in Benefit-Cost Analysis	X		FUCTON CO.	
Other				

e

Capability Assessment Survey

Fiscal Capability: Please indicate whether your jurisdiction has access to or is eligible to use the following local financial resources for hazard mitigation purposes (including as match funds for State of Federal mitigation grant funds). Then, identify the primary department or agency responsible for its administration or allocation and provide any other comments you may have in the space provided or with attachments. m

Financial Resources	Yes	No	Department/Agency	Comments
Capital Improvement Programming				
Community Development Block Grants (CDBG)				
Special Purpose Taxes		×		
Gas / Electric Utility Fees		×		
Water / Sewer Fees		×		
Stormwater Utility Fees		×		
Development Impact Fees	×			5.
General Obligation, Revenue, and/or Special Tax Bonds	×			
Partnering Arrangements or Intergovernmental Agreements	×			
Other				

ť

Community Political Capability: Political capability in this instance is being measured by the degree to which local political leadership (including appointed boards) is willing to enact policies and programs that reduce hazard vulnerabilities in your community, even if met with some opposition. Examples may include guiding development away from identified hazard areas, restricting public investments or capital improvements within hazard areas, or enforcing local development standards that go beyond minimum State or Federal requirements (e.g., building codes, floodplain management, etc.). Rate the jurisdiction's political capability to enact policies and programs that reduce hazard vulnerabilities on a scale from 0 to 5. Generally, a higher the score corresponds to a higher degree of community political capability. 4

Score:	
0-Unwilling to Adopt Policies/Programs	
3-Moderately Willing	
5-Very Willing	

Capability Assessment Survey

mitigation strategies to reduce hazard vulnerabilities. Using the following table, please place an "X" in the box marking the most appropriate Self-Assessment of Capability: Please provide an approximate measure of your jurisdiction's capability to effectively implement hazard degree of capability (Limited, Moderate or High) based upon best available information and the responses provided in Sections 1-5 of this survey. For multi-jurisdictional plans, record the results of this section into the Self-Assessment Capability Matrix in Appendix 4. ഗ

Acce		Degree of Capability	
HEG	Limited	Moderate	High
Planning and Regulatory Capability	1		×
Administrative and Technical Capability			×
Fiscal Capability			×
Community Political Capability			×
Community Resiliency Capability			×

Ľ

THOMPSON TUP. CRIC B. RECKNER

local mitigation planning committee on the plan update to incorporate into the update process. Purpose: To fulfill requirement that plan maintenance from previous plan has been completed and to obtain early feedback from the

pages keeping the following questions in mind: Instructions: Complete the Goal and Objective Review Worksheet and Mitigation Action Plan Review Worksheet on the next two

Do the goals, objectives, and actions address current and expected conditions?

Go through each goal and objective to determine: Should goal be carried forward into updated plan? Should goal be

changed based on current conditions in community? Should goal be discontinued and if so why?

progress has been made? Should action be continued in updated plan? Should action be discontinued and if so why? • Progress on actions should be noted. For each action the following questions should be answered: What is status? What

Has the nature or magnitude of hazard risk changed?

• Are current resources adequate to implement the Plan?

Should additional local resources be committed to address identified hazard threats?

Are there any issues that have limited the current implementation schedule?

Have the implementation of identified mitigation actions resulted in expected outcomes?

Has the Mitigation Planning Committee measured the effectiveness of completed hazard mitigation projects in terms of

specific dollar losses avoided?

Did the jurisdictions, agencies and other partners participate in the plan implementation process as proposed?

Other?

see if there are additional questions that need to be considered. Before completing the worksheets, the group may wish to discuss the above questions in a round robin format, using a flip chart. The questions are standard questions; however it is important to check the existing hazard mitigation plan maintenance section to

Goal and Objective Review Worksheet

feedback or to suggest modification of any of the proposed goals or objectives. You may suggest additional objectives below each goal, or new goals and objectives on the last page of this exercise. Instructions: Write each goal and objective identified in the existing hazard mitigation plan. Use the comment boxes to provide

	Existing Goals and Objectives Comments
Goal 1	Prevent hazards from impacting the community.
Objective 1.A	Work with the municipalities to create and/or update land use regulations (e.g., zoning, subdivision, and land development).
Objective 1.B	Complete and/or update stormwater management plans for all the watersheds in the County.
Objective 1.C	Address areas of roadways that are vulnerable to hazard impacts.
Goal 2	Protect the people, property, and environment in hazard areas.

Goal 2	Protect the people, property, and environment in hazard areas.
Objective 2.A	Examine property protection measures and their applicability to the community.
Objective 2.B	Identify hazard areas in which property protection measures would be most effective.

Mitigation Strategy 5-Year Mitigation Plan Review

Goal 3	Maintain and enhance emergency services capabilities in the community	nmunity.
Objective 3.A	Ensure adequate communications capabilities among emergency response organizations.	
Objective 3.B	Continue to train municipal Emergency Management Coordinators on hazard protection and response.	
Objective 3.C	Ensure adequate water supply to fight urban and wildland fires.	
Gnal 4	Protect natural resources within the hazard areas.	
Objective 4.A	Continue working with the Conservation District to ensure that the County's natural resources are protected.	
Objective 4.B	Maintain environmental education programs that the conservation and extension offices conduct, and perhaps create new ones.	
Goal 5	Ensure that stakeholder groups have necessary information to n	mitigate against hazard impacts.
Objective 5.A	Continue StormReady program participation.	
Objective 5.B	Update and maintain the County Web site with current information from all departments.	
Objective 5.C	Maintain the linkage between the County GIS and tax assessment records to obtain information on condition, number of stories, and age of construction.	

DMA 2000 Hazard Mitigation Plan - Fulton County, Pennsylvania

لج

ω

Mitigation Strategy
5-Yeal
Mitigation
Plan
Review

Objective	Objective	Objective	Goal	Objective	Objective	Objective	Goal	Objective	Objective	Objective	Goal	
												Suggested Addit
												Suggested Additional Goals and/or Objectives
												Objectives
												, Co
												Comments
	10 10 10 10 10 10 10 10 10 10 10 10 10 1											

DMA 2000 Hazard Mitigation Plan - Fulton County, Pennsylvania

F

4

Mitigation Strateg
ų Σ
Year Mi
Mitigation
Plan
Review

Mitigation Action Plan Review Worksheet

Instructions: List each mitigation action from the existing hazard mitigation plan and identify its status as "No Progress / Unknown," "In Progress / Not Yet Complete," "Continuous," "Completed," or "Discontinued." Include review comments for each action.

			Status			
Existing Mitigation Action	No Progress / Unknown	In Progress/ Not Yet Complete	Continuous	Completed	Discontinued	Review Comments
1.A.1: Conduct workshops and training for						
municipal officials on the benefits of land use			`\			
regulations to protect new and existing			,			
structures and infrastructure.						
1.B.1: Create and maintain stormwater			•			
management plans for the County's			٦			
watersheds.						
1.C.1: Redesign the Timber Ridge Road,	· · · · · ·					
Great Cove Road (US-522) intersection to			i	5		
provide adequate sight distance for motorists				1		
turning from Timber Ridge Road.						
1.C.2: Lower and slope the road bank at the						
intersection of Sipes Mill Road (SR 4001)	Ň					
and Palmer Road (T-383) to increase	9					
visibility when entering Sipes Mill Road.						
1.C.3: Replace three tiles on Johnstons Drive						
with one squash tile.	7					
1.C.4: Construct a bridge on Creek Road (T-						
388) in Licking Creek Township over the	7					
creek fording.						
1.C.5: Replace the road tile on Back Hollow	7					
Road in Harrisonville.						
1.C.6: Increase visibility at the intersection of	(
Great Cove Road (US-SZZ) and Alphile Road.						
1.C.7: Increase visibility at the intersection of						
Church Boad	7					

DMA 2000 Hazard Mitigation Plan - Fulton County, Pennsylvania

لم

сл

Mitigation Strateg
Strategy
gy 5-Year N
Vitigation
Plan
ו Plan Review

			Status			
Existing Mitigation Action	No Progress / Unknown	In Progress/ Not Yet Complete	Continuous Completed	Completed	Discontinued	Review Comments
1.C.8: Increase visibility at the intersection of State Route 643 and Spring Road.	Ś					
1.C.9: Increase visibility at the intersection of Stoney Break Road and Black Oak Road.	5					
1.C.10: Increase visibility at the intersection of Buck Valley Road and Mays Chapel Road.	5					
2.A.1: Obtain information on existing and proposed new structures in the areas with			5			
the highest relative vulnerability to determine the best property protection methods. The						
following information should be obtained:						
Lowest-floor elevation Number of stories						
 Presence of a basement Market and/or replacement value 						
2.A.2: Obtain information for all existing and						
proposed new structures in the 1% chance			(
protection methods to promote with individual			-			
property owners.						
2.A.3: Examine the effects of requiring			`			
on new and existing manufactured homes			5			
and residences of the County.						
2.B.1: Establish a Firewise Program in the			1			
County, especially around the Meadow Grounds Lake. Cowans Gap State Park, and			(
Breezewood Park.						
3.A.1: Identify and apply for funding to enhance the County's radio system.			<			
3.A.2: Identify and apply for funding to	``					
upgrade the County's emergency	7					

DMA 2000 Hazard Mitigation Plan – Fulton County, Pennsylvania

ი

			Status			
Existing Mitigation Action	No Progress / Unknown	In Progress/ Not Yet Complete	Continuous	Completed	Discontinued	Review Comments
3.A.3: Identify and implement backup communications systems for emergency			1			
response organizations.						
3.B.1: Include hazard mitigation periodically			•			
As a topic in the Quarterly Emergency			5			
session(s).						
3.C.1: Install dry hydrant locations along PA-	5	.				
4.A.1: Protect natural wetlands that may	`\					
absorb floodwaters.	•					
4.A.2: Implement programs deemed			1			
A D 4. Coordinate with the concentration and						
extension offices to provide education and			?			
training to emergency responders,						
managers, and municipal officials.						
5.A.1: Hecruit Skywarn Spotters in the			1			
5.A.2: Encourage major employers and other						
facilities to participate in the subordinate			2			
StormReady programs.						
5.B.1: Seek relevant input from all			\			
departments during the pre-impact, impact,			1			
5 C 1. Identify and fill caps in information						
needed to conduct vulnerability analysis in			(
hazard areas.						
5.C.2: Evaluate GIS and other software						
packages to find the ideal system for the			7			
County's use.						

DMA 2000 Hazard Mitigation Plan - Fulton County, Pennsylvania

لج

7

Evaluation of Identified Hazards and Risk

Name: Marcie Mellott _____ Title: Secretary____ _____ Jurisdiction: <u>Todd</u>

PART I

	How has the frequency of occurrence, magnitude of impact, and/or geographic extent changed in your community?	
Identified Hazards 2010 HMP	NC = No Change; I = Increase; D = Decrease	Additional Comments
	(Please provide an explanation for any hazards marked I or D in the "Additional Comments" column)	
Drought	NC	
Earthquakes	I	
Environmental Hazards	NC	
Floods, Flash Floods, and Ice Jams	NC	
Hailstorms	NC	
Severe Wind Storms	NC	
Severe Winter Storms	NC	
Subsidence and Sinkholes	NC	
Transportation Hazards	NC	
Wildfires	NC	



PART II

Other Hazards:

Do any of these hazards, not previously profiled in the County's hazard mitigation plan; have the potential to affect your municipality significantly? (If so, please check the box)

Natural

	Avalanche/Glacier	Landslides
	Coastal Erosion	Lighting Strike
	Dust, Sand Storm	Pandemic and Infectious Disease
	Expansive Soils	Radon Exposure
□,	Extreme Temperature	Tsunami
	Hurricane, Tropical Storm, Nor'easter	Volcano
	Invasive Species	
Hun	nan-Caused	
	Building or Structure Collapse	Fixed Nuclear Facility
	Civil Disturbance	Levee Failure
	Dam Failures	Nuclear Attack
	Disorientation	Terrorism
	Drowning	Urban Explosion
	Energy Emergencies	Utility Interruption
	Fire	War and Criminal Activity

Other Comments:

.



Capability Assessment Survey

Capability Assessment Survey

Phone: (717) 987-3812 Jurisdiction: Todd Township Email: todd township & comeast net Point of Contact Name and Title: Marcie Mellott, Secretary

1. Planning and Regulatory Capability: Please indicate whether the following planning or regulatory tools and programs are currently in place effect on hazard loss reduction (Supports, Neutral or Hinders) with the appropriate symbol and also indicate if there has been a change in or under development for your jurisdiction by placing an "X" in the appropriate box, followed by the date of adoption/update. Then, for each the ability of the tool/program to result in loss reduction. Finally, please provide additional comments or explanations in the space provided. particular item in place, identify the department or agency responsible for its implementation and indicate it's estimated or anticipated

Tool / Program	In Place	Status Date Adopted or Updated	Under Develop- ment	Dept./Agency Responsible	Effect on Loss Reduction: + Support <i>O</i> Neutral	Change Since Last Plan: + Positive - Negative	Comments
EXAMPLE: Hazard Mitigation Plan	×	1/1/2006		Hazard County EMA	+	+	Interim update in 2008 revised mitigation strategy; completed one action.
Hazard Mitigation Plan	\times	8/2010		Planning + EMA			
Emergency Operations Plan	×	4/2012		FLITA CO.			
Disaster Recovery Plan	NA						
Evacuation Plan	NA						
Continuity of Operations Plan	`~ ·						
NFIP	×	1/2000		4			
NFIP – Community Rating System	NR						
Floodplain Regulations (spec. NFIP Flood Damage Prevention Ordinance)	\mathbf{X}			Fulton Co. Conservation			
Floodplain Management Plan	\times			Fulton Co.			

H

DMA 2000 Hazard Mitigation Plan – Fulton County, Pennsylvania

Tool / Program	In Place	Status Date Adopted or Updated	Under Develop- ment	Dept./Agency Responsible	Effect on Loss Reduction: + Support O Neutral - Hinder	Change Since Last Plan: + Positive - Negative	Comments
Zoning Regulations	N/X	-					
Subdivision Regulations	$\boldsymbol{\times}$	10/2006		Twp.			
Comprehensive Land Use Plan (or	<	•	·	Fulton Co.			
General, Master or Growth Mgt. Plan)	×	1/2007		Planni nay			
Open Space Management Plan (or	<	1		in vertar o			
Parks/Rec or Greenways Plan)	×	5/2007		Planning			
Stormwater Management Plan /				Fritza			
Ordinance	X	1/2011		Planning			
Natural Resource Protection Plan	NIR						
Capital Improvement Plan	2. R						
Economic Development Plan	NIR						
Historic Preservation Plan	ZP						
Farmland Preservation	ZXX						
Building Code	×	7/1/2004		CLIS			
Fire Code	NA						
Firewise	NA						
Storm Ready	\times	7-13-13		EMR (?			
Other							

۲**۲**

2. Administrative and Technical Capability: Please indicate whether your jurisdiction maintains the following staff members within its current provide any other comments you may have in the space provided or with attachments. personnel resources by placing an "X" in the appropriate box. Then, if YES, please identify the department or agency they work under and

				Other
	EMC		$\boldsymbol{\times}$	Staff with expertise or training in Benefit-Cost Analysis
	(D)	×		Grant writers or fiscal staff to handle large/complex grants
		×		Personnel skilled in Geographic Information Systems (GIS) and/or FEMA's HAZUS program
		\times		Scientists or staff familiar with the hazards of the community
		×		Land Surveyors
		X		NFIP Floodplain Administrator
	Volunteer Coordinator		\times	Emergency Manager
		×		Engineers or professionals trained in building and/or infrastructure construction practices (includes building inspectors)
		\times		Planners or engineers (with natural and/or human caused hazards knowledge)
		×		Planners (with land use / land development knowledge)
Comments	Department/Agency	No	Yes	Staff/Personnel Resources

ω Fiscal Capability: Please indicate whether your jurisdiction has access to or is eligible to use the following local financial resources for attachments. agency responsible for its administration or allocation and provide any other comments you may have in the space provided or with hazard mitigation purposes (including as match funds for State of Federal mitigation grant funds). Then, identify the primary department or

.

Franchise Fee		\prec	other (able Tax
County on Numerous		×	Partnering Arrangements or Intergovernmental Agreements
When needed		$\boldsymbol{\lambda}$	General Obligation, Revenue, and/or Special Tax Bonds
	\times		Development Impact Fees
	\times		Stormwater Utility Fees
Sewaye treatment Fee for Knobsville		×	Water / Sewer Fees
-	\times		Gas / Electric Utility Fees
	\times		Special Purpose Taxes
Portions of the Twp. Eligible		\times	Community Development Block Grants (CDBG)
	\times		Capital Improvement Programming
Department/Agency Comments	No	Yes	Financial Resources

H

4 Community Political Capability: Political capability in this instance is being measured by the degree to which local political leadership vulnerabilities on a scale from 0 to 5. Generally, a higher the score corresponds to a higher degree of community political capability. building codes, floodplain management, etc.). Rate the jurisdiction's political capability to enact policies and programs that reduce hazard improvements within hazard areas, or enforcing local development standards that go beyond minimum State or Federal requirements (e.g., some opposition. Examples may include guiding development away from identified hazard areas, restricting public investments or capital (including appointed boards) is willing to enact policies and programs that reduce hazard vulnerabilities in your community, even if met with

5-Very Willing 3-Moderately Willing 0-Unwilling to Adopt Policies/Programs

Score:

'n Self-Assessment of Capability: Please provide an approximate measure of your jurisdiction's capability to effectively implement hazard survey. For multi-jurisdictional plans, record the results of this section into the Self-Assessment Capability Matrix in Appendix 4. degree of capability (Limited, Moderate or High) based upon best available information and the responses provided in Sections 1-5 of this mitigation strategies to reduce hazard vulnerabilities. Using the following table, please place an "X" in the box marking the most appropriate

	Degree of Cap	pability
Area	Limited	te
Planning and Regulatory Capability	X	
Administrative and Technical Capability	X	
Fiscal Capability	X	
Community Political Capability	X	
Community Resiliency Capability	×	

თ

Mitigation
Strategy :
5-Year
Mitigation
Plan
Review

Ý, "

local mitigation planning committee on the plan update to incorporate into the update process. Purpose: To fulfill requirement that plan maintenance from previous plan has been completed and to obtain early feedback from the

pages keeping the following questions in mind: Instructions: Complete the Goal and Objective Review Worksheet and Mitigation Action Plan Review Worksheet on the next two

 Do the goals, objectives, and actions address current and expected conditions? Go through each goal and objective to determine: Should goal be carried forward into updated plan? Should goal be charged based on current conditions in community? Should goal be discontinued and if so why? Progress on actions should be noted. For each action the following questions should be answered: What is status? What progress has been made? Should action be continued in updated plan? Should action be discontinued and if so why? Has the nature or magnitude of hazard risk changed?. Are current resources adequate to implement the Plan? Should additional local resources be committed to address identified hazard threats? Are there any issues that have limited the current implementation schedule? Have the implementation of identified mitigation actions resulted in expected outcomes? Have the limplementation Should of measured the effectiveness of completed hazard mitigation projects in terms of specific dollar losses avoided? Did the jurisdictions, agencies and other partners participate in the plan implementation process as proposed? Other?
--

see if there are additional questions that need to be considered. Before completing the worksheets, the group may wish to discuss the above questions in a round robin format, using a flip chart. The questions are standard questions; however it is important to check the existing hazard mitigation plan maintenance section to

Mitigation Strategy 5-Year Mitigation Plan Review

Goal and Objective Review Worksheet

the state of the s

Jurisdiction: Phone: 117 987-3812 Todal Email: tody township@ Comcastenet Point of Contact Name and Title: Marcie Mellatt

feedback or to suggest modification of any of the proposed goals or objectives. You may suggest additional objectives below each goal, or new goals and objectives on the last page of this exercise. Instructions: Write each goal and objective identified in the existing hazard mitigation plan. Use the comment boxes to provide

	Existing Goals and Objectives	Comments
Goal 1	Prevent hazards from impacting the community	
Objective 1.A	Work with the municipalities to create and/or update land use	
	regulations (e.g., zoning, subdivision, and land development).	
Objective 1.B	Complete and/or update stormwater management plans for all the watersheds in the County.	
Objective 1.C	Address areas of roadways that are vulnerable to hazard impacts.	

Objective 2.B	Objective 2.A	Goal 2
Identify hazard areas in which property protection measures would be most effective.	Examine property protection measures and their applicability to the community.	Protect the people, property, and environment in hazard areas

-

	Existing Goals and Objectives	Comments
Goal 3	vices capabilities in the c	ommunity
Objective 3.A	Ensure adequate communications capabilities among emergency response organizations.	
Objective 3.B	Continue to train municipal Emergency Management Coordinators on hazard protection and response.	
Objective 3.C	Ensure adequate water supply to fight urban and wildland fires.	
Goal 4	Protect natural resources within the hazard areas	
Objective 4.A	Continue working with the Conservation District to ensure that the County's natural resources are protected.	
Objective 4.B	Maintain environmental education programs that the conservation and extension offices conduct, and perhaps create new ones.	
Goal 5	Ensure that stakeholder groups have necessary information to n	mitigate against hazard impacts.
Objective 5.A	Continue StormReady program participation.	
Objective 5.B	Update and maintain the County Web site with current information from all departments.	
Objective 5.C	Maintain the linkage between the County GIS and tax assessment records to obtain information on condition, number of stories, and age of construction.	

DMA 2000 Hazard Mitigation Plan – Fulton County, Pennsylvania

لج

ω

-

Objective	Objective	Objective	Goal	Objective	Objective	Objective	Goal	Objective	Objective	Objective	Goa
											Suggested Additional Coals and/or Objectives
											onal Goals and/o
											r Objectives
										·	

TMA 2000 Hazard Mitigation Plan – Fulton County, Pennsylvania

4

Mitigation Strategy
Ϋ́
5-Year Mitigation Pl
on Plan Review

Mitigation Action Plan Review Worksheet

~

.

a second se

Instructions: List each mitigation action from the existing hazard mitigation plan and identify its status as "No Progress / Unknown," "In Progress / Not Yet Complete," "Continuous," "Completed," or "Discontinued." Include review comments for each action.

					Unhown	1.C.7. Increase visibility at the intersection of Great Cove Road (US-522) and Bethel
					Unhnown	1.C.6: Increase visibility at the intersection of Great Cove Road (US-522) and Alpine Road.
					Unknown	1.C.5: Replace the road tile on Back Hollow Road in Harrisonville.
ant c					Unhown	1.C.4: Construct a bridge on Creek Road (T- 388) in Licking Creek Township over the creek fording.
Process of Centering			Continuous			1.C.3: Replace three tiles on Johnstons Drive with one squash tile.
					Unknown	1.C.2: Lower and slope the road bank at the intersection of Sipes Mill Road (SR 4001) and Palmer Road (T-383) to increase visibility when entering Sipes Mill Road.
					Unknown	1.C.1: Redesign the Timber Ridge Road, Great Cove Road (US-522) intersection to provide adequate sight distance for motorists turning from Timber Ridge Road.
		Completed				1.B.1: Create and maintain stormwater management plans for the County's watersheds.
					Untrown	1.A.1: Conduct workshops and training for municipal officials on the benefits of land use regulations to protect new and existing structures and infrastructure.
Kevlew Comments	Discontinued	Completed	Continuous	In Progress/ Not Yet Complete	No Progress / Unknown	Existing Mitigation Action
			Status			

DMA 2000 Hazard Mitigation Plan – Fulton County, Pennsylvania

5

σı

Mitigation Strategy
Strategy
5-Year N
Mitigation
Plan
Review

•

			Status			
Existing Mitigation Action	No Progress / Unknown	In Progress/ Not Yet Complete	Continuous	Completed	Discontinued	Review Comments
1.C.8: Increase visibility at the intersection of State Route 643 and Spring Road.	Unhnown					
rsection of Road.	Unknown					
on bad.	Unhnown					
2.A.1: Obtain information on existing and proposed new structures in the areas with						
the ingriest relative vulnerability to determine the best property protection methods. The following information should be obtained:	Unhnown					
 Lowest-floor elevation Number of stories 						
Presence of a basement						
2.A.2: Obtain information for all existing and						
proposed new structures in the 1% chance floodplain to determine the best property	Unknown					
protection methods to promote with individual property owners.						
2.A.3: Examine the effects of requiring						
anchor straps and improved rooting sningles on new and existing manufactured homes and residences of the County.	Unhown					
2.B.1: Establish a Firewise Program in the						
Grounds Lake, Cowans Gap State Park, and	Unhnown					
3.A.1: Identify and apply for funding to enhance the County's radio system.	Unknown					
ng to	5					
responders' radio equipment.	Unknown					

DMA 2000 Hazard Mitigation Plan – Fulton County, Pennsylvania

F

ი

			Status			
Existing Mitigation Action	No Progress	In Progress/	Continuous	Completed	Discontinued	Review Comments
	J Unknown	Complete				
3.A.3. Identify and implement backup						
communications systems for emergency	Unknown					
3.B.1: Include hazard mitigation periodically						
as a topic in the Quarterly Emergency	*					
Management Coordinator Training	Unknow					
session(s).						
3.C.1: Install dry hydrant locations along PA-	Inknow					
4.A.1. Protect natural wetlands that may						
absorb floodwaters.	CMARAN					
4.A.2: Implement programs deemed	100000					
necessary by the Conservation District.	Linnin U					
4.B.1: Coordinate with the conservation and						
extension offices to provide education and						
training to emergency responders,	UN MADOW(1					
managers, and municipal officials.						
5.A.1: Recruit SkyWarn Spotters in the	Unknew?					
County.						
5.A.2. Encourage major employers and other						
facilities to participate in the subordinate	Un Knows					
5 D 1: Sock relevant input from all						7
denartments during the pre-impact, impact.			Continuous			ていなうでい
and post-impact phases of an emergency.						で、マ・ナ
5.C.1: Identify and fill gaps in information						
needed to conduct vulnerability analysis in	Unhnowi					
5 C 2. Evaluate GIS and other software						
packages to find the ideal system for the	Unknown					
County's use.						

. .

Mitigation Strategy 5-Year Mitigation Plan Review

DMA 2000 Hazard Mitigation Plan - Fulton County, Pennsylvania

F

7

Evaluation of Identified Hazards and Risk

Name: Carolyn M. Wills Title: Sec./Treas, Jurisdiction: UNION TWP., FULTON CO.

PART I

	How has the frequency of occurrence, magnitude of impact, and/or geographic extent changed in your community?	
Identified Hazards 2010 HMP	NC = No Change; I = Increase; D = Decrease	Additional Comments
	(Please provide an explanation for any hazards marked I or D in the "Additional Comments" column)	
Drought		
Earthquakes	8/24/11 (residual effect)	
Environmental Hazards		
Floods, Flash Floods, and Ice Jams		
Hailstorms	Wartordsburg Area 5/25/11	
Severe Wind Storms	War toudsburg Area 5/25/11 Some damage to Cars, house Vooting an	d siding
Severe Winter Storms	occasional	
Subsidence and Sinkholes		
Transportation Hazards		
Wildfires		



PART II

Other Hazards:

Do any of these hazards, not previously profiled in the County's hazard mitigation plan; have the potential to affect your municipality significantly? (If so, please check the box)

de la

Natural

ſ

	Avalanche/Glacier	Ø	Landslides (Possible - I-To/Old-126) Penn DoT maintaining Above I- 40 Two mainteining Old 126 (Yoad dip) Lighting Strike
	Coastal Erosion		Two mainteining Old Izlo (Voad dip) Lighting Strike
	Dust, Sand Storm		Pandemic and Infectious Disease
	Expansive Soils		Radon Exposure
	Extreme Temperature		Tsunami
	Hurricane, Tropical Storm, Nor'easter		Volcano
	Invasive Species		
Hun	nan-Caused		
	Building or Structure Collapse		Fixed Nuclear Facility
	Building or Structure Collapse Civil Disturbance		Fixed Nuclear Facility Levee Failure
	Civil Disturbance		Levee Failure
	Civil Disturbance Dam Failures		Levee Failure Nuclear Attack
	Civil Disturbance Dam Failures Disorientation		Levee Failure Nuclear Attack Terrorism



Other Comments:

,



Capability Assessment Survey

Capability Assessment Survey

Jurisdiction: UNION TWP, FULTON CO.

Phone: (717) 294 - 6251

Email: union-township@frontier. Lom Point of Contact Name and Title: Carolyn M. Wills, Sec. Iveas.

1. Planning and Regulatory Capability: Please indicate whether the following planning or regulatory tools and programs are currently in place the ability of the tool/program to result in loss reduction. Finally, please provide additional comments or explanations in the space provided. effect on hazard loss reduction (Supports, Neutral or Hinders) with the appropriate symbol and also indicate if there has been a change in particular item in place, identify the department or agency responsible for its implementation and indicate it's estimated or anticipated or under development for your jurisdiction by placing an "X" in the appropriate box, followed by the date of adoption/update. Then, for each

		Status Date	Under	Dept./Agency	Effect on Loss Reduction:	Change Since Last Plan:	
Tool / Program	ln Place	Adopted or Updated	Develop- ment	Responsible	+ Support <i>O</i> Neutral - Hinder	+ Positive - Negative	Comments
	<			Hazard County	-	F	Interim update in 2008 revised mitigation
EXAMIPLE: Hazara Mitigation Plan	>	9007/T/T		EMA	-		strategy; completed one action.
Hazard Mitigation Plan	×	8/2010		County EMA			
Emergency Operations Plan	x	7/2012		Fulton Co. EMA			
Disaster Recovery Plan			-				
Evacuation Plan							
Continuity of Operations Plan							
NFIP Floodplain Ordinance	አ	2011					
NFIP – Community Rating System							
Floodplain Regulations (spec. NFIP Flood Damage Prevention Ordinance)							
Floodplain Management Plan							
							<u> </u>

DMA 2000 Hazard Mitigation Plan – Fulton County, Pennsylvania

Capability Assessment Survey

с.

ŗ.

Tool / Program	ln Place	Status Date Adopted or Updated	Under Develop- ment	Dept./Agency Responsible	Effect on Loss Reduction: + Support O Neutral - Hinder	Change Since Last Plan: + Positive - Negative	Comments
Zoning Regulations							
Subdivision Regulations	×	Hdopled				(2011)	Man bot believe never ada
Comprehensive Land Use Plan (or General, Master or Growth Mgt. Plan)	×	1/2007		Futton (s. Planning			Joint Plan
Open Space Management Plan (or Parks/Rec or Greenways Plan)	\times	5/2007					
Stormwater Management Plan / Ordinance	×	2.11		Futton (s. Planning			
Natural Resource Protection Plan							
Capital Improvement Plan							
Economic Development Plan							
Historic Preservation Plan							
Farmland Preservation	×						Not been updated since 2005
Building Code	ኦ	2003		ode Insp. Srv.			State Code
Fire Code							
Firewise							
Storm Ready	\times	7-13-13					
Other							

DMA 2000 Hazard Mitigation Plan - Fulton County, Pennsylvania

Ν

F

Ņ Administrative and Technical Capability: Please indicate whether your jurisdiction maintains the following staff members within its current provide any other comments you may have in the space provided or with attachments. personnel resources by placing an "X" in the appropriate box. Then, if YES, please identify the department or agency they work under and

.'

Staff/Personnel Resources	Yes No	Department/Agency	Comments
Planners (with land use / land development knowledge)	7	County	
Planners or engineers (with natural and/or human caused hazards knowledge)			
Engineers or professionals trained in building and/or infrastructure construction practices (includes building inspectors)			
Emergency Manager	7	County / Conergency Managen	County / Consequency Management Coordinator (Virginia raimer
NFIP Floodplain Administrator			
Land Surveyors			
Scientists or staff familiar with the hazards of the community			
Personnel skilled in Geographic Information Systems (GIS) and/or FEMA's HAZUS program			
Grant writers or fiscal staff to handle large/complex grants			
Staff with expertise or training in Benefit-Cost Analysis			
Other			

Capability Assessment Survey

ώ Fiscal Capability: Please indicate whether your jurisdiction has access to or is eligible to use the following local financial resources for attachments. agency responsible for its administration or allocation and provide any other comments you may have in the space provided or with hazard mitigation purposes (including as match funds for State of Federal mitigation grant funds). Then, identify the primary department or

ť

Financial Resources	Yes	No Department/Agency	Comments
Capital Improvement Programming			
Community Development Block Grants (CDBG)		Available it project Approved COBG office (Kaven Hann)	(Possibility)?
Special Purpose Taxes			
Gas / Electric Utility Fees			
Water / Sewer Fees			
Stormwater Utility Fees		\ 	
Development Impact Fees		7	
General Obligation, Revenue, and/or Special Tax Bonds		7	
Partnering Arrangements or Intergovernmental Agreements			
Other			

لم ج

4

4 Community Political Capability: Political capability in this instance is being measured by the degree to which local political leadership vulnerabilities on a scale from 0 to 5. Generally, a higher the score corresponds to a higher degree of community political capability. building codes, floodplain management, etc.). Rate the jurisdiction's political capability to enact policies and programs that reduce hazard improvements within hazard areas, or enforcing local development standards that go beyond minimum State or Federal requirements (e.g., some opposition. Examples may include guiding development away from identified hazard areas, restricting public investments or capital (including appointed boards) is willing to enact policies and programs that reduce hazard vulnerabilities in your community, even if met with

5-Very Willing 3-Moderately Willing 0-Unwilling to Adopt Policies/Programs

Score: 263

Limited Vesources

片

ហ Self-Assessment of Capability: Please provide an approximate measure of your jurisdiction's capability to effectively implement hazard survey. For multi-jurisdictional plans, record the results of this section into the Self-Assessment Capability Matrix in Appendix 4. degree of capability (Limited, Moderate or High) based upon best available information and the responses provided in Sections 1-5 of this mitigation strategies to reduce hazard vulnerabilities. Using the following table, please place an "X" in the box marking the most appropriate

с. С

Area		Degree of Capability
	Limited	Moderate
Planning and Regulatory Capability	×	
Administrative and Technical Capability	×	
Fiscal Capability	×	
Community Political Capability	×	
Community Resiliency Capability	×	

Mitigation
Strategy
5-Year
Mitigation
Plan
Review

Ċ,

local mitigation planning committee on the plan update to incorporate into the update process. Purpose: To fulfill requirement that plan maintenance from previous plan has been completed and to obtain early feedback from the

pages keeping the following questions in mind: Instructions: Complete the Goal and Objective Review Worksheet and Mitigation Action Plan Review Worksheet on the next two

• Other?
 Did the jurisdictions, agencies and other partners participate in the plan implementation process as proposed?
 Have the implementation of identified mitigation actions resulted in expected outcomes? Has the Mitigation Planning Committee measured the effectiveness of completed hazard mitigation projects in terms of
 Should additional local resources be committed to address identified nazard threats? Are there any issues that have limited the current implementation schedule?
 Has the nature or magnitude of hazard risk changed? Are current resources adequate to implement the Plan?
• Progress on actions should be noted. For each action the following questions should be answered: What is status? What progress has been made? Should action be continued in updated plan? Should action be discontinued and if so why?
d into up and if s
• Do the goals objectives and actions address current and expected conditions?

see if there are additional questions that need to be considered. Before completing the worksheets, the group may wish to discuss the above questions in a round robin format, using a flip chart. The questions are standard questions; however it is important to check the existing hazard mitigation plan maintenance section to

Mitigation Strategy 5-Year Mitigation Plan Review

Goal and Objective Review Worksheet

Jurisdiction:

717)294-6251

Phone:

UNION TWR/FULTON CO. Point of Contact Name and Title: Carolyn M. Wills, Sect Email: union-township @trontier, com

1 Véas

goal, or new goals and objectives on the last page of this exercise. feedback or to suggest modification of any of the proposed goals or objectives. You may suggest additional objectives below each Instructions: Write each goal and objective identified in the existing hazard mitigation plan. Use the comment boxes to provide

	Existing Goals and Objectives	Comments	
Goal 1	Prevent hazards from impacting the community		
Objective 1.A	Work with the municipalities to create and/or update land use regulations (e.g., zoning, subdivision, and land development).	L	
Objective 1.B	Complete and/or update stormwater management plans for all the watersheds in the County.		/
Objective 1.C	Address areas of roadways that are vulnerable to hazard impacts.	TTO/Old 126 Xide (Old 126). Maintain dip in voadway (Old 126). By adding materials on a vegular basis	id 126). er besis
Goal 2	Protect the people, property, and environment in hazard areas		

Goal 2	Protect the people, property, and environment in hazard areas
Objective 2.A	Examine property protection measures and their applicability to the community.
Objective 2.B	Identify hazard areas in which property protection measures would be most effective.

.

•

Goal 3	Existing Goals and Objectives Maintain and enhance emergency services capabilities in the co
Objective 3.A	Ensure adequate communications capabilities among emergency response organizations.
Objective 3.B	Continue to train municipal Emergency Management Coordinators on hazard protection and response.
Objective 3.C	Ensure adequate water supply to fight urban and wildland fires.
Goal 4	Protect natural resources within the hazard areas.
Objective 4.A	Continue working with the Conservation District to ensure that the County's natural resources are protected.
Objective 4.B	Maintain environmental education programs that the conservation and extension offices conduct, and perhaps create new ones.
Goal 5	Ensure that stakeholder groups have necessary information to n
Objective 5.A	Continue StormReady program participation.
Objective 5.B	Update and maintain the County Web site with current information from all departments.
Objective 5.C	Maintain the linkage between the County GIS and tax assessment records to obtain information on condition, number of stories, and age of construction.

DMA 2000 Hazard Mitigation Plan – Fulton County, Pennsylvania

5

ယ

. ·

.

Goal Suggested Additional Coa Objective Passibly up dute Objective Objective Objective Image: Strategy up dute Objective Image: Strategy up dute	Sandlor Objectives Subdivisions regulations	Metti-municipal up date it available
Obje		
Objective Objective		
Goal		
Objective		
Objective		
Objective		

F

DMA 2000 Hazard Mitigation Plan – Fulton County, Pennsylvania

4

Mitigation Strategy 5-Year Mitigation Plan Review

Mitigation Action Plan Review Worksheet

•

Instructions: List each mitigation action from the existing hazard mitigation plan and identify its status as "No Progress / Unknown," " "In Progress / Not Yet Complete," "Continuous," "Completed," or "Discontinued." Include review comments for each action.

			Status			
Existing Mitigation Action	No Progress /	In Progress/ Not Yet	Continuous	Completed	Discontinued	Review Comments
1.A.1: Conduct workshops and training for	Oliviowi	Complete				
municipal officials on the benefits of land use						
regulations to protect new and existing						
structures and infrastructure.						
1.B.1: Create and maintain stormwater management plans for the County's						
watersheds.						
1.C.1: Redesign the Timber Ridge Road,						
Great Cove Road (US-522) intersection to						
provide adequate sight distance for motorists						
1.C.2: Lower and slope the road bank at the						
intersection of Sipes Mill Road (SR 4001)						
and Palmer Road (T-383) to increase						
visibility when entering Sipes Mill Road.						
1.C.3: Replace three tiles on Johnstons Drive						
1.C.4: Construct a bridge on Creek Road (T-						
388) in Licking Creek Township over the						
1.C.5: Replace the road tile on Back Hollow						
1.C.6: Increase visibility at the intersection of						
Great Cove Road (US-522) and Alpine Road.						
1.C.7: Increase visibility at the intersection of Great Cove Road (US-522) and Bethel						
Church Road.						

DMA 2000 Hazard Mitigation Plan - Fulton County, Pennsylvania

H

S

Mitigation
tion Strategy 5
-Year N
Nitigation F
Plan
in Review

•

			Status			
Existing Mitigation Action	No Progress / Unknown	In Progress/ Not Yet Complete	Continuous	Completed	Discontinued	Review Comments
1.C.8: Increase visibility at the intersection of State Route 643 and Spring Road.						
1.C.9: Increase visibility at the intersection of Stoney Break Road and Black Oak Road.						
1.C.10: Increase visibility at the intersection of Buck Vallev Road and Mays Chapel Road.						
2.A.1: Obtain information on existing and						
proposed new structures in the areas with the highest relative vulnerability to determine						
the best property protection methods. The following information should be obtained:						
Lowest-floor elevation						
Presence of a basement						
Market and/or replacement value						
2.A.2: Obtain information for all existing and						
floodplain to determine the best property						
protection methods to promote with individual property owners.		×				
2.A.3: Examine the effects of requiring					-	
on new and existing manufactured homes						
and residences of the County.						
2.B.1: Establish a Firewise Program in the County. especially around the Meadow						
Grounds Lake, Cowans Gap State Park, and Breezewood Park						
3.A.1: Identify and apply for funding to				-		
3.A.2: Identify and apply for funding to						
upgrade the County's emergency						

DMA 2000 Hazard Mitigation Plan – Fulton County, Pennsylvania

لج

ი

Mitigation Strategy
5-Y
ear Mitigatior
n Plan Review
Š

ţ,

i i c

			Status			
Existing Mitigation Action	No Progress /	In Progress/ Not Yet	Continuous	Completed	Discontinued	Review Comments
3.A.3: Identify and implement backup	Unknown	Complete				
communications systems for emergency						
3.B.1: Include hazard mitigation periodically						
as a topic in the Quarterly Emergency						
session(s).						
3.C.1: Install dry hydrant locations along PA-						
4.A.1: Protect natural wetlands that may						
absorb floodwaters.						
4.A.2: Implement programs deemed						
necessary by the Conservation District.						
4.B.1: Coordinate with the conservation and						
extension offices to provide education and						
training to emergency responders,						
5.A.1: Recruit SkvWarn Spotters in the	1					
County.						
5.A.2: Encourage major employers and other						
facilities to participate in the subordinate						
5 B 1: Sook relevant input from all						
departments during the pre-impact, impact,						
and post-impact phases of an emergency.						
5.C.1: Identify and fill gaps in information						
needed to conduct vulnerability analysis in	~~~~~~~~~~~~~~~~~~~~~~~~~~~~~~~~~~~~~~~					
E C 2: Evoluto CIC and other potture						
packages to find the ideal system for the						
County's use.						

لج

7172946050

Mitigation Action Worksheet

Municipality(ies):	Action
Union Township	Seek input from PennDOT as the slide remains under
Action Number:	study. Continue to pursue political channels for notential
Account Normber:	Continue to pursue political channels for potential funding. Continuous maintenance of T-366 (01d 126)
Location (address, lat/long)	Amaranth Interchange of Interstate 70
Mitigation Technique Category	
Hazard(s) Addressed	Interstate 70/T-366 (01d 126) Slide Area
Priority (High, Medium, Low)	HIGH
Estimated Cost	1 million (+) (documented by PennDOT)
Potential Funding Streams	Political channels at state or federal levels
Timeline	On-going problem
Lead Agency/Department	Union Twp/Bethel Twp/PennDOT/Fulton Co. Conservation
Support Agency(ies)/ Department(s)	District
	Project Point of Contact
Name	Carolyn M. Wills
Title	Secretary/Treasurer
Agency/Department	Union Township
Phone	(717)294-6251
E-mail	union_township@frontier.com

*Reason Bethel Twp. and FCCD were listed

PennDOT obtained an Erosion and Sediment Control Plan from the Fulton Co. Conservation Office during construction at the slide site. T-366 (Old 126) is located in both Union and Bethel Township. However, the slide area is located in Union Township. The slide is causing T-366 (Old 126) to move down slope creating a significant dip in the roadway. The dip is maintained by adding slate and blacktop material.

MAR-5-2015	20:11	FROM:UNION TOWMSHIP	7172946050 Neterred Route is T=		0:17174856863 9. Voada Old 124)	
		Pennsy Engine	/Ivania Depar ering District	rtment (t 9-0	of Transpo	ortation
IV	le	mo			Mary K Text the letters he help	man
	To:	Glenn Kephart, P.E.		·	the help	fue (
	From	Rick Miller		i	1	
	CC:	Mike Ford, Municipal Servic Union Township Supervisor	es Supervisor 3	ĺ	Caraly	m.
	Date;	03/17/98		ļ	/	
	Re:	T-404 Slide Repair in Union	Township, Fulton Coun	ty		
			· · · · · · · · · · · · · · · · · · ·		······	······································

As per your request, I accompanied Mr. Mike Ford to a 9:00 AM meeting with Union Township officials regarding a slide problem on T-404. Officials present on benalf of Union Township were Mr. Marvin Oakman, Mr. Bruce Mann, and Mr. Neil Oakman. No other Department or public officials were in attendance. Collectively as a group, we toured the site, exchanged information history, and discussed potential alternatives to resolve the problem.

The slide area is located adjacent to the Amaranth Interchange of Interstate 70 and is part of the same slide problem that plagues the Eastbound on-ramp of Interstate 70. While the Department has tried unsuccessfully on occasion to correct the slide affecting Interstate 70, the township likewise has been continuously trying to maintain approximately 100 lineal feet of T-404, as a minimum, on a weekly basis. While the township has been lacking in documenting their efforts of actual costs in the form of manhours and materials, they have indicated that it has had a significant impact on their budget.

This slide encompasses a large area on the end of Sideling Hill that was removed to accommodate the alignment and construction of Interstate 70 in the 1960's-70's. T-404 before that was the main thoroughfare for this area. Officials indicated that a large spring or a small pond exists on the area above the slide. It is apparent that ground water is the significant contributor to this continuing problem. A field view of the area above and below T-404 indicated numerous surface fractures of the soil surface from the unstable saturated soil structure that exists in that area. The slides, when they do occur, are moving everything, including large treas and T-404, down slope. While the trees and vegetation slow the slide progression, it is not sufficient to re-establish itself and hold it in place. Our geo-technical unit does have this slide currently under study.

Township officials queried the Department's failure to address the slide during it's recent rehabilitation project, S.R. 0070 Section 009. During the design phase of S.R. 0070 Section 009, designers did point out the slide problem area to their supervisors as to whether to include this work within that particular contract. The designers were directed at that time not to include the work in that contract as it would be addressed within a future large scale rehabilition contract of Interstate 70. As to a tentative date for this project, it is unclear. It is anticipated that repair costs to be included for estimate

Ρ.3

purposes would be approximately one million dollars for repair of the slide. As to whether that cost and the scope of work for slide repair includes T-404 in conjunction with that project remains unclear

Township officials indicated their liquid fuels allocations at \$64,000 out of a total overall budget of \$100,000 annually. A comparable slide repair project in 1995, S.R. 0219 Section 11M, north of Meyersdale, Somerset County, cost the Department approximately \$410,000. A similar project let in 1998 may cost in upwards of \$450,000. These costs far exceed what the Township may be able to afford to attempt correcting the slide on their own.

Potential alternatives to examine in the project include, but are not limited to, the following:

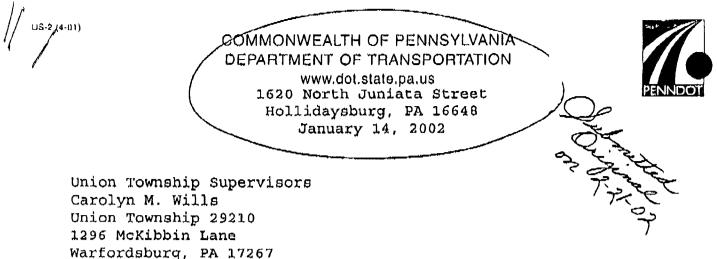
- 1. Emergency repair of the slide as constructed on S.R. 0219 Section 11M in Meyersdale
- 2. Abandonment of the portion T+404 from S.R. 0731 to T-333 in Bethel Township.
- 3. Continue maintenance of T-404 as needed and repair the slide under the next Interstate 70 rehabilitation project.
- 4. Do nothing and continue as "status quo",

Sources of potential funding outside of Union Township's coffers may include revenue enhancement monies to funding secured through political channels at state and/or federal levels.

My recommendation would be to construct a slide repair as was done for S.R. 0219 Section 11M in Meyersdale. While this solution may or may not be the correct long term solution to a large slide such as this, it would once again provide a quicker safer traversable solution to this public corridor than currently exists today during which this slide area continues to be under study.

If you have any further questions or concerns related to this matter, please do not hesitate to contact me at your earliest convenience.

7172946050



Gentlemen:

As you are aware, a slope stability problem has plagued the I-70 Amaranth Interchange, along the southbound "on-ramp" acceleration lane, for many years. This results from an ongoing landslide that exists between I-70 and your Township Road #366. Many slope debris cleanup projects over the years have led to a proposed remediation of the slowly creeping slide mass that is the cause of the problem. You have previously expressed concern that fixing the I-70 problem should also, in all fairness, include fixing the subsidence problem along your Township Road #366.

The proposed remediation consists of a drainage scheme that uses large diameter drilled shafts of sufficient depth to reach low water levels above the slide mass, evenly spaced along the back side of the township road in the shoulder drainage swale. These will be connected to horizontally-drilled small diameter drains, which will be constructed to intersect the vertical wells. All these drains will be connected to a combination surface/sub-surface pipe and ditch system to be constructed on the Game lands property between the township road and I-70. This scheme was reviewed on December 5, 2001 at the site with you and Glenn Keiper of the Pennsylvania Department of Transportation, Engineering District 9-0 office, at which time you received a copy of the proposed plan for your review. As explained, the Pennsylvania Game Commission has also been given the plan and asked for their review and permission to enter on the game lands for the work. As discussed, traffic control will be part of the contractor's operations, with traffic control during day operations and open traffic flow during non-work hours.

MAR-5-2015 20:12 FROM:UNION TOWMSHIP

7172946050

If the plans and proposed project are acceptable to you, would you please return a copy of this letter noting your approval and/or signature as acceptable to complete the indicated work along the township road.

If you have any further questions and/or comments, please feel free to contact our office, through Mike Ford, Municipal Services Supervisor, (814) 696-7221 or Glenn Keiper, Geotecnical Engineer, (814) 696-7225.

With your cooperation, we look forward to resolving this troublesome slide condition.

Sincere

Earl L. Neiderhiser, P.E. District Engineer Engineering District, 9-0

Cash Readment 21 002 Signature

Evaluation of Identified Hazards and Risk

Name: KARDER BARTON Title: SechetARY Jurisdiction: Wells Township

PARLI	Ρ	A	R	Т	۱
-------	---	---	---	---	---

	How has the frequency of occurrence, magnitude of impact, and/or geographic extent changed in your community?	
Identified Hazards 2010 HMP	NC = No Change; I = Increase; D = Decrease	Additional Comments
	(Please provide an explanation for any hazards marked I or D in the "Additional Comments" column)	
Drought	NC.	
Earthquakes	NC.	
Environmental Hazards	NC	
Floods, Flash Floods, and Ice Jams	NC	
Hailstorms	NC	
Severe Wind Storms	NC. NC. NC.	
Severe Winter Storms	N.C.	
Subsidence and Sinkholes	N.C.	
Transportation Hazards	NC	
Wildfires	NC	



1

PART II

Other Hazards:

Do any of these hazards, not previously profiled in the County's hazard mitigation plan; have the potential to affect your municipality significantly? (If so, please check the box)

Natural

	Avalanche/Glacier	Landslides
	Coastal Erosion	Lighting Strike
	Dust, Sand Storm	Pandemic and Infectious Disease
<u> </u>	Expansive Soils	Radon Exposure
	Extreme Temperature	Tsunami
	Hurricane, Tropical Storm, Nor'easter	Volcano
	Invasive Species	
Hun	nan-Caused	
	Building or Structure Collapse	Fixed Nuclear Facility
	Civil Disturbance	Levee Failure
	Dam Failures	Nuclear Attack
	Disorientation	Terrorism
	Drowning	Urban Explosion
	Energy Emergencies	Utility Interruption
	Fire	War and Criminal Activity



Other Comments:

Γ

TŁ

₽.q

DMA 2000 Hazard Mitigation Plan - Fulton County, Pennsylvania

3

_ -----

Capability Assessment Survey

Capability Assessment Survey

Jurisdiction: Well's lawrship

Phone: 814-685-08873

Point of Contact Name and Title: DUANE. Souder 5

Email: wells twp @ Attautiebbinet

P Planning and Regulatory Capability: Please indicate whether the following planning or regulatory tools and programs are currently in place the ability of the tool/program to result in loss reduction. Finally, please provide additional comments or explanations in the space provided or under development for your jurisdiction by placing an "X" in the appropriate box, followed by the date of adoption/update. Then, for each effect on hazard loss reduction (Supports, Neutral or Hinders) with the appropriate symbol and also indicate if there has been a change in particular item in place, identify the department or agency responsible for its implementation and indicate it's estimated or anticipated

		Status Date	linder		Effect on Loss Reduction:	Change Since Last Plan:	
Tool / Program	[n Place	Adopted or Updated	Develop- ment	Responsible	+ Support O Neutral - Hinder	+ Positive - Negative	Comments
	<			Hazard County	-	.	Interim update in 2008 revised mitigation
EXAMPLE: Hazard Mitigation Plan	×	1/1/2006		ÉMA		d	strategy; completed one action.
Hazard Mitigation Plan	×	9/2010				!	
Emergency Operations Plan	×	× 20/2					
Disaster Recovery Plan				:			
Evacuation Plan							
Continuity of Operations Plan							
NEIP	×	3/18/i1					
NFIP – Community Rating System							
Floodplain Regulations (spec. NFIP Flood Damage Prevention Ordinance)							
Floodplain Management Plan				-			_

Ъ

DMA 2000 Hazard Mitigation Plan – Fulton County, Pennsylvania

\cap
Capab
5
ā
Ē
≚.
<u>_</u>
5
Ъ
in
Ň
ň
Ň
ŝ
7
ຼ
(D
_
-
Ś
C
5
<
ົລ
مي .

							Other
					7-13-13	X	Storm Ready
							Firewise
							Fire Code
			CRES			X	Building Code
					.		Farmland Preservation
							Historic Preservation Plan
							Economic Development Plan
							Capital Improvement Plan
							Natural Resource Protection Plan
					11/2/2	×	Stormwater Management Plan / Ordinance
					1007	×	Open Space Management Plan (or Parks/Rec or Greenways Plan)
					3607	x	Comprehensive Land Use Plan (or General, Master or Growth Mgt. Plan)
					1979	×	Subdivision Regulations
							Zoning Regulations
Comments	Change Since Last Plan: + Positive - Negative	Effect on Loss Reduction: + Support O Neutral - Hinder	Dept./Agency Responsible	Under Develop- ment	Status Date Adopted or Updated	ln Place	Tool / Program

DMA 2000 Hazard Mitigation Plan - Fulton County, Pennsylvania

F

N

9.q

Ņ provide any other comments you may have in the space provided or with attachments. personnel resources by placing an "X" in the appropriate box. Then, if YES, please identify the department or agency they work under and Administrative and Technical Capability: Please indicate whether your jurisdiction maintains the following staff members within its current

.

Shaff/Douronnal Darailinac	Yes	No	Department/Agency	Comments
Planners (with land use / land development knowledge)		~		
Planners or engineers (with natural and/or human caused hazards knowledge)		×		
Engineers or professionals trained in building and/or infrastructure construction practices (includes building inspectors)		~		
Emergency Manager	2		Ruth Stenit	
NFIP Floodplain Administrator		2		
Land Surveyors		5		
Scientists or staff familiar with the hazards of the community		2		
Personnel skilled in Geographic Information Systems (GIS) and/or FEMA's HAZUS program		Ľ.		
Grant writers or fiscal staff to handle large/complex grants		~		
Staff with expertise or training in Benefit-Cost Analysis		5		
Other		V		

Υ.q

ω

ω attachments. agency responsible for its administration or allocation and provide any other comments you may have in the space provided or with Fiscal Capability: Please indicate whether your jurisdiction has access to or is eligible to use the following local financial resources for hazard mitigation purposes (including as match funds for State of Federal mitigation grant funds). Then, identify the primary department or

Financial Recources	Yes	No	Department/Agency	Comments
Capital Improvement Programming		2		
Community Development Block Grants (CDBG)		5		
Special Purpose Taxes		7		
Gas / Electric Utility Fees		2		
Water / Sewer Fees		۲		
Stormwater Utility Fees		Ï		
Development Impact Fees		٢		
General Obligation, Revenue, and/or Special Tax Bonds		7		
Partnering Arrangements or Intergovernmental Agreements		7		
Other	· · · ·	ľ.		

DMA 2000 Hazard Mitigation Plan -- Fulton County, Pennsylvania

۲**ה**

4

8.q

ہ

IJ

ហ Self-Assessment of Capability: Please provide an approximate measure of your jurisdiction's capability to effectively implement hazard survey. For multi-jurisdictional plans, record the results of this section into the Self-Assessment Capability Matrix in Appendix 4. degree of capability (Limited, Moderate or High) based upon best available information and the responses provided in Sections 1-5 of this mitigation strategies to reduce hazard vulnerabilities. Using the following table, please place an "X" in the box marking the most appropriate

		Degree of Capability	
Area	Limited	Moderate	High
Planning and Regulatory Capability		~	
Administrative and Technical Capability		~	
Fiscal Capability	7		
Community Political Capability		V	
Community Resiliency Capability			

F

თ

Mitigation Strategy 5-Year Mitigation Plan Review
<i>Purpose:</i> To fulfill requirement that plan maintenance from previous plan has been completed and to obtain early feedback from the local mitigation planning committee on the plan update to incorporate into the update process.
<i>Instructions:</i> Complete the <i>Goal and Objective Review Worksheet</i> and <i>Mitigation Action Plan Review Worksheet</i> on the next two pages keeping the following questions in mind:
 Do the goals, objectives, and actions address current and expected conditions? Go through each goal and objective to determine: Should goal be carried forward into updated plan? Should goal be changed based on current conditions in community? Should goal be discontinued and if so why? Progress on actions should be noted. For each action the following questions should be answered: What is status? What progress has been made? Should action be continued in updated plan? Should action be continued in updated plan? Should action be discontinued and if so why?
 Has the nature or magnitude of hazard risk changed? Are current resources adequate to implement the Plan? Should additional local resources be committed to address identified hazard threats?
 Are there any issues that have limited the current implementation schedule? Have the implementation of identified mitigation actions resulted in expected outcomes? Has the Mitigation Planning Committee measured the effectiveness of completed hazard mitigation projects in terms of
 specific dollar losses avoided? Did the jurisdictions, agencies and other partners participate in the plan implementation process as proposed? Other?
Before completing the worksheets, the group may wish to discuss the above questions in a round robin format, using a flip chart. The questions are standard questions; however it is important to check the existing hazard mitigation plan maintenance section to see if there are additional questions that need to be considered.

-- **J**-

Mitigation Strategy 5-Year Mitigation Plan Review

Goal and Objective Review Worksheet

٩

Jurisdiction: Del 5 5

Phone: 14-685-ちんちょう

Point of Contact Name and Title: JUANE Societies Email: Wells Levp & Atlanstic bb. 4e-2

goal, or new goals and objectives on the last page of this exercise. feedback or to suggest modification of any of the proposed goals or objectives. You may suggest additional objectives below each Instructions: Write each goal and objective identified in the existing hazard mitigation plan. Use the comment boxes to provide

	Existing Goals and Objectives	Comments
Goal 1	Goal 1 Prevent hazards from impacting the community.	
Objective 1.A	Work with the municipalities to create and/or update land use regulations (e.g., zoning, subdivision, and land development).	
Objective 1.B	Complete and/or update stormwater management plans for all the watersheds in the County.	
Objective 1.C	Address areas of roadways that are vulnerable to hazard impacts.	
Goal 2	Goal 2 Protect the people, property, and environment in hazard areas.	

Goal 2	Protect the people, property, and environment in hazard areas.
Objective 3 A	Examine property protection measures and their applicability to
Onlarına 7.4	the community.
	Identify hazard areas in which property protection measures
Objective 7.0	would be most effective.

DMA 2000 Hazard Mitigation Plan – Fulton County, Pennsylvania

N

Miti
gatior
igation Strategy
ŝ
~
ear Mitigation F
tion P
Plan Reviev
eview

	Maintain the linkage between the County GIS and tax assessment records to obtain information on condition, number of stories, and are of construction	Objective 5.C
X	Update and maintain the County Web site with current information from all departments.	Objective 5.B
	Continue StormReady program participation.	Objective 5.A
mitigate against hazard impacts.	Ensure that stakeholder groups have necessary information to m	Goal:5
	Maintain environmental education programs that the conservation and extension offices conduct, and perhaps create new ones.	Objective 4.B
	Continue working with the Conservation District to ensure that the County's natural resources are protected.	Objective 4.A
	Protect natural resources within the hazard areas.	Goal 4
	Ensure adequate water supply to fight urban and wildland fires.	Objective 3.C
	Continue to train municipal Emergency Management Coordinators on hazard protection and response.	Objective 3.B
·	Ensure adequate communications capabilities among emergency response organizations.	Objective 3.A
ommunity.	Maintain and enhance emergency services capabilities in the com	Goal 3
Comments	Existing Goals and Objectives	

DMA 2000 Hazard Miligation Plan – Fulton County, Pennsylvania

831:01411109Q

£ľ.q

ω

DMA 2000 Haz	Objective	Objective	Objective	Goal	Objective	Objective	Objective	Goal	Objective	Objective	Objective	Goal
DMA 2000 Hazard Mitigation Plan – Fulton County, Pennsylvania												up Date Subdivision Regulation
4												

Mitigation Strategy 5-Year Mitigation Plan Review

4ſ.q

F

Mitigation Strategy
5-Year
ear N
5-Year Mitigation Plan Review
Plan
Review

Mitigation Action Plan Review Worksheet

Instructions: List each mitigation action from the existing hazard mitigation plan and identify its status as "No Progress / Unknown," "In Progress / Not Yet Complete," "Continuous," "Completed," or "Discontinued." Include review comments for each action.

			Status			
Existing Mitigation Action	No	In			• • • • • • • • • • • • • • • • • • •	Review Comments
	Progress / Unknown	Progress/ Not Yet Complete	Continuous	Completed	Discontinued	
1.A.1: Conduct workshops and training for municipal officials on the benefits of land use						
regulations to protect new and existing						
structures and infrastructure.		,			-	
1.B.1. Create and maintain stormwater						
management plans for the County's watersheds						
1.C.1: Redesign the Timber Ridge Road,						
Great Cove Road (US-522) intersection to						
provide adequate sight distance for motorists turning from Timber Ridge Road.						
1.C.2: Lower and slope the road bank at the						
intersection of Sipes Mill Road (SR 4001)						
and Palmer Road (T-383) to increase						
visibility when entering Sipes Mill Road.						
1.C.3: Replace three tiles on Johnstons Drive						
With one squash life.						
388) in Licking Creek Township over the						
creek fording.						
1.C.5: Replace the road tile on Back Hollow						
Koad in Harrisonville.						
Great Cove Road (US-522) and Alpine Road.						
1.C.7: Increase visibility at the intersection of						
Great Cove Road (US-522) and Bethel						
Church Road.						

DMA 2000 Hazard Mitigation Plan – Fulton County, Pennsylvania

ħ

ð٢.q

U

Status

Eulating Mitingtion Action	No	ln.				Review Comments
	Progress /	Progress/ Not Yet	Continuous	Completed	Discontinued	
1.C.8: Increase visibility at the intersection of State Route 643 and Spring Road.						
1.C.9: Increase visibility at the intersection of						
Stoney Break Road and Black Oak Road.						
1.C.10: Increase visibility at the intersection of Buck Valley Road and Mays Chapel Road.						
2.A.1: Obtain information on existing and						
proposed new structures in the areas with						
the highest relative vulnerability to determine						-
following information should be obtained:						
Lowest-floor elevation						
Number of stories						
Presence of a basement Aarkat and/or replacement value						
2.A.2: Obtain information for all existing and						
proposed new structures in the 1% chance						
floodplain to determine the pest property						
property owners.		ł				
2.A.3: Examine the effects of requiring						
anchor straps and improved roofing shingles						
and residences of the County.						
2.B.1: Establish a Firewise Program in the						
County, especially around the Meadow						
Breezewood Park.						
3.A.1: Identify and apply for funding to						
enhance the County's radio system.						
3.A.2: Identify and apply for funding to						
upgrade the County's emergency						
		ļ				

ი

Status

5.C.2: Evaluate GIS and other software 5.C.1: Identify and fill gaps in information and post-impact phases of an emergency departments during the pre-impact, impact, 5.B.1: Seek relevant input from all StormReady programs. 5.A.2: Encourage major employers and other 5.A.1: Recruit SkyWarn Spotters in the training to emergency responders, extension offices to provide education and 4.B.1: Coordinate with the conservation and absorb floodwaters. 4.A.1: Protect natural wetlands that may 655 to assist the Needmore Fire Company. 3.C.1: Install dry hydrant locations along PAas a topic in the Quarterly Emergency 3.B.1: Include hazard mitigation periodically communications systems for emergency needed to conduct vulnerability analysis in facilities to participate in the subordinate County. 4.A.2: Implement programs deemed session(s) Management Coordinator Training response organizations. 3.A.3: Identify and implement backup packages to find the ideal system for the managers, and municipal officials. necessary by the Conservation District. County's use. hazard areas. **Existing Mitigation Action** Progress No Progress/ Not Yet Complete n Continuous **Completed** Discontinued **Review Comments**

h

qwT alleW

February 16, 2015

Prepared for Mary Kay Seville, Fulton County Planning Commission, during updating the Hazard Mitigation Plan for 2015. Propose including in the list of Hazards of Concern a classification to include CAFO (Confined Animal Feeding Operation).

Information provided for evaluation of identified Public Health Hazard and Risk for CAFO:

Increased incidence of community-acquired infections with Methicillin-resistant Staphylococcus aureus (MRSA) when living in proximity to high-density livestock production (Concentrated Animal Feeding Operations – CAFOs) fields fertilized with swine manure.

Exposure to pig farms and manure fertilizers associated with MRSA infections <u>http://www.sciencedaily.com/releases/2013/09/130916103354.htm</u> Source: Science Daily

Exposure to Pig Farms and Manure Fertilizers Associated with MRSA Infections <u>http://www.jhsph.edu/news/news-releases/2013/casey-schwartz-mrsa.html</u> Source: Johns Hopkins School of Public Health

High-Density Livestock Production and Molecularly Characterized MRSA Infections in Pennsylvania

<u>http://ehp.niehs.nih.gov/wp-content/uploads/122/2/ehp.1307370.pdf</u> Source: Environmental Health Perspectives, National Institute of Environmental Health Sciences, National Institute of Health

Antibiotic Resistance Threats from Swine CAFOs do not come only from the land application of swine manure with its effect on the water, air, and soil. There is a threat from Insect Vectors.

Superbugs from Swine? Antibiotic-Resistant Bacteria Found in Flies, Roaches on Hog Farms

https://news.ncsu.edu/2011/01/014mkschalantibiotic/ Source: North Carolina State University

Insects in confined swine operations carry a large antibiotic resistant and potentially virulent enterococcal community

http://www.biomedcentral.com/1471-2180/11/23 Source: BMC Microbiology

Antibiotic Resistance Threats from Swine CAFOs also affect the factory workers, who carry MRSA to their families and into the community.

TAKING A HEALTH HAZARD HOME

www.nytimes.com/2014/09/16/science/study-finds-pork-workers-retainbacteria-for-days.html Source: NYTimes.com

Factory Farms May Be Ground-Zero For Drug Resistant Staph Bacteria

http://www.smithsonianmag.com/science-nature/factory-farms-may-be-groundzero-for-drug-resistant-staph-bacteria-6055013/ Source: Smithsonian.com

Methicillin-Resistant Staphylococcus aureus (MRSA) is caused by strains of bacteria that have developed resistance to a number of widely used antibiotics. Staph is a common bacteria which occurs on the human body; healthy people can carry staph. The problem comes when the bacteria enters the body. If it is a strain of staph that is resistant to antibiotics that once destroyed it, MRSA, then it may be resistant to methicillin, amoxicillin, penicillin, oxacillin and many other antibiotics.

Public health experts have warned MRSA is constantly adapting, and while some antibiotics are still effective, development of new antibiotics is not keeping pace.

Addressing the seriousness and severity of the threat to public health posed by MRSA, The President of the United States signed an Executive Order dated September 18, 2014, releasing the five-year plan National Strategy For Combating Antibiotic Resistant Bacteria.

National Strategy – Index from Centers for Disease Control and Prevention, U.S, Department of Health and Human Services <u>http://www.cdc.gov/drugresistance/national-strategy/index.html</u>

National Strategy for Combating Antibiotic Resistance

http://www.whitehouse.gov/sites/default/files/docs/carb_national_strategy.pdf Source: Whitehouse.gov

ANTIBIOTIC RESISTANCE THREATS in the United States, 2013

<u>http://www.cdc.gov/drugresistance/pdf/ar-threats-2013-508.pdf</u> Source: Centers for Disease Control and Prevention, U.S. Department of Health and Human Services

Transferable Vancomycin Resistance in a Community-Associated MRSA Lineage <u>http://www.nejm.org/doi/pdf/10.1056/NEJMoa1303359</u> **Source:** *The* NEW ENGLAND JOURNAL *of* MEDICINE

"New MRSA superbug emerges in Brazil."

ScienceDaily, 17 April 2014. University of Texas Health Science Center at Houston. www.sciencedaily.com/releases/2014/04/140417085552.htm

Mortality in the Confined Animal Feeding Operation (CAFO) is handled through a mortality compost process. Concerns for contamination/pollution of the water table, soil and air increases when there are periods of increased animal mortality. An instance of that occurrence would be if the hog herd were to become infected with PEDv, Porcine Epidemic Diarrhea Virus. This virus is nearly always 100% fatal to the 1 to 2 week old piglets; older piglets suffer permanent performance loss (mortality information from: Barrett Slenning, an associate professor in the NC State College of Veterinary Medicine's Department of Population Health and Pathobiology).

Epidemiology Expert on Spread of Porcine Epidemic Diarrhea Virus

<u>http://www.cvm.ncsu.edu/news/2013-07-29-Epidemiology-Expert-on-Spread-of-PEDV.html</u> Source: NC State College of Veterinary Medicine

Third Strain of Porcine Epidemic Diarrhea Virus, United States

Emerging Infectious Diseases • www.cdc.gov/eid • Vol. 20, No. 12, December 2014, Page 2162

<u>https://www.aasv.org/pedv/ThirdPEDVStrainIdentified.pdf</u> Website of: American Association of Swine Veterinarians Source: Centers for Disease Control and Prevention, Emerging Infectious Diseases

Swine Industry Arming With More PED Weapons

http://www.lancasterfarming.com/news/Swine-Industry-Arming-With-More-PED-Weapons#.VOKK8jJ15zg Source: lancasterfarming.com

Contamination from manure spills: from the pit, from pumping, during transport, and in the field.

Two Articles on Crystal Spring spill:

Extent of damage uncertain from manure spill <u>http://articles.herald-mail.com/2002-04-04/news/25115272_1_manure-spill-pit-</u> <u>environmental-protection-officials</u> Source: Waynesboro.herald-mail.com

Flood of hog manure gushes into stream

http://articles.philly.com/2002-04-03/news/25339505 1 manure-spills-hogmanure-factory-farms

Source: Philadelphia Inquirer, Philly.com

Hege Farm, Fulton County, PA: **Fines Levied for Fish Kill, Water Contamination** <u>http://www.fultoncountynews.com/news/2010-03-</u> <u>11/Front Page/Fines Levied For Fish Kill Water Contamination.html</u> Source: Fulton County News

Warriors' Mark, PA:

EPA, DEP opinions differ on farmer's liability for his neighbors' water

http://www.altoonamirror.com/page/content.detail/id/552086/EPA--DEP-opinions-differ-on-farmer-s-liability-for-his-neighbors--

water.html?nav=742

Source: The Altoona Mirror

Myersdale Borough, Somerset: Two reports on the same spill: The Denver Post (denverpost.com) Associated Press

Pa. playground closed due to chicken manure spill

Information from: The (Somerset) Daily American (http://bit.ly/18c0rNW)

Chicken manure spill causes lingering problems in Meyersdale Borough

http://www.dailyamerican.com/news/local/somerset/chicken-manure-spillcauses-lingering-problems-in-meyersdale-borough/article_a90393a2-1a8c-11e3a627-001a4bcf6878.html

Original Source for both: dailyamerican.com

Chambersburg, PA:

Tractor-trailer overturns in Pa., spills manure onto road, field

http://www.heraldmailmedia.com/news/police_fire/tractor-trailer-overturns-inpa-spills-manure-onto-road-field/article_462f9916-7323-11e3-8a83-0019bb30f31a.html?mode=print

Source: heraldmailmedia.com

Fulton County Sportsmen Fish Hatchery Fisk Kill, 2004

Information collected from Fulton County News (article), photographs courtesy Dave Bivens, location map from topographic map, dye tests and results from PA State officials.

From:	Mary K. Seville
То:	Stehli, Alysse
Subject:	CAFO Info.
Date:	Wednesday, February 18, 2015 10:36:30 AM
Attachments:	Third Strain PEDV Identified.pdf Epidemiology Expert on Spread of Porcine Epidemic Diarrhea Virus.docx MaryKSeville - Fulton Co Planning HMP update.docx Swine Industry Arming With More PED Weapons.docx

Alysse,

Here's the first batch of information I received from the concerned citizens of Ayr Township.

Thanks, Mary K.

Mary K. Seville Fulton County Planning Commission Planning & Mapping Director 219 N. Second St., Suite 102 McConnellsburg, PA 17233 Phone: 717-485-3717 Fax: 717-485-6863 e-mail: mkseville@co.fulton.pa.us Marjorie Palmer Hudson 472 Ravensburg Road McConnellsburg, Pennsylvania 17233 Webstersmill@aol.com

March 31, 2015

Mary Kay Seville Fulton County Planning Commission McConnellsburg, Pennsylvania 17233

RE: Hazard Mitigation Plan – CAFOs.

Mary Kay:

Thank you for providing the revised sections of the draft Hazard Mitigation Plan online within the Fulton County website. The comments following are to identify a lack of oversight in the handling of CAFO manure in the State of Pennsylvania, which results in increased risk to the water, land and air. This affects all citizens, regardless of their proximity to the actual CAFO, or their proximity to the fields where CAFO manure is land-applied.

The EPA delegates authority under the Clean Water Act to the State of Pennsylvania's Department of Environmental Protection (PA DEP). The PA DEP delegates authority to the Pennsylvania State Conservation Commission (PA SCC). The PA SCC delegates authority to local conservation districts, which in Fulton County is the Fulton County Conservation District.

Between the DEP and the PA SCC, the regulations promulgated by the EPA are to be effectively enacted and enforced on a local level.

In order to determine the effectiveness of the Pennsylvania Animal Agriculture Program, the EPA embarked on 'periodic reviews of certain state programs . . . under the Clean Water Act (CWA)'. That Assessment dated February 2015 is attached: *Pennsylvania Animal Agriculture Program Assessment*.

CAFOs generate millions of gallons of manure per site. As the CAFOs often transfer responsibility for manure handling to a Manure Broker, and as the Manure Management Program is effectively a voluntary and self-reporting program, there is ineffective control of the fate and transport of CAFO generated manure. Without control, there is great risk. Please note the observations contained in the following section of the EPA report:

8.6 Manure Management Program – Observations

- Pennsylvania's Manure Management program engages farms with animal numbers below federal CWA NPDES and state regulatory thresholds for CAFOs, and requires a minimum set of BMPs.
- MMPs are not collected or submitted to the Commonwealth or approved by PADEP.
- PADEP does not track the number of operations known to have an MMP.
- The Commonwealth does not have a compliance assurance strategy or sufficient resources to ensure applicable operations are meeting MMP requirements.
- PADEP, SCC, and the CCDs do not have an integrated data system or approach in place for tracking and managing Manure Management program oversight.
- Pennsylvania does not appear to be conducting inspections where MMP compliance is the primary focus of the inspection unless the farm is the subject of a complaint or part of a Regional Agriculture Watershed Assessment Program Initiative.

Pennsylvania Animal Agriculture Program Assessment

The revised section of the Hazard Mitigation Plan notes 'the EPA monitors CAFO sites'. The EPA has delegated authority to the State to monitor the sites. However, the EPA report cites missing and/or ineffective oversight, compliance, and records; all these deficiencies point to lack of protection for the citizens, their air, land and water.

Please revise the following section to reflect the findings of the EPA *Pennsylvania Animal Agriculture Program Assessment*.

The EPA monitors CAFO sites for pollutant control as improperly managed manure and wastewater can negatively impact the environment and public health. Manure and wastewater have the potential to introduce nitrogen and phosphorus, organic matter, sediments, pathogens, heavy metals, hormones, and ammonia to the environment. Potential impacts from any of these pollutants can include excess nutrients in the water (e.g., nitrogen and phosphorus), leading to low levels of dissolved oxygen and fish kills; decomposing organic matter that can contribute to toxic algal blooms; degraded water resources; respiratory problems in workers and local residents; and increased chance of illness through the exposure of wastes and pathogens in drinking water.



Fulton County Hazard Mitigation Plan

4.3.4-5

34

Thank you.

Marjorie Palmer Hudson

Alysse,

I received this e-mail from Marjorie this morning. She's the lady that gave us the packets on Tuesday evening.

From: Marjorie Palmer Hudson [mailto:webstersmill@aol.com] Sent: Thursday, April 02, 2015 9:24 AM To: Mary K. Seville Subject: Hazard Mitigation Plan

Mary K,

As part of the preparation of the cover letter and attached EPA document presented to you at the HMP meeting Tuesday, March 31, 2015, I filed a Right to Know with the Fulton County Conservation District for copies of the Manure Management Plans in Fulton County. The following morning, I received this reply:

Please be advised that the Conservation District is not required to keep records of Manure Management Plans on file. Manure Management Plans are required, by law, to be maintained by the owner/operator of the farming operation where manure is applied, and be readily available when asked for by an enforcement officer.

This equates to no paper trail, no accountability, no avenue for independent confirmation. CAFOs generate millions of gallons of manure/waste per year, can be placed on minimal acreage, can and do transfer the management of the manure to a manure broker.

In Pennsylvania in the existing regulations it appears there are no requirements for regularly reporting the fate and transport of this manure. EPA has documented this deficiency.

As a community at risk, we must advocate for reporting changes for protection of the watershed, the land, and the air, for the overall health of our population. I request stronger language be included in the HMP concerning increased risk due to EPA documented decficiencies in Pennsylvania's 'EPA Report Card'.

Thank you.

Marjorie

Subbio, Tony

From: Sent: To: Cc: Subject:	Adam Miller <amiller@huntingdoncounty.net> Friday, February 06, 2015 2:32 PM Ruth Strait; Dave Cubbison; David Donohue; vbrown@washco-md.net; slee@alleganygov.org Subbio, Tony RE:</amiller@huntingdoncounty.net>
Follow Up Flag:	Follow up
Flag Status:	Completed

Thank you Ruth – I invite you to review our current final draft HMP for any information which you may glean of value for yours.

Best-Adam Huntingdon County Emergency Management Agency 223 Penn Street Huntingdon, PA 16652 Office: (814) 643-6613/6617 Fax: (814) 643-8178 Email: <u>ema@huntingdoncounty.net</u> Website: <u>http://huntingdoncounty.net</u>

From: Ruth Strait [mailto:rstrait@co.fulton.pa.us]
Sent: Friday, February 06, 2015 1:51 PM
To: Dave Cubbison; David Donohue; Adam Miller; vbrown@washco-md.net; slee@alleganygov.org
Cc: Subbio, Tony
Subject:

To Adjoining County Emergency Management Agency Directors:

We are updating the Fulton County Hazard Mitigation Plan (HMP). We will be holding a public meeting to identify possible mitigation actions to include in our HMP. The meeting will be held from 6:30 to 8:00 p.m. on Tuesday, February 17, 2015, in the EOC Conference Room, located in the lower level of the Services for Children Building at 219 N. Second Street here in McConnellsburg. We would really appreciate your input into our county's HMP, so that we might be able to identify actions that can help both of our counties.

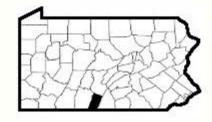
A website has been set up for the project and additional information can be found at <u>www.fultonhmp.com</u>. Please let me know if you have any questions.

Ruth

Ruth A. Strait Fulton County EMA/911 Director 219 N Second St., Suite 106 McConnellsburg, PA 17233







Welcome to the official county government website of Fulton County, Pennsylvania. This website is designed to assist you with your informational needs and to more efficiently provide governmental services.

The Courthouse at 201 North Second Street was the first county office building built in the county seat of McConnellsburg. All other county government buildings are located in McConnellsburg within easy walking distance of the Courthouse.



Links

2015 Proposed Budget Historical Documents Open Records/Right to Know Online Land Records Recycling: Electronics - Other Prescription Drug Discount Program Elections & Voter Registration



Video Tour of Fulton County		
Welcome	Healthcare & Senior Services	
Quality of Life	Business & Industry	
Real Estate & Relocation		A TA
Education		

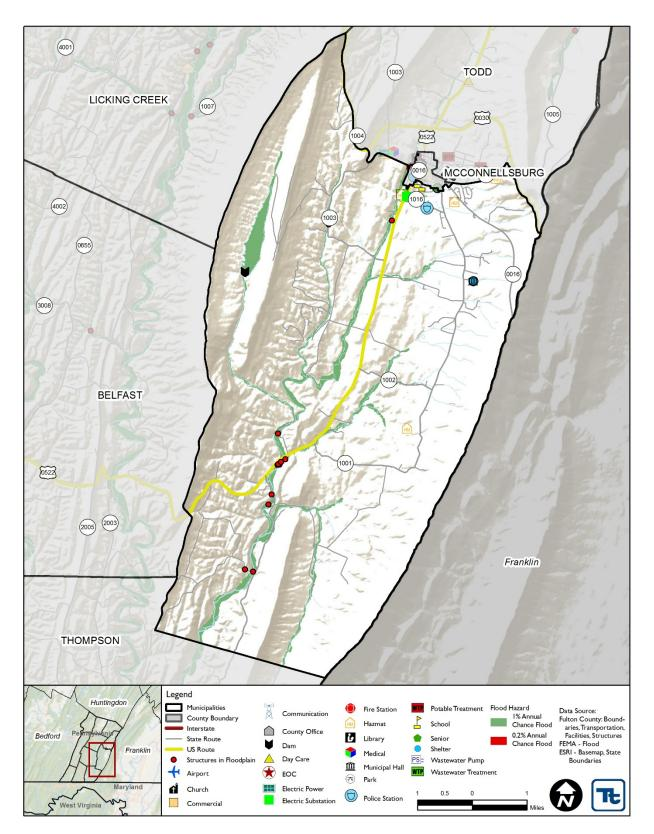
© 2015 County of Fulton, PA - Terms of Use - Privacy Policy - Open Records/Right to Know

Fulton County Floodplain Maps

This section includes the municipal floodplain maps used in the preparation of the Fulton County HMP.

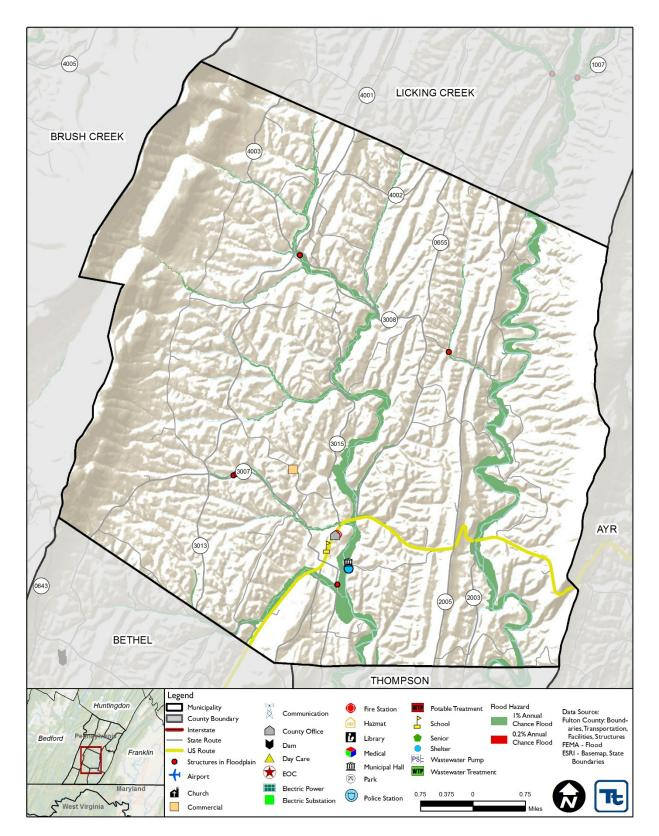


Ayr Township



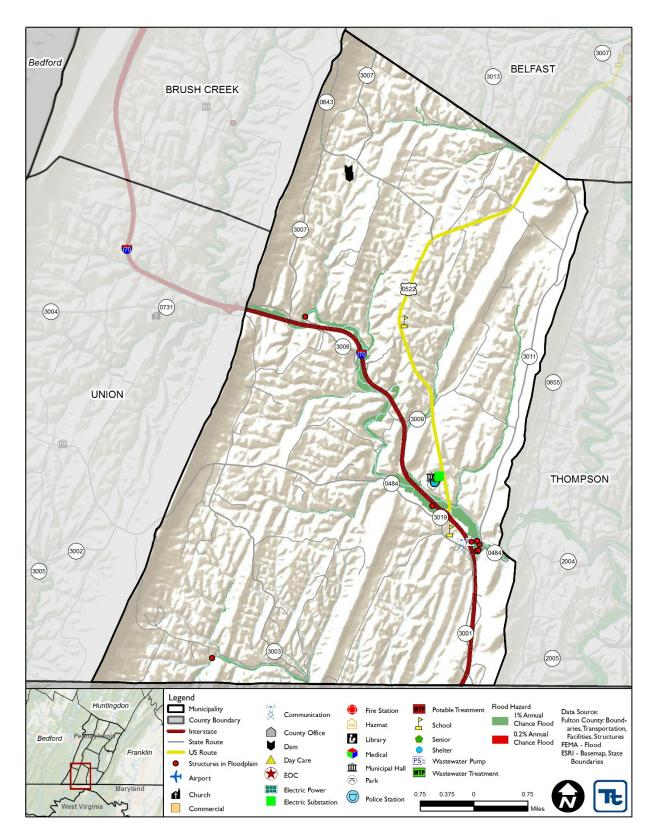


Belfast Township





Bethel Township





VALLEY-HI 0030 LICKING CREEK (4001) (4003) Bedford (4002) 3008 BELFAST (3015) 0522 3013 643 m 3007 3011 BETHEL 3007 Legend Huntingdon Municipality Potable Treatment Flood ۱ Fire Station WTP Data Source: Data Source: Fulton County: Bound-aries, Transportation, Facilities, Structures FEMA - Flood ESRI - Basemap, State Boundaries × Communication I% Annual Chance Flood County Boundary 1 Hazmat School Interstate County Office 0.2% Annual Chance Flood i Library ۲ Senior Bedfor State Route M Dam Shelter US Route + Medical Franklin

Day Care

Electric Power

Electric Substation

🗩 EOC

血

 $\overline{\mathcal{T}}$ Park

Municipal Hall

Police Station

Structures in Floodplain

PS=

WTP

Wastewater Pump

0.5

Wastewater Treatment

Brush Creek Township



2

West Virginia

Maryland

m

•

🕂 Airport

f Church

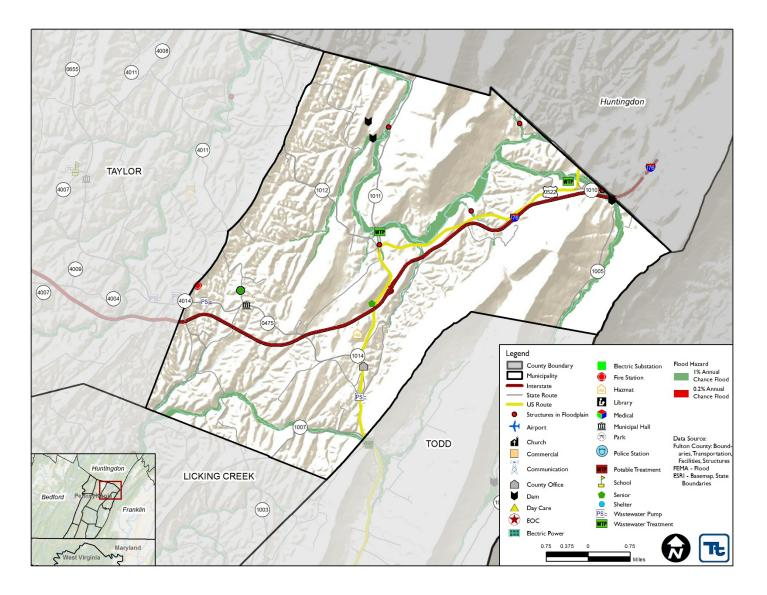
Commercial

0655

(2003

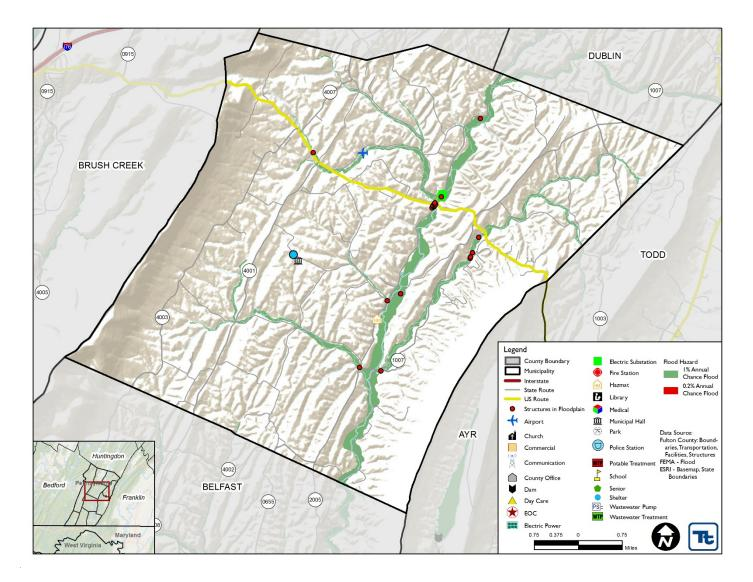
(2005)

Dublin Township

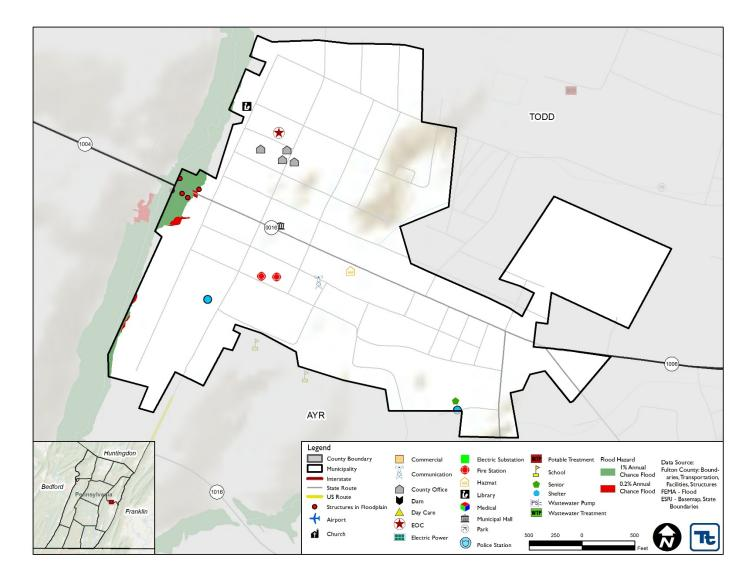




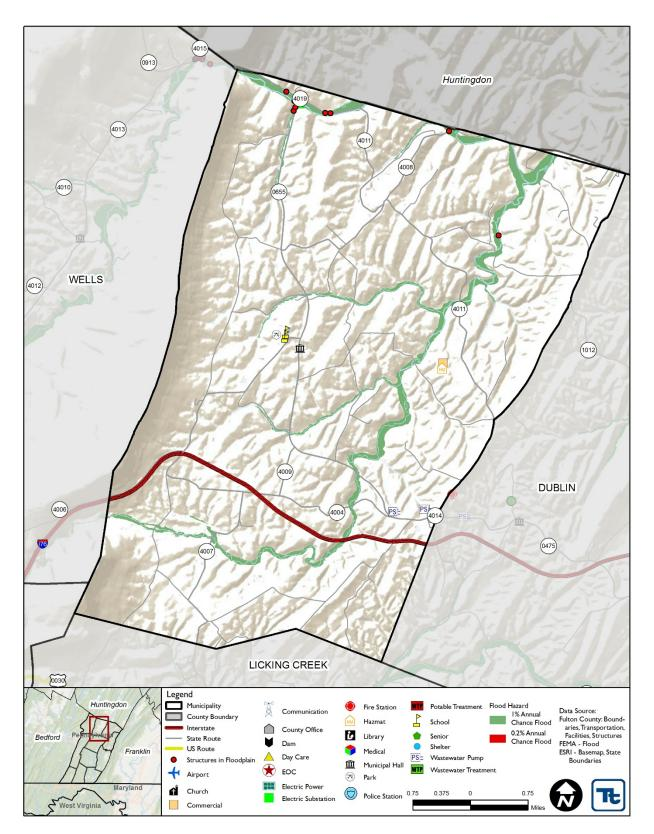
Licking Creek Township



McConnellsburg Borough

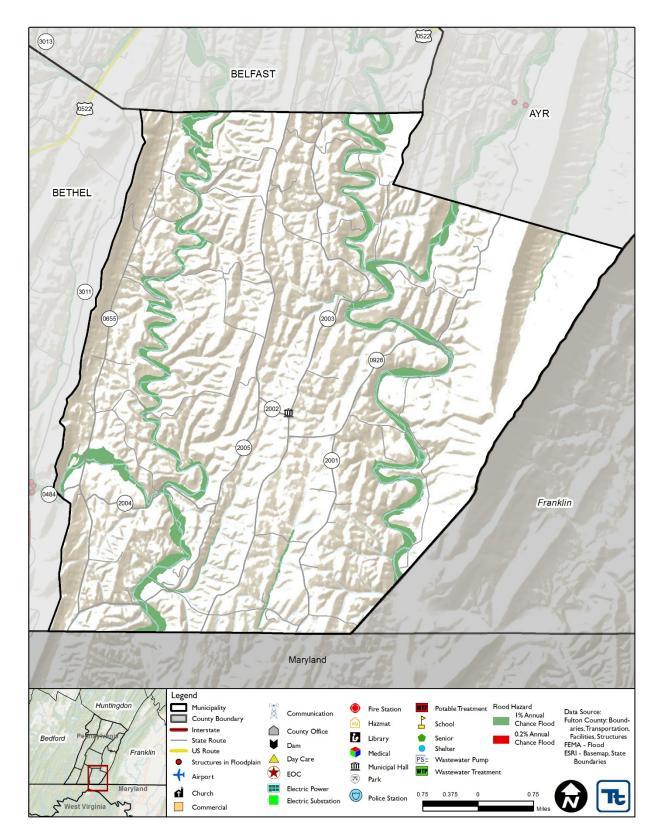


Taylor Township



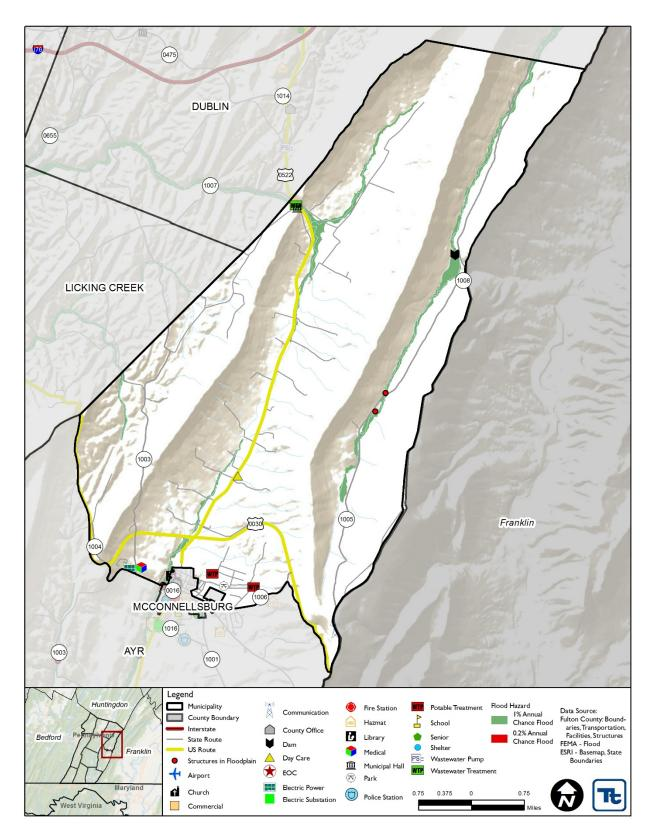


Thompson Township



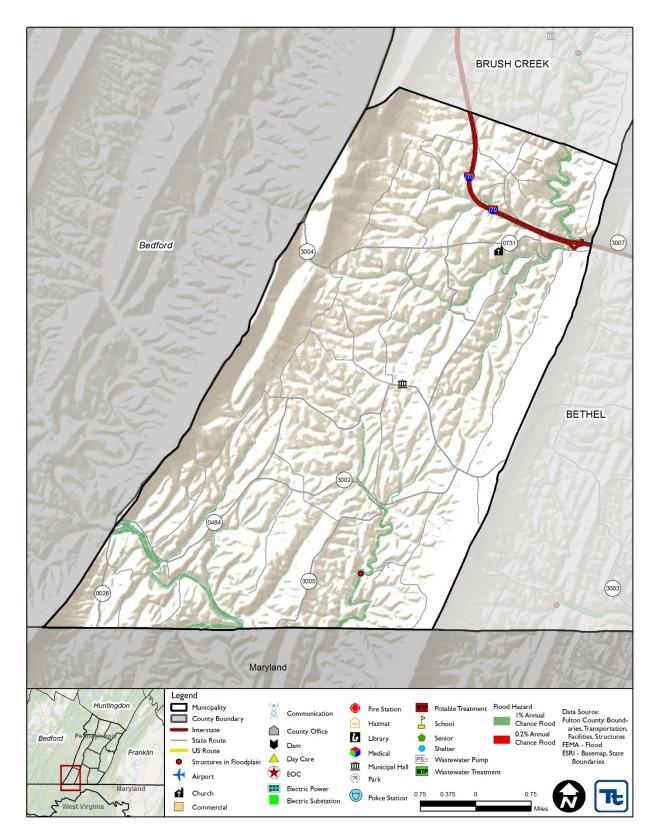


Todd Township



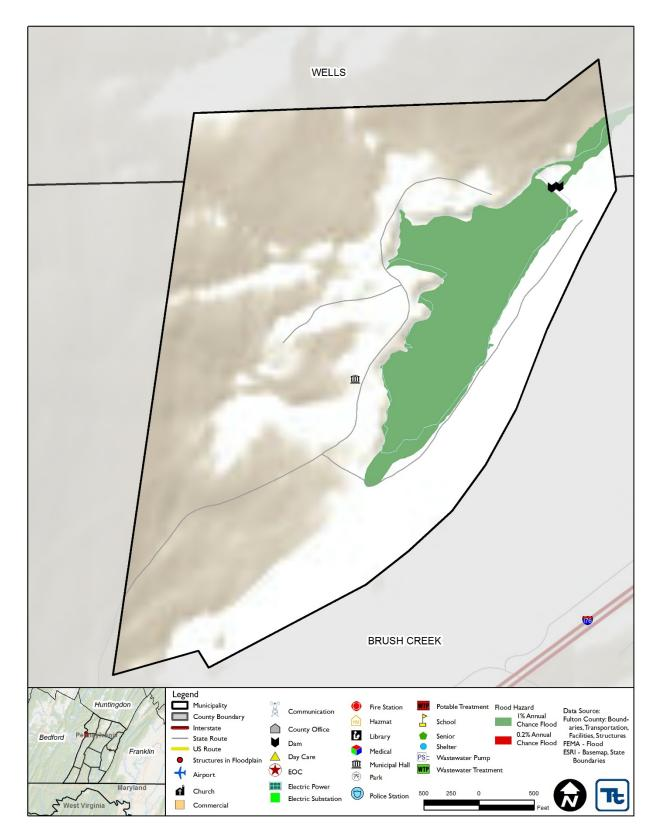


Union Township



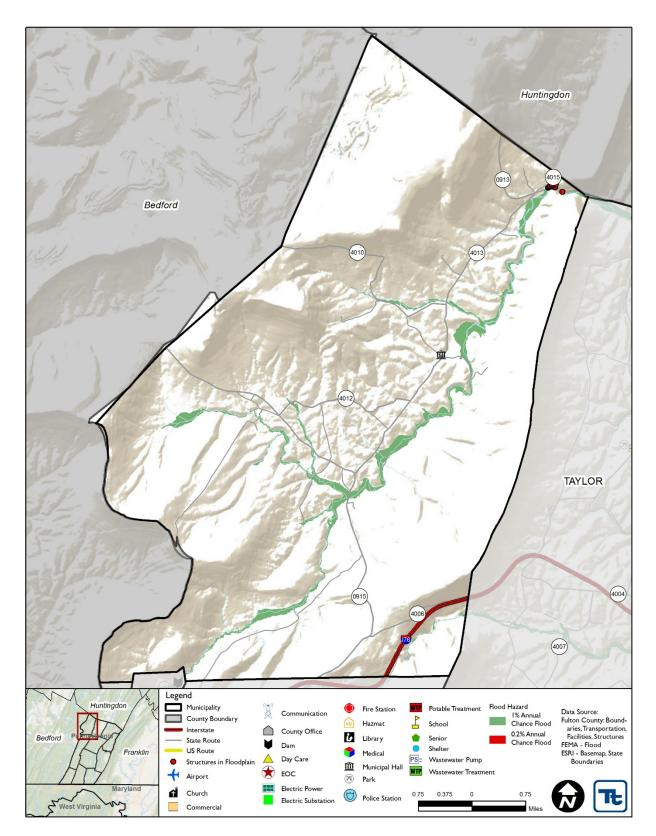


Valley-Hi Borough





Wells Township





Adoption Resolutions

County and municipal adoption resolutions will be included in this section upon receipt of the Federal Emergency Management Agency (FEMA) Approval Pending Adoption (APA) status. Please refer to Section 8 for additional information on plan adoption procedures.

A sample resolution to be used by the County and its jurisdictions is provided on the following pages and in Section 8.



Fulton County Hazard Mitigation Plan County Adoption Resolution

Resolution No.

Fulton County, Pennsylvania

WHEREAS, the municipalities of Fulton County, Pennsylvania, are most vulnerable to natural and human-made hazards which may result in loss of life and property, economic hardship, and threats to public health and safety, and

WHEREAS, Section 322 of the Disaster Mitigation Act of 2000 (DMA 2000) requires state and local governments to develop and submit for approval to the President a mitigation plan that outlines processes for identifying their respective natural hazards, risks, and vulnerabilities, and

WHEREAS, Fulton County acknowledges the requirement of Section 322 of DMA 2000 to have an approved Hazard Mitigation Plan as a prerequisite to receiving post-disaster Hazard Mitigation Grant Program funds, and

WHEREAS, the Fulton County Hazard Mitigation Plan has been developed by the Fulton County Planning Commission and the Fulton County Emergency Management Agency/911 in cooperation with other County departments, local municipal officials, and the citizens of Fulton County, and

WHEREAS, a public involvement process consistent with the requirements of DMA 2000 was conducted to develop the Fulton County Hazard Mitigation Plan, and

WHEREAS, the Fulton County Hazard Mitigation Plan recommends mitigation activities that will reduce losses to life and property affected by both natural and human-made hazards that face the County and its municipal governments,

NOW THEREFORE BE IT RESOLVED by the governing body for the County of Fulton that:

- The 2015 Fulton County Hazard Mitigation Plan is hereby adopted as the official Hazard Mitigation Plan of the County, and
- The respective officials and agencies identified in the implementation strategy of the 2015 Fulton County Hazard Mitigation Plan are hereby directed to implement the recommended activities assigned to them.

ADOPTED, this day of	of, 2015
ATTEST:	FULTON COUNTY COMMISSIONERS
	By
	By
	By



Fulton County Hazard Mitigation Plan Municipal Adoption Resolution

Resolution No. ___

< Municipality Name>, Fulton County, Pennsylvania

WHEREAS, the *<Municipality Name>*, Fulton County, Pennsylvania, is most vulnerable to natural and human-made hazards which may result in loss of life and property, economic hardship, and threats to public health and safety, and

WHEREAS, Section 322 of the Disaster Mitigation Act of 2000 (DMA 2000) requires state and local governments to develop and submit for approval to the President a mitigation plan that outlines processes for identifying their respective natural hazards, risks, and vulnerabilities, and

WHEREAS, the *<Municipality Name>* acknowledges the requirement of Section 322 of DMA 2000 to have an approved Hazard Mitigation Plan as a prerequisite to receiving post-disaster Hazard Mitigation Grant Program funds, and

WHEREAS, the Fulton County Hazard Mitigation Plan has been developed by the Fulton County Planning Commission and the Fulton County Emergency Management Agency/911 in cooperation with other County departments, and officials and citizens of *<Municipality Name>*, and

WHEREAS, a public involvement process consistent with the requirements of DMA 2000 was conducted to develop the Fulton County Hazard Mitigation Plan, and

WHEREAS, the Fulton County Hazard Mitigation Plan recommends mitigation activities that will reduce losses to life and property affected by both natural and human-made hazards that face the County and its municipal governments,

NOW THEREFORE BE IT RESOLVED by the governing body for the <Municipality Name>:

- The 2015 Fulton County Hazard Mitigation Plan is hereby adopted as the official Hazard Mitigation Plan of the *<Municipality Name>*, and
- The respective officials and agencies identified in the implementation strategy of the 2015 Fulton County Hazard Mitigation Plan are hereby directed to implement the recommended activities assigned to them.

ADOPTED, this day of	of, 2015
ATTEST:	< MUNICIPALITY NAME>
	Ву
	Ву
	By



Municipality(ies):	Action
Action Number:	
Action Number.	
Location (address, lat/long)	
Mitigation Technique	
Category	
Hazard(s) Addressed	
Priority (High, Medium,	
Low)	
Estimated Cost	
Potential Funding Streams	
Timeline	
Lead Agency/Department	
Support Agency(ies)/	
Department(s)	
	Project Point of Contact
Name	
Title	
Agency/Department	
Phone	
E-mail	

- <u>Local Plans and Regulations (LPR)</u> These actions include government authorities, policies or codes that influence the way land and buildings are being developed and built.
- <u>Structure and Infrastructure Project (SIP)</u> These actions involve (1) modifying existing structures and infrastructure to protect them from a hazard, or (2) removing them from a hazard area. This could apply to public or private structures as well as critical facilities and infrastructure. This type of action also includes projects to construct manmade structures to reduce the impact of hazards.
- <u>Natural Systems Protection (NSP)</u> These are actions that minimize damage and losses, and also preserve or restore the functions of natural systems.
- <u>Education and Awareness Programs (EAP)</u> These are actions to inform and educate citizens, elected officials, and property owners about hazards and potential ways to mitigate them. These actions may also include participation in national programs, such as StormReady and Firewise Communities.

Costs:

If an estimated cost is known, please provide or use the following ranges: $Low = \langle \$10,000$ Medium = \$10,000 to \$100,000 $High = \rangle \$100,000$

If costs have not been estimated, please use the following categories:

OG = On-going program

Low	Possible to fund under existing existing on-going program.	ng budget. Project is part of, or can be part of, an
Medium	Could budget for under exist	ing work plan, but would require a et or a budget amendment, or the cost of the
High	project would have to be spre Would require an increase in	ead over multiple years. The revenue via an alternative source (i.e., bonds, The ment. Existing funding levels are not adequate to
Timeline:	Short Term = 1 to 5 years	Long-Term= 5 years or greater

DOF = *Depending on funding*



Mitigation Action Summary Table

	Municipalities												
Actions	Fulton County	Ayr Township	Belfast Township	Bethel Township	Brush Creek Township	Dublin Township	Licking Creek Township	McConnellsburg	Taylor Township	Thompson Township	Todd Township	Union Township	Wells Township
FC-1: Develop and conduct refresher courses and trainings for citizens involved with former County Community Emergency Response Team (CERT) and Citizen Corps. Sample supplemental activities could include website, e-blast, and flyers to advertise opportunities.	X	X	X	X	Х	X	Х	Х	х	X	X	X	X
FC-2: Begin the process to review and revise existing subdivision and land development regulations to minimize flood risk, subsidence/sinkhole risk, and other hazard risks as appropriate. This effort may be multi-municipal/regional, as interest and priorities allow. County can consider public outreach activities (newsletters, e-blasts, and public presentations) to demonstrate inclusiveness, transparency, and multi-municipal/regional collaboration.	X	X	X	X	X	X	X	X	X	X	X	X	X
 FC-3: Develop and implement an enhanced all-hazards, public outreach / education / mitigation information program on natural hazard risks and a non-technical explanation of what residents can do in the way of mitigation and preparedness, including flood insurance. This effort would be a multi-media campaign that may range from bill inserts, to flyers, posters, public service announcements, social media, tri-fold brochures, and event booths. Outreach will target vulnerable populations and will be modular in size, scale, 	V	V	V	V	V	V	V	V	V	X	V	V	V
 and reach. FC-4: Encourage cross-training of existing personnel or utilize County personnel resources, as timing and funding permit, to enhance local administrative and technical ability. Areas for further professional development may include planning expertise, floodplain administration, hazard/risk management, grant writing and funding, and cost/benefit analysis. 	X	X	X	X	X	X	X	X	X	X	X	X	X
FC-5: Evaluate the need for a voluntary animal waste/manure/fertilizer self-reporting program for farmers, Concentrated Animal Feeding Operation (CAFO) facilities, and other relevant organizations to utilize so that the County can more accurately estimate	X	X	X	X	Х	Х	Х	Х	X	х	Х	Х	X



	Municipalities												
Actions	Fulton County	Ayr Township	Belfast Township	Bethel Township	Brush Creek Township	Dublin Township	Licking Creek Township	McConnellsburg	Taylor Township	Thompson Township	Todd Township	Union Township	Wells Township
 the amount of hazardous biological waste transported through the County and so that additional mitigation/safety measures may be implemented, if necessary. This initiative can be completed through the development of educational materials and speakers from the National Fish and Wildlife Foundation, EPA, and Chesapeake Bay Foundation, with a targeted focus to Farm Bureau, Grange and Conservation Districts. 													
 FC-6: Create and maintain a web-based inventory of the County's special needs population to strengthen emergency response and evacuation operations. As part of this effort, the County will disseminate outreach/education materials to explain the benefits of the program, as well as its voluntary and confidential nature. Outreach will be targeted at senior centers, intermediate units, healthcare providers, and faith-based organizations interfacing with these populations. 	X	Х	Х	X	X	X	Х	Х	Х	Х	X	X	X
FC-7: Ensure all applicable private industrial, commercial, and public utility service providers have a current Environmental Emergency Response Plan per the Federal Clean Water Act the Pennsylvania Clean Streams Law (35 P.S. §§691.1-691.1001), the Pennsylvania Solid Waste Management Act, the Pennsylvania Storage Tank Act, the Oil Pollution Act and regulations promulgated thereunder.	X	X	X	X	X	X	X	X	X	X	X	X	X
 FC-8: Strengthen the County's domestic animal health surveillance by familiarizing the Fulton County agricultural community with the list of reportable diseases and conditions related to animal health per the Office of International Epizootics (OIE) and the Pennsylvania Domestic Animal Act (Act 100 of 1996). Outreach would be targeted at organizations such as the PSU Cooperation Extension service, Grange Halls, CAFOs, feed and farm supply vendors, the Farm Bureau, Rural Electric Cooperatives and other farm cooperatives, and veterinary practices. 	X	X	X	X	X	x	x	x	x	x	x	x	X
FC-9: Work with the County's agricultural community to develop and implement the County Animal Response Team (CART) to strengthen the County's comprehensive emergency management program.	X	X	X	X	X	X	X	X	X	X	X	X	X



	Municipalities												
Actions	Fulton County	Ayr Township	Belfast Township	Bethel Township	Brush Creek Township	Dublin Township	Licking Creek Township	McConnellsburg	Taylor Township	Thompson Township	Todd Township	Union Township	Wells Township
Outreach would be targeted at organizations such as the PSU Cooperation Extension service, Grange Halls, CAFOs, feed and farm supply vendors, the Farm Bureau, Rural Electric Cooperatives and other farm cooperatives, and veterinary practices.													
 FC-10: Collaborate with the DEP Bureau of Radiation Protection to ensure the State's Radon Awareness Campaign and public service announcements are disseminated throughout Fulton County. This could include collateral and website development/links, County public service announcements, and social media development. FC-11: Obtain an engineering study to redesign the intersection at Taylor Rd and 	X	X	X	X	X	X	X	X	X	X	X	X	x
Waterfall Rd in Dublin Township. Currently, emergency vehicles have difficulty making the turn at this intersection.						X							
FC-12: Research corrective action needed to improve the condition of Tannery Rd. Bridge in Dublin Township, and implement, if feasible.						Х							
FC-13: Research corrective action to prevent flooding of Park Rd. in Dublin Township, and implement, if feasible.						X							
FC-14: In Belfast Township, cut the bank back at 278 Black Bear Road to improve sight distance.			Х										
FC-15: In Union Township, continue to pursue political channels and collaboration with state agencies (e.g., PennDOT) to study and maintain the slide area on T-366 (Old 126).												х	
FC-16: In Ayr Township, identify and implement response to manage stormwater runoff along Route 16, from True Value to Citgo Station.		X											
FC-17: Conduct workshops and training for municipal officials on the benefits of land use regulations to protect new and existing structures and infrastructure.	X	X	Х	X	х	X	х	X	х	х	х	х	X
FC-18: Conduct, sponsor, or facilitate grant writing trainings for municipal officials and other relevant personnel.	Х	X	Х	Х	Х	Х	Х	Х	Х	Х	Х	Х	Х
FC-19: Replace three tiles on Johnstons Drive, in Todd Township, with one squash tile.											Х		
FC-20: Construct a bridge on Creek Road (T-388) in Licking Creek Township over the Creek fording.							Х						
FC-21: Increase visibility at the intersection of Great Cove Road (US-522) and Alpine Road in Bethel Township.				Х									



	Municipalities												
Actions	Fulton County	Ayr Township	Belfast Township	Bethel Township	Brush Creek Township	Dublin Township	Licking Creek Township	McConnellsburg	Taylor Township	Thompson Township	Todd Township	Union Township	Wells Township
FC-22: Increase visibility at the intersection of Great Cove Road (US-522) and Bethel				v									
Church Road in Bethel Township FC-23: Increase visibility at the intersection of State Route 643 and Spring Road in				X									
Bethel Township.				Х									
FC-24: Increase visibility at the intersection of Stoney Break Road and Black Oak Road in Bethel Township.				х									
FC-25: Increase visibility at the intersection of Buck Valley Road and Mays Chapel				Λ									
Road in Bethel Township.				Х									
 FC-26: Comply with floodplain ordinance regulations by continuing to obtain information on existing and proposed new structures in the areas with the highest relative vulnerability to determine the best property protection methods. The following information should be obtained: Lowest-floor elevation Number of stories Presence of a basement Market and/or replacement value 													
The County and Fulton County Conservation District will support municipalities and	X	v	v	х	v	v	v	х	v	v	v	х	v
provide training/education for floodplain managers, as needed. FC-27: Comply with floodplain ordinance regulations by continuing to obtain information for all existing and proposed new structures in the 1% chance floodplain to determine the best property protection methods to promote with individual property owners.	Χ	X	X	Λ	X	X	X	Λ	X	X	X	Λ	X
The County and Fulton County Conservation District will support municipalities and provide training/education for floodplain managers, as needed.	x	Х	x	Х	х	Х	Х	x	х	Х	Х	Х	x
FC-28: Comply with floodplain ordinance and building code regulations by requiring anchor straps and improved roofing shingles on new and existing manufactured homes and residences of the County.	X	X	X	X	X	X	X	X	X	X	X	X	X



	Municipalities												
Actions	Fulton County	Ayr Township	Belfast Township	Bethel Township	Brush Creek Township	Dublin Township	Licking Creek Township	McConnellsburg	Taylor Township	Thompson Township	Todd Township	Union Township	Wells Township
The County and Fulton County Conservation District will support municipalities and provide training/education for floodplain managers, as needed.													
FC-29: Establish a Firewise Program in the County, especially around the Meadow Grounds Lake, Cowans Gap State Park, and Breezewood Park. Part of this initiative could include visual development of impacted areas, public service announcements, and educational outreach to farmers, hunters, campers, hikers, school children, and homeowners in the Wildland-Urban Interface.	X	X	X	X	X	X	X	X	X	X	X	X	X
FC-30: Identify and apply for funding to enhance the County's radio system.	Х	Х	Х	Х	Х	Х	Х	Х	Х	Х	Х	Х	Х
FC-31: Identify and apply for funding to upgrade emergency responders' radio equipment.	X	X	X	X	X	X	x	Х	x	х	Х	х	X
FC-32: Install dry hydrant locations along PA-655 to assist the Needmore Fire Company.	Х	Х	х	Х	X	x	X	X	X	X	Х	X	X
FC-33: Protect natural wetlands that may absorb floodwaters. The benefits of this action would be described in other collateral developed for related initiatives.	x	х	Х	X	х	х	х	х	х	х	Х	х	X
FC-34: Implement programs deemed necessary by the Conservation District.	Х	Х	Х	Х	Х	Х	Х	Х	Х	Х	Х	Х	Х
FC-35: Coordinate with the conservation and extension offices to provide education and training to emergency responders, managers, and municipal officials. Topic focuses could include modules from the Emergency Operations Plan, Crisis Communications, volunteer management, and recovery/resilience strategies.	X	X	X	X	X	X	X	Х	X	X	X	X	X
FC-36: Encourage major employers and other facilities to participate in the secondary StormReady programs. Such encouragement could occur through digital and print collateral, personal outreach, and speaking events at local service organizations (e.g., Rotary or Chamber events).	X	X	X	X	X	X	X	X	X	X	X	X	X
FC-37: Seek relevant input from all departments during the pre-impact, impact, and post-impact phases of an emergency.	x	x	X	X	х	X	х	х	х	х	Х	х	X
FC-38: Identify and fill gaps in information needed to conduct vulnerability analysis in hazard areas.	X	х	X	х	X	X	х	х	х	х	Х	х	X
FC-39: Evaluate existing road capacity with concern to increased truck and other traffic on local roads, and implement road improvements, as applicable.	X	X	Х	Х	X	X	х	х	х	х	Х	х	X



	Municipalities												
Actions	Fulton County	Ayr Township	Belfast Township	Bethel Township	Brush Creek Township	Dublin Township	Licking Creek Township	McConnellsburg	Taylor Township	Thompson Township	Todd Township	Union Township	Wells Township
FC-40: In Thompson Township, upgrade and realign the intersection of Dent Road (T- 343) and Timber Ridge Road (S.R. 2005) to allow for the passage of emergency vehicles.	Х									х			
FC-41: In Taylor Township, conduct road improvements on Davis Lane (T-423).	Х								Х				
FC-42: In Taylor Township, conduct intersection improvements and cut the bank back at Frick Road and Waterfall Road.	Х								Х				
FC-43: In Union Township, conduct intersection improvements at Harmonia Road (S.R. 3002) and Lehman Road (T-308).	X											Х	
FC-44: In Union Township, conduct intersection improvements at Harmonia Road (S.R. 3002) and Stahle Road (T-314).	X											Х	
FC-45: In Dublin Township, conduct intersection improvements at Waterfall Road (S.R. 475) and Battle Ridge Road (T-426).	X					Х							
FC-46: In Ayr Township, identify correction actions on Great Cove Road (S.R. 522) by Whipporwill Lane to alleviate transportation accidents and dangerous bus stop conditions to road curve.	X	X											
FC-47: In Taylor Township, identify and coordinate with PennDOT to implement infrastructure improvements to the two state bridges along 655 between Waterfall Road and Hustontown.	Х								Х				
FC-48: In Thompson Township, replace the corrugated metal culvert carrying West Orchard Road (T-305) over Ditch Run.	х									Х			
FC-49: In Union Township, maintain and upgrade Bridge No. 3 on Zachs Ridge Road (T-330), as needed.	X											X	



Municipality(ies):	Action
Fulton County, Ayr Township, Belfast Township, Bethel Township, Brush Creek Township, Dublin Township, Licking Creek Township, McConnellsburg Borough, Taylor Township, Thompson Township, Todd Township, Union Township, Wells Township Action Number: FC-1	Develop and conduct refresher courses and trainings for citizens involved with former County Community Emergency Response Team (CERT) and Citizen Corps. Sample supplemental activities could include website, e-blast, and flyers to advertise opportunities.
PC-1	
Location (address, lat/long)	Countywide
Mitigation Technique Category	EAP
Hazard(s) Addressed	All
Priority (High, Medium, Low)	Medium
Estimated Cost	Low
Potential Funding Streams	FEMA, State, County
Timeline	OG
Lead Agency/Department	County EMA/9-1-1
Support Agency(ies)/ Department(s)	Municipalities
	Project Point of Contact
Name	Ruth Strait
Title	Director
Agency/Department	Fulton County EMA/9-1-1
Phone	717-485-3201
E-mail	<u>rstrait@co.fulton.pa.us</u>

- <u>Local Plans and Regulations (LPR)</u> These actions include government authorities, policies or codes that influence the way land and buildings are being developed and built.
- <u>Structure and Infrastructure Project (SIP)</u> These actions involve (1) modifying existing structures and infrastructure to protect them from a hazard, or (2) removing them from a hazard area. This could apply to public or private structures as well as critical facilities and infrastructure. This type of action also includes projects to construct manmade structures to reduce the impact of hazards.
- <u>Natural Systems Protection (NSP)</u> These are actions that minimize damage and losses, and also preserve or restore the functions of natural systems.
- <u>Education and Awareness Programs (EAP)</u> These are actions to inform and educate citizens, elected officials, and property owners about hazards and potential ways to mitigate them. These actions may also include participation in national programs, such as StormReady and Firewise Communities.

Costs:

If an estimated cost is known, please provide or use the following ranges: $Low = \langle \$10,000$ Medium = \$10,000 to \$100,000 $High = \rangle \$100,000$

If costs have not been estimated, please use the following categories:

Low	Possible to fund under existing existing on-going program.	g budget. Project is part of, or can be part of, an
Medium	Could budget for under existin	ng work plan, but would require a
	reapportionment of the budge project would have to be sprea	t or a budget amendment, or the cost of the address of or a budget amendment, or the cost of the
High	Would require an increase in	revenue via an alternative source (i.e., bonds, ment. Existing funding levels are not adequate to
neline:	Short Term = 1 to 5 years	Long-Term= 5 years or greater

Timeline:	Short Term $= 1$ to 5 years	Long-Term= 5 years or grea
	OG = On-going program	DOF = Depending on funding



Municipality(ies):	Action
Fulton County, Ayr Township, Belfast Township, Bethel Township, Brush Creek Township, Dublin Township, Licking Creek Township, McConnellsburg Borough, Taylor Township, Thompson Township, Todd Township, Union Township, Wells Township Action Number: FC-2	Begin the process to review and revise existing subdivision and land development regulations to minimize flood risk, subsidence/sinkhole risk, and other hazard risks as appropriate. This effort may be multi-municipal/regional, as interest and priorities allow. County can consider public outreach activities (newsletters, e-blasts, and public presentations) to demonstrate inclusiveness, transparency, and multi-municipal/regional collaboration.
Location (address, lat/long)	Countywide
Mitigation Technique Category	LPR
Hazard(s) Addressed	Flood, Subsidence/Sinkhole, Dam Failure, Environmental Hazards, Earthquake, Landslide, Transportation Accident
Priority (High, Medium, Low)	High
Estimated Cost	Medium
Potential Funding Streams	FEMA HMGP, State, County, Municipal
Timeline	Short Term
Lead Agency/Department	County Planning
Support Agency(ies)/ Department(s)	County EMA/9-1-1, Municipalities
	Project Point of Contact
Name	Mary K. Seville
Title	Director
Agency/Department	Fulton County Planning Commission
Phone	717-485-3717
E-mail	mkseville@co.fulton.pa.us

- <u>Local Plans and Regulations (LPR)</u> These actions include government authorities, policies or codes that influence the way land and buildings are being developed and built.
- <u>Structure and Infrastructure Project (SIP)</u> These actions involve (1) modifying existing structures and infrastructure to protect them from a hazard, or (2) removing them from a hazard area. This could apply to public or private structures as well as critical facilities and infrastructure. This type of action also includes projects to construct manmade structures to reduce the impact of hazards.
- <u>Natural Systems Protection (NSP)</u> These are actions that minimize damage and losses, and also preserve or restore the functions of natural systems.
- <u>Education and Awareness Programs (EAP)</u> These are actions to inform and educate citizens, elected officials, and property owners about hazards and potential ways to mitigate them. These actions may also include participation in national programs, such as StormReady and Firewise Communities.

Costs:

If an estimated cost is known, please provide or use the following ranges: $Low = \langle \$10,000$ Medium = \$10,000 to \$100,000 $High = \rangle \$100,000$

If costs have not been estimated, please use the following categories:

Low	Possible to fund under existing existing on-going program.	g budget. Project is part of, or can be part of, an
Medium	Could budget for under existin	ng work plan, but would require a
	reapportionment of the budge project would have to be sprea	t or a budget amendment, or the cost of the address of or a budget amendment, or the cost of the
High	Would require an increase in	revenue via an alternative source (i.e., bonds, ment. Existing funding levels are not adequate to
neline:	Short Term = 1 to 5 years	Long-Term= 5 years or greater

Timeline:	Short Term $= 1$ to 5 years	Long-Term= 5 years or grea
	OG = On-going program	DOF = Depending on funding



Municipality(ies):	Action
Fulton County, Ayr Township, Belfast Township, Bethel Township, Brush Creek Township, Dublin Township, Licking Creek Township, McConnellsburg Borough, Taylor Township, Thompson Township, Todd Township, Union Township, Wells Township Action Number: FC-3	 Develop and implement an enhanced all-hazards, public outreach / education / mitigation information program on natural hazard risks and a non-technical explanation of what residents can do in the way of mitigation and preparedness, including flood insurance. This effort would be a multi-media campaign that may range from bill inserts, to flyers, posters, public service announcements, social media, tri-fold brochures, and event booths. Outreach will target vulnerable populations and will be modular in size, scale, and reach.
10-5	
Location (address, lat/long)	Countywide
Mitigation Technique Category	EAP
Hazard(s) Addressed	All
Priority (High, Medium, Low)	Medium
Estimated Cost	Low
Potential Funding Streams	FEMA, State, County
Timeline	OG
Lead Agency/Department	County EMA/9-1-1
Support Agency(ies)/ Department(s)	County Planning, Municipalities
	Project Point of Contact
Name	Ruth Strait
Title	Director
Agency/Department	Fulton County EMA/9-1-1
Phone E mail	717-485-3201
E-mail	rstrait@co.fulton.pa.us

- <u>Local Plans and Regulations (LPR)</u> These actions include government authorities, policies or codes that influence the way land and buildings are being developed and built.
- <u>Structure and Infrastructure Project (SIP)</u> These actions involve (1) modifying existing structures and infrastructure to protect them from a hazard, or (2) removing them from a hazard area. This could apply to public or private structures as well as critical facilities and infrastructure. This type of action also includes projects to construct manmade structures to reduce the impact of hazards.
- <u>Natural Systems Protection (NSP)</u> These are actions that minimize damage and losses, and also preserve or restore the functions of natural systems.
- <u>Education and Awareness Programs (EAP)</u> These are actions to inform and educate citizens, elected officials, and property owners about hazards and potential ways to mitigate them. These actions may also include participation in national programs, such as StormReady and Firewise Communities.

Costs:

If an estimated cost is known, please provide or use the following ranges: $Low = \langle \$10,000$ Medium = \$10,000 to \$100,000 $High = \rangle \$100,000$

If costs have not been estimated, please use the following categories:

Low	Possible to fund under existing existing on-going program.	g budget. Project is part of, or can be part of, an
Medium	Could budget for under existin	ng work plan, but would require a
	reapportionment of the budge project would have to be sprea	t or a budget amendment, or the cost of the address of one and over multiple years.
High	1	revenue via an alternative source (i.e., bonds, ment. Existing funding levels are not adequate to d project.
neline:	Short Term = 1 to 5 years	Long-Term= 5 years or greater

Timeline:	Short Term $= 1$ to 5 years	Long-Term= 5 years or grea
	OG = On-going program	DOF = Depending on funding



Municipality(ies):	Action
Fulton County, Ayr Township, Belfast Township, Bethel Township, Brush Creek Township, Dublin Township, Licking Creek Township, McConnellsburg Borough, Taylor Township, Thompson Township, Todd Township, Union Township, Wells Township Action Number: FC-4	Encourage cross-training of existing personnel or utilize County personnel resources, as timing and funding permit, to enhance local administrative and technical ability. Areas for further professional development may include planning expertise, floodplain administration, hazard/risk management, grant writing and funding, and cost/benefit analysis.
PC-4	
Location (address, lat/long)	Countywide
Mitigation Technique Category	EAP
Hazard(s) Addressed	All
Priority (High, Medium, Low)	Medium
Estimated Cost	Low
Potential Funding Streams	FEMA, State, County
Timeline	OG
Lead Agency/Department	County EMA/9-1-1, County Planning
Support Agency(ies)/ Department(s)	Municipalities
	Project Point of Contact
Name	Ruth Strait
Title	Director
Agency/Department	Fulton County EMA/9-1-1
Phone E mail	717-485-3201
E-mail	rstrait@co.fulton.pa.us

- <u>Local Plans and Regulations (LPR)</u> These actions include government authorities, policies or codes that influence the way land and buildings are being developed and built.
- <u>Structure and Infrastructure Project (SIP)</u> These actions involve (1) modifying existing structures and infrastructure to protect them from a hazard, or (2) removing them from a hazard area. This could apply to public or private structures as well as critical facilities and infrastructure. This type of action also includes projects to construct manmade structures to reduce the impact of hazards.
- <u>Natural Systems Protection (NSP)</u> These are actions that minimize damage and losses, and also preserve or restore the functions of natural systems.
- <u>Education and Awareness Programs (EAP)</u> These are actions to inform and educate citizens, elected officials, and property owners about hazards and potential ways to mitigate them. These actions may also include participation in national programs, such as StormReady and Firewise Communities.

Costs:

If an estimated cost is known, please provide or use the following ranges: $Low = \langle \$10,000$ Medium = \$10,000 to \$100,000 $High = \rangle \$100,000$

If costs have not been estimated, please use the following categories:

Low	Possible to fund under existing existing on-going program.	g budget. Project is part of, or can be part of, an
Medium	Could budget for under existin	ng work plan, but would require a
	reapportionment of the budge project would have to be sprea	t or a budget amendment, or the cost of the address of or a budget amendment, or the cost of the
High	Would require an increase in	revenue via an alternative source (i.e., bonds, ment. Existing funding levels are not adequate to
neline:	Short Term = 1 to 5 years	Long-Term= 5 years or greater

Timeline:	Short Term $= 1$ to 5 years	Long-Term= 5 years or grea
	OG = On-going program	DOF = Depending on funding



Municipality(ies):	Action
Fulton County, Ayr Township, Belfast Township, Bethel Township, Brush Creek Township, Dublin Township, Licking Creek Township, McConnellsburg Borough, Taylor Township, Thompson Township, Todd Township, Union Township, Wells Township Action Number:	Evaluate the need for a voluntary animal waste/manure/fertilizer self-reporting program for farmers, Concentrated Animal Feeding Operation (CAFO) facilities, and other relevant organizations to utilize so that the County can more accurately estimate the amount of hazardous biological waste transported through the County and so that additional mitigation/safety measures may be implemented, if necessary. This initiative can be completed through the development of educational materials and speakers from the National Fish and
FC-5	Wildlife Foundation, EPA, and Chesapeake Bay Foundation, with a targeted focus to Farm Bureau, Grange and Conservation Districts.
Location (address lat/loca)	Countywide
Location (address, lat/long)	Countywhee
Mitigation Technique Category	LPR, NSP
Hazard(s) Addressed	Environmental Hazards
Priority (High, Medium, Low)	Medium
Estimated Cost	Medium
Potential Funding Streams	FEMA, EPA, State, County
Timeline	Short Term
Lead Agency/Department	County Planning
Support Agency(ies)/ Department(s)	County EMA/9-1-1, Fulton County Conservation District
27	Project Point of Contact
Name Title	Mary K. Seville Director
Agency/Department Phone	Fulton County Planning Commission 717-485-3717
E-mail	mkseville@co.fulton.pa.us

- <u>Local Plans and Regulations (LPR)</u> These actions include government authorities, policies or codes that influence the way land and buildings are being developed and built.
- <u>Structure and Infrastructure Project (SIP)</u> These actions involve (1) modifying existing structures and infrastructure to protect them from a hazard, or (2) removing them from a hazard area. This could apply to public or private structures as well as critical facilities and infrastructure. This type of action also includes projects to construct manmade structures to reduce the impact of hazards.
- <u>Natural Systems Protection (NSP)</u> These are actions that minimize damage and losses, and also preserve or restore the functions of natural systems.
- <u>Education and Awareness Programs (EAP)</u> These are actions to inform and educate citizens, elected officials, and property owners about hazards and potential ways to mitigate them. These actions may also include participation in national programs, such as StormReady and Firewise Communities.

Costs:

If an estimated cost is known, please provide or use the following ranges: $Low = \langle \$10,000$ Medium = \$10,000 to \$100,000 $High = \rangle \$100,000$

If costs have not been estimated, please use the following categories:

Low	Possible to fund under existing existing on-going program.	g budget. Project is part of, or can be part of, an
Medium	Could budget for under existin	ng work plan, but would require a
	reapportionment of the budge project would have to be sprea	t or a budget amendment, or the cost of the address of or a budget amendment, or the cost of the
High	Would require an increase in	revenue via an alternative source (i.e., bonds, ment. Existing funding levels are not adequate to
neline:	Short Term = 1 to 5 years	Long-Term= 5 years or greater

Timeline:	Short Term $= 1$ to 5 years	Long-Term= 5 years or grea
	OG = On-going program	DOF = Depending on funding



Municipality(ies):	Action			
Fulton County, Ayr	Create and maintain a web-based inventory of the County's			
Township, Belfast Township,	special needs population to strengthen emergency response			
Bethel Township, Brush	and evacuation operations.			
Creek Township, Dublin				
Township, Licking Creek Township, McConnellsburg	As part of this effort, the County will disseminate outreach/education materials to explain the benefits of the			
Borough, Taylor Township,	program, as well as its voluntary and confidential nature.			
Thompson Township, Todd	Outreach will be targeted at senior centers, intermediate units,			
Township, Union Township,	healthcare providers, and faith-based organizations interfacing			
Wells Township	with these populations.			
Action Number:				
FC-6				
Location (address, lat/long)	Countywide			
Mitigation Technique	LPR, EAP			
Category				
Hazard(s) Addressed	All			
Priority (High, Medium,	Low			
Low)				
Estimated Cost	Medium			
Potential Funding Streams	FEMA, DHHS, State, County			
Timeline	OG			
Lead Agency/Department	County Planning			
Support Agency(ies)/	County EMA/9-1-1, County Human Services Administration,			
Department(s)	County Aging Services			
Project Point of Contact				
Name	Mary K. Seville			
Title	Director			
Agency/Department	Fulton County Planning Commission			
Phone	717-485-3717			
E-mail	mkseville@co.fulton.pa.us			

- <u>Local Plans and Regulations (LPR)</u> These actions include government authorities, policies or codes that influence the way land and buildings are being developed and built.
- <u>Structure and Infrastructure Project (SIP)</u> These actions involve (1) modifying existing structures and infrastructure to protect them from a hazard, or (2) removing them from a hazard area. This could apply to public or private structures as well as critical facilities and infrastructure. This type of action also includes projects to construct manmade structures to reduce the impact of hazards.
- <u>Natural Systems Protection (NSP)</u> These are actions that minimize damage and losses, and also preserve or restore the functions of natural systems.
- <u>Education and Awareness Programs (EAP)</u> These are actions to inform and educate citizens, elected officials, and property owners about hazards and potential ways to mitigate them. These actions may also include participation in national programs, such as StormReady and Firewise Communities.

Costs:

If an estimated cost is known, please provide or use the following ranges: $Low = \langle \$10,000$ Medium = \$10,000 to \$100,000 $High = \rangle \$100,000$

If costs have not been estimated, please use the following categories:

Low	Possible to fund under existing existing on-going program.	g budget. Project is part of, or can be part of, an	
Medium	Could budget for under existing work plan, but would require a		
	reapportionment of the budge project would have to be sprea	t or a budget amendment, or the cost of the address of or a budget amendment, or the cost of the	
High	Would require an increase in revenue via an alternative source (i.e., bonds, grants, fee increases) to implement. Existing funding levels are not adequate to cover the costs of the proposed project.		
neline:	Short Term = 1 to 5 years	Long-Term= 5 years or greater	

Timeline:	Short Term $= 1$ to 5 years	Long-Term= 5 years or grea
	OG = On-going program	DOF = Depending on funding



Municipality(ies):	Action	
Fulton County, Ayr Township, Belfast Township, Bethel Township, Brush Creek Township, Dublin Township, Licking Creek Township, McConnellsburg Borough, Taylor Township, Thompson Township, Todd Township, Union Township, Wells Township Action Number: FC-7	Ensure all applicable private industrial, commercial, and public utility service providers have a current Environmental Emergency Response Plan per the Federal Clean Water Act the Pennsylvania Clean Streams Law (35 P.S. §§691.1- 691.1001), the Pennsylvania Solid Waste Management Act, the Pennsylvania Storage Tank Act, the Oil Pollution Act and regulations promulgated thereunder.	
Location (address, lat/long)	Countywide	
Mitigation Technique Category	LPR	
Hazard(s) Addressed	Environmental Hazards, Flood	
Priority (High, Medium, Low)	High	
Estimated Cost	Low	
Potential Funding Streams	County, Municipal	
Timeline	OG	
Lead Agency/Department	County Planning	
Support Agency(ies)/ Department(s)	County EMA/9-1-1, Fulton County Conservation District	
Project Point of Contact		
Name	Mary K. Seville	
Title	Director	
Agency/Department	Fulton County Planning Commission	
Phone	717-485-3717	
E-mail	mkseville@co.fulton.pa.us	

- <u>Local Plans and Regulations (LPR)</u> These actions include government authorities, policies or codes that influence the way land and buildings are being developed and built.
- <u>Structure and Infrastructure Project (SIP)</u> These actions involve (1) modifying existing structures and infrastructure to protect them from a hazard, or (2) removing them from a hazard area. This could apply to public or private structures as well as critical facilities and infrastructure. This type of action also includes projects to construct manmade structures to reduce the impact of hazards.
- <u>Natural Systems Protection (NSP)</u> These are actions that minimize damage and losses, and also preserve or restore the functions of natural systems.
- <u>Education and Awareness Programs (EAP)</u> These are actions to inform and educate citizens, elected officials, and property owners about hazards and potential ways to mitigate them. These actions may also include participation in national programs, such as StormReady and Firewise Communities.

Costs:

If an estimated cost is known, please provide or use the following ranges: $Low = \langle \$10,000$ Medium = \$10,000 to \$100,000 High = $\rangle \$100,000$

Low	Possible to fund under existing existing on-going program.	g budget. Project is part of, or can be part of, an
Medium	Could budget for under existin	ng work plan, but would require a
	reapportionment of the budge project would have to be sprea	t or a budget amendment, or the cost of the address of or a budget amendment, or the cost of the
High	Would require an increase in	revenue via an alternative source (i.e., bonds, ment. Existing funding levels are not adequate to
neline:	Short Term = 1 to 5 years	Long-Term= 5 years or greater

Timeline:	Short Term $= 1$ to 5 years	Long-Term= 5 years or grea
	OG = On-going program	DOF = Depending on funding



Municipality(ies):	Action	
Fulton County, Ayr Township, Belfast Township, Bethel Township, Brush Creek Township, Dublin Township, Licking Creek Township, McConnellsburg Borough, Taylor Township, Thompson Township, Todd Township, Union Township, Wells Township Action Number:	Strengthen the County's domestic animal health surveillance by familiarizing the Fulton County agricultural community with the list of reportable diseases and conditions related to animal health per the Office of International Epizootics (OIE) and the Pennsylvania Domestic Animal Act (Act 100 of 1996). Outreach would be targeted at organizations such as the PSU Cooperation Extension service, Grange Halls, CAFOs, feed and farm supply vendors, the Farm Bureau, Rural Electric Cooperatives and other farm cooperatives, and veterinary	
FC-8	practices.	
Location (address, lat/long)	Countywide	
Mitigation Technique Category	EAP	
Hazard(s) Addressed	Environmental Hazards	
Priority (High, Medium, Low)	High	
Estimated Cost	Low	
Potential Funding Streams	County, Municipal	
Timeline	OG	
Lead Agency/Department	County Planning	
Support Agency(ies)/ Department(s)	County EMA/9-1-1, Fulton County Conservation District	
Project Point of Contact		
Name	Mary K. Seville	
Title	Director	
Agency/Department	Fulton County Planning Commission	
Phone	717-485-3717	
E-mail	mkseville@co.fulton.pa.us	

- <u>Local Plans and Regulations (LPR)</u> These actions include government authorities, policies or codes that influence the way land and buildings are being developed and built.
- <u>Structure and Infrastructure Project (SIP)</u> These actions involve (1) modifying existing structures and infrastructure to protect them from a hazard, or (2) removing them from a hazard area. This could apply to public or private structures as well as critical facilities and infrastructure. This type of action also includes projects to construct manmade structures to reduce the impact of hazards.
- <u>Natural Systems Protection (NSP)</u> These are actions that minimize damage and losses, and also preserve or restore the functions of natural systems.
- <u>Education and Awareness Programs (EAP)</u> These are actions to inform and educate citizens, elected officials, and property owners about hazards and potential ways to mitigate them. These actions may also include participation in national programs, such as StormReady and Firewise Communities.

Costs:

If an estimated cost is known, please provide or use the following ranges: $Low = \langle \$10,000$ Medium = \$10,000 to \$100,000 High = $\rangle \$100,000$

Low	Possible to fund under existing existing on-going program.	g budget. Project is part of, or can be part of, an
Medium	Could budget for under existin	ng work plan, but would require a
	reapportionment of the budge project would have to be sprea	t or a budget amendment, or the cost of the address of or a budget amendment, or the cost of the
High	Would require an increase in	revenue via an alternative source (i.e., bonds, ment. Existing funding levels are not adequate to
neline:	Short Term = 1 to 5 years	Long-Term= 5 years or greater

Timeline:	Short Term $= 1$ to 5 years	Long-Term= 5 years or grea
	OG = On-going program	DOF = Depending on funding



Municipality(ies):	Action	
Fulton County, Ayr Fulton County, Ayr Township, Belfast Township, Bethel Township, Brush Creek Township, Dublin Township, Licking Creek Township, McConnellsburg Borough, Taylor Township, Thompson Township, Todd Township, Union Township, Wells Township Action Number: FC-9	 Work with the County's agricultural community to develop and implement the County Animal Response Team (CART) to strengthen the County's comprehensive emergency management program. Outreach would be targeted at organizations such as the PSU Cooperation Extension service, Grange Halls, CAFOs, feed and farm supply vendors, the Farm Bureau, Rural Electric Cooperatives and other farm cooperatives, and veterinary practices. 	
Location (address, lat/long)	Countywide	
Mitigation Technique Category	LPR	
Hazard(s) Addressed	All	
Priority (High, Medium, Low)	Low	
Estimated Cost	Medium	
Potential Funding Streams	State, County	
Timeline	Short Term	
Lead Agency/Department	County EMA/9-1-1	
Support Agency(ies)/ Department(s)	County Planning, Fulton County Conservation District	
Project Point of Contact		
Name	Ruth Strait	
Title	Director	
Agency/Department	Fulton County EMA/9-1-1	
Phone	717-485-3201	
E-mail	rstrait@co.fulton.pa.us	

- <u>Local Plans and Regulations (LPR)</u> These actions include government authorities, policies or codes that influence the way land and buildings are being developed and built.
- <u>Structure and Infrastructure Project (SIP)</u> These actions involve (1) modifying existing structures and infrastructure to protect them from a hazard, or (2) removing them from a hazard area. This could apply to public or private structures as well as critical facilities and infrastructure. This type of action also includes projects to construct manmade structures to reduce the impact of hazards.
- <u>Natural Systems Protection (NSP)</u> These are actions that minimize damage and losses, and also preserve or restore the functions of natural systems.
- <u>Education and Awareness Programs (EAP)</u> These are actions to inform and educate citizens, elected officials, and property owners about hazards and potential ways to mitigate them. These actions may also include participation in national programs, such as StormReady and Firewise Communities.

Costs:

If an estimated cost is known, please provide or use the following ranges: $Low = \langle \$10,000$ Medium = \$10,000 to \$100,000 High = $\rangle \$100,000$

Low	Possible to fund under existing existing on-going program.	g budget. Project is part of, or can be part of, an
Medium	Could budget for under existin	ng work plan, but would require a
	reapportionment of the budge project would have to be sprea	t or a budget amendment, or the cost of the address of or a budget amendment, or the cost of the
High	Would require an increase in	revenue via an alternative source (i.e., bonds, ment. Existing funding levels are not adequate to
neline:	Short Term = 1 to 5 years	Long-Term= 5 years or greater

Timeline:	Short Term $= 1$ to 5 years	Long-Term= 5 years or grea
	OG = On-going program	DOF = Depending on funding



Action		
Collaborate with the DEP Bureau of Radiation Protection to ensure the State's Radon Awareness Campaign and public service announcements are disseminated throughout Fulton County. This could include collateral and website development/links, County public service announcements, and social media development.		
Countywide		
EAP		
Radon Exposure		
High		
Low		
FEMA, PA DEP, County		
OG		
County EMA/9-1-1		
County Planning, PA DEP, Municipalities		
Project Point of Contact Name Ruth Strait		
Ruth Strait		
Fulton County EMA/9-1-1 717-485-3201		
111-405-5201		

- <u>Local Plans and Regulations (LPR)</u> These actions include government authorities, policies or codes that influence the way land and buildings are being developed and built.
- <u>Structure and Infrastructure Project (SIP)</u> These actions involve (1) modifying existing structures and infrastructure to protect them from a hazard, or (2) removing them from a hazard area. This could apply to public or private structures as well as critical facilities and infrastructure. This type of action also includes projects to construct manmade structures to reduce the impact of hazards.
- <u>Natural Systems Protection (NSP)</u> These are actions that minimize damage and losses, and also preserve or restore the functions of natural systems.
- <u>Education and Awareness Programs (EAP)</u> These are actions to inform and educate citizens, elected officials, and property owners about hazards and potential ways to mitigate them. These actions may also include participation in national programs, such as StormReady and Firewise Communities.

Costs:

If an estimated cost is known, please provide or use the following ranges: $Low = \langle \$10,000$ Medium = \$10,000 to \$100,000 High = $\rangle \$100,000$

Low	Possible to fund under existing existing on-going program.	g budget. Project is part of, or can be part of, an
Medium	Could budget for under existin	ng work plan, but would require a
	reapportionment of the budge project would have to be sprea	t or a budget amendment, or the cost of the address of or a budget amendment, or the cost of the
High	Would require an increase in	revenue via an alternative source (i.e., bonds, ment. Existing funding levels are not adequate to
neline:	Short Term = 1 to 5 years	Long-Term= 5 years or greater

Timeline:	Short Term $= 1$ to 5 years	Long-Term= 5 years or grea
	OG = On-going program	DOF = Depending on funding



Municipality(ies):	Action	
Dublin Township	Obtain an engineering study to redesign the intersection at Taylor Rd and Waterfall Rd in Dublin Township. Currently,	
Action Number:	emergency vehicles have difficulty making the turn at this	
FC-11	intersection.	
Location (address, lat/long)	Intersection of Taylor Rd and Waterfall Rd	
Mitigation Technique Category	SIP	
Hazard(s) Addressed	Transportation Accident	
Priority (High, Medium, Low)	Low	
Estimated Cost	Medium	
Potential Funding Streams	FEMA HMGP and PDM, State, County, Township	
Timeline	Short Term	
Lead Agency/Department	Dublin Township	
Support Agency(ies)/ Department(s)	County Planning	
Project Point of Contact		
Name	Jeffrey Croft	
Title	Chairman	
Agency/Department	Dublin Township	
Phone	717-491-0676	
E-mail	Jcroft1961@yahoo.com	

- <u>Local Plans and Regulations (LPR)</u> These actions include government authorities, policies or codes that influence the way land and buildings are being developed and built.
- <u>Structure and Infrastructure Project (SIP)</u> These actions involve (1) modifying existing structures and infrastructure to protect them from a hazard, or (2) removing them from a hazard area. This could apply to public or private structures as well as critical facilities and infrastructure. This type of action also includes projects to construct manmade structures to reduce the impact of hazards.
- <u>Natural Systems Protection (NSP)</u> These are actions that minimize damage and losses, and also preserve or restore the functions of natural systems.
- <u>Education and Awareness Programs (EAP)</u> These are actions to inform and educate citizens, elected officials, and property owners about hazards and potential ways to mitigate them. These actions may also include participation in national programs, such as StormReady and Firewise Communities.

Costs:

If an estimated cost is known, please provide or use the following ranges: $Low = \langle \$10,000$ Medium = \$10,000 to \$100,000 $High = \rangle \$100,000$

Low	Possible to fund under existing existing on-going program.	g budget. Project is part of, or can be part of, an
Medium	Could budget for under existin	ng work plan, but would require a
	reapportionment of the budge project would have to be sprea	t or a budget amendment, or the cost of the address of or a budget amendment, or the cost of the
High	Would require an increase in	revenue via an alternative source (i.e., bonds, ment. Existing funding levels are not adequate to
neline:	Short Term = 1 to 5 years	Long-Term= 5 years or greater

Timeline:	Short Term $= 1$ to 5 years	Long-Term= 5 years or grea
	OG = On-going program	DOF = Depending on funding



Municipality(ies):	Action
Dublin Township Action Number: FC-12	Research corrective actions needed to improve the condition of Tannery Road Bridge in Dublin Township, and implement appropriate weight limit controls and other follow-up actions.
	Note: Bridge now has weight limit after last inspection.
Location (address, lat/long)	Tannery Rd. Bridge
Mitigation Technique Category	SIP
Hazard(s) Addressed	Transportation Accident, Flood
Priority (High, Medium, Low)	Medium
Estimated Cost	Medium
Potential Funding Streams	FEMA HMGP and PDM, State, County, Township
Timeline	Short Term
Lead Agency/Department	Dublin Township
Support Agency(ies)/ Department(s)	County EMA/9-1-1
	Project Point of Contact
Name	Jeffrey Croft
Title	Chairman
Agency/Department	Dublin Township
Phone	717-491-0676
E-mail	Jcroft1961@yahoo.com

- <u>Local Plans and Regulations (LPR)</u> These actions include government authorities, policies or codes that influence the way land and buildings are being developed and built.
- <u>Structure and Infrastructure Project (SIP)</u> These actions involve (1) modifying existing structures and infrastructure to protect them from a hazard, or (2) removing them from a hazard area. This could apply to public or private structures as well as critical facilities and infrastructure. This type of action also includes projects to construct manmade structures to reduce the impact of hazards.
- <u>Natural Systems Protection (NSP)</u> These are actions that minimize damage and losses, and also preserve or restore the functions of natural systems.
- <u>Education and Awareness Programs (EAP)</u> These are actions to inform and educate citizens, elected officials, and property owners about hazards and potential ways to mitigate them. These actions may also include participation in national programs, such as StormReady and Firewise Communities.

Costs:

If an estimated cost is known, please provide or use the following ranges: $Low = \langle \$10,000$ Medium = \$10,000 to \$100,000 $High = \rangle \$100,000$

Low	Possible to fund under existing existing on-going program.	g budget. Project is part of, or can be part of, an
Medium	Could budget for under existin	ng work plan, but would require a
	reapportionment of the budge project would have to be sprea	t or a budget amendment, or the cost of the address of or a budget amendment, or the cost of the
High	Would require an increase in	revenue via an alternative source (i.e., bonds, ment. Existing funding levels are not adequate to
neline:	Short Term = 1 to 5 years	Long-Term= 5 years or greater

Timeline:	Short Term $= 1$ to 5 years	Long-Term= 5 years or grea
	OG = On-going program	DOF = Depending on funding



Municipality(ies):	Action	
Dublin Township	Research corrective action to prevent flooding of Park Rd. in Dublin Township, and implement, if feasible.	
Action Number:		
FC-13		
Location (address, lat/long)	Park Rd	
Mitigation Technique Category	SIP	
Hazard(s) Addressed	Transportation Accident, Flood	
Priority (High, Medium, Low)	Medium	
Estimated Cost	Medium	
Potential Funding Streams	FEMA HMGP and PDM, State, County, Township	
Timeline	Short Term	
Lead Agency/Department	Dublin Township	
Support Agency(ies)/ Department(s)	County EMA/9-1-1	
Project Point of Contact		
Name	Jeffrey Croft	
Title	Chairman	
Agency/Department	Dublin Township	
Phone	717-491-0676	
E-mail	Jcroft1961@yahoo.com	

- <u>Local Plans and Regulations (LPR)</u> These actions include government authorities, policies or codes that influence the way land and buildings are being developed and built.
- <u>Structure and Infrastructure Project (SIP)</u> These actions involve (1) modifying existing structures and infrastructure to protect them from a hazard, or (2) removing them from a hazard area. This could apply to public or private structures as well as critical facilities and infrastructure. This type of action also includes projects to construct manmade structures to reduce the impact of hazards.
- <u>Natural Systems Protection (NSP)</u> These are actions that minimize damage and losses, and also preserve or restore the functions of natural systems.
- <u>Education and Awareness Programs (EAP)</u> These are actions to inform and educate citizens, elected officials, and property owners about hazards and potential ways to mitigate them. These actions may also include participation in national programs, such as StormReady and Firewise Communities.

Costs:

If an estimated cost is known, please provide or use the following ranges: $Low = \langle \$10,000$ Medium = \$10,000 to \$100,000 $High = \rangle \$100,000$

Low	Possible to fund under existin existing on-going program.	g budget. Project is part of, or can be part of, an
Medium	Could budget for under existing	ng work plan, but would require a
	project would have to be spre	t or a budget amendment, or the cost of the add over multiple years.
High	1	revenue via an alternative source (i.e., bonds, ment. Existing funding levels are not adequate to d project.
neline:	Short Term = 1 to 5 years	Long-Term= 5 years or greater

Timeline:	Short Term $= 1$ to 5 years	Long-Term= 5 years or grea
	OG = On-going program	DOF = Depending on funding



Municipality(ies):	Action
Belfast Township	In Belfast Township, cut the bank back at 278 Black Bear Road to improve sight distance and to allow more distance on
Action Number:	the road.
FC-14	
Location (address, lat/long)	278 Black Bear Rd., Needmore, PA
Mitigation Technique	SIP
Category	
Hazard(s) Addressed	Transportation Accidents
Priority (High, Medium,	Low for County-wide action priority, Medium for Township-
Low)	level priority
Estimated Cost	Low
Potential Funding Streams	FEMA HMGP and PDM, State, County, Township
Timeline	Short Term
Lead Agency/Department	Belfast Township
Support Agency(ies)/	PennDOT, County Planning, County EMA/9-1-1
Department (s)	
Name	Richard Harr
Title	Supervisor
Agency/Department	Belfast Township
Phone	717-573-4237
E-mail	belfasttwp@frontier.com



- <u>Local Plans and Regulations (LPR)</u> These actions include government authorities, policies or codes that influence the way land and buildings are being developed and built.
- <u>Structure and Infrastructure Project (SIP)</u> These actions involve (1) modifying existing structures and infrastructure to protect them from a hazard, or (2) removing them from a hazard area. This could apply to public or private structures as well as critical facilities and infrastructure. This type of action also includes projects to construct manmade structures to reduce the impact of hazards.
- <u>Natural Systems Protection (NSP)</u> These are actions that minimize damage and losses, and also preserve or restore the functions of natural systems.
- <u>Education and Awareness Programs (EAP)</u> These are actions to inform and educate citizens, elected officials, and property owners about hazards and potential ways to mitigate them. These actions may also include participation in national programs, such as StormReady and Firewise Communities.

Costs:

If an estimated cost is known, please provide or use the following ranges: $Low = \langle \$10,000$ Medium = \$10,000 to \$100,000 $High = \rangle \$100,000$

Low	Possible to fund under existing existing on-going program.	g budget. Project is part of, or can be part of, an
Medium	Could budget for under existin	ng work plan, but would require a
	reapportionment of the budge project would have to be sprea	t or a budget amendment, or the cost of the address of or a budget amendment, or the cost of the
High	Would require an increase in	revenue via an alternative source (i.e., bonds, ment. Existing funding levels are not adequate to
neline:	Short Term = 1 to 5 years	Long-Term= 5 years or greater

Timeline:	Short Term $= 1$ to 5 years	Long-Term= 5 years or grea
	OG = On-going program	DOF = Depending on funding



Municipality(ies):	Action	
Union Township	In Union Township, continue to pursue political channels and collaboration with state agencies (e.g., PennDOT) to study	
Action Number:	and maintain the slide area on T-366 (Old 126).	
FC-15		
Location (address, lat/long)	Amaranth Interchange of Interstate 70	
Mitigation Technique Category	SIP, LPR	
Hazard(s) Addressed	Landslide, Subsidence/Sinkholes, Transportation Accidents	
Priority (High, Medium, Low)	High	
Estimated Cost	Low (However, cost of road project maintenance is high - \$1 million +, as estimated by PennDOT).	
Potential Funding Streams	County, Township (However, federal or state funding needed for road project maintenance and repair work).	
Timeline	OG	
Lead Agency/Department	Union Township	
Support Agency(ies)/ Department(s)	Bethel Township, PennDOT, Fulton County Conservation District (FCCD), County Planning, County EMA/9-1-1	
Project Point of Contact		
Name	Carolyn M. Wills	
Title	Secretary/Treasurer	
Agency/Department	Union Township	
Phone	717-294-6251	
E-mail	Union_township@frontier.com	

Note: Reason for including Bethel Township and FCCD.

PennDOT obtained an Erosion and Sediment Control Plan from the FCCD Office during construction at the slide site. T-366 (Old 126) is located in both Union and Bethel Township; however, the slide area is located in Union Township. The slide is causing T-366 (Old 126) to move down slope, creating a significant dip in the roadway. The dip is maintained by adding slate and blacktop material.

- <u>Local Plans and Regulations (LPR)</u> These actions include government authorities, policies or codes that influence the way land and buildings are being developed and built.
- <u>Structure and Infrastructure Project (SIP)</u> These actions involve (1) modifying existing structures and infrastructure to protect them from a hazard, or (2) removing them from a hazard area. This could apply to public or private structures as well as critical facilities and infrastructure. This type of action also includes projects to construct manmade structures to reduce the impact of hazards.
- <u>Natural Systems Protection (NSP)</u> These are actions that minimize damage and losses, and also preserve or restore the functions of natural systems.
- <u>Education and Awareness Programs (EAP)</u> These are actions to inform and educate citizens, elected officials, and property owners about hazards and potential ways to mitigate them. These actions may also include participation in national programs, such as StormReady and Firewise Communities.

Costs:

If an estimated cost is known, please provide or use the following ranges: $Low = \langle \$10,000$ Medium = \$10,000 to \$100,000 $High = \rangle \$100,000$

Low	Possible to fund under existing existing on-going program.	g budget. Project is part of, or can be part of, an
Medium	Could budget for under existin	ng work plan, but would require a
	reapportionment of the budge project would have to be sprea	t or a budget amendment, or the cost of the address of or a budget amendment, or the cost of the
High	Would require an increase in	revenue via an alternative source (i.e., bonds, ment. Existing funding levels are not adequate to
neline:	Short Term = 1 to 5 years	Long-Term= 5 years or greater

Timeline:	Short Term $= 1$ to 5 years	Long-Term= 5 years or grea
	OG = On-going program	DOF = Depending on funding



Municipality(ies):	Action	
Ayr Township	In Ayr Township, identify and implement response to manage stormwater runoff along Route 16, from True Value to Citgo	
Action Number:	Station.	
FC-16		
Location (address, lat/long)	State Route 16 (from True Value to Citgo Station)	
Mitigation Technique	SIP	
Category		
Hazard(s) Addressed	Flood, Transportation Accident	
Priority (High, Medium,	Medium	
Low)		
Estimated Cost	Medium	
Potential Funding Streams	FEMA HMGP and PDM, State, County, Township	
Timeline	Short Term	
Lead Agency/Department	Ayr Township, PennDOT	
Support Agency(ies)/	County Planning, County EMA/9-1-1	
Department (s)		
Project Point of Contact		
Name	Denise Grissinger	
Title	Secretary	
Agency/Department	Ayr Township	
Phone	717-485-4907	
E-mail	drg@pa.net	

- <u>Local Plans and Regulations (LPR)</u> These actions include government authorities, policies or codes that influence the way land and buildings are being developed and built.
- <u>Structure and Infrastructure Project (SIP)</u> These actions involve (1) modifying existing structures and infrastructure to protect them from a hazard, or (2) removing them from a hazard area. This could apply to public or private structures as well as critical facilities and infrastructure. This type of action also includes projects to construct manmade structures to reduce the impact of hazards.
- <u>Natural Systems Protection (NSP)</u> These are actions that minimize damage and losses, and also preserve or restore the functions of natural systems.
- <u>Education and Awareness Programs (EAP)</u> These are actions to inform and educate citizens, elected officials, and property owners about hazards and potential ways to mitigate them. These actions may also include participation in national programs, such as StormReady and Firewise Communities.

Costs:

If an estimated cost is known, please provide or use the following ranges: $Low = \langle \$10,000$ Medium = \$10,000 to \$100,000 $High = \rangle \$100,000$

Low	Possible to fund under existing existing on-going program.	g budget. Project is part of, or can be part of, an
Medium	Could budget for under existin	ng work plan, but would require a
	reapportionment of the budge project would have to be sprea	t or a budget amendment, or the cost of the address of or a budget amendment, or the cost of the
High	Would require an increase in	revenue via an alternative source (i.e., bonds, ment. Existing funding levels are not adequate to
neline:	Short Term = 1 to 5 years	Long-Term= 5 years or greater

Timeline:	Short Term $= 1$ to 5 years	Long-Term= 5 years or grea
	OG = On-going program	DOF = Depending on funding



Municipality(ies):	Action	
Fulton County, Ayr Township, Belfast Township, Bethel Township, Brush Creek Township, Dublin Township, Licking Creek Township, McConnellsburg Borough, Taylor Township, Thompson Township, Todd Township, Union Township, Wells Township	Conduct workshops and training for municipal officials on the benefits of land use regulations to protect new and existing structures and infrastructure.	
FC-17		
Location (address, lat/long)	Countywide	
Mitigation Technique Category	EAP	
Hazard(s) Addressed	All	
Priority (High, Medium, Low)	Medium	
Estimated Cost	Low	
Potential Funding Streams	FEMA, State, County	
Timeline	OG	
Lead Agency/Department	County Planning	
Support Agency(ies)/ Department(s)	Municipalities	
Project Point of Contact		
Name	Mary K. Seville	
Title	Director	
Agency/Department	Fulton County Planning Commission	
Phone	717-485-3717	
E-mail	mkseville@co.fulton.pa.us	

- <u>Local Plans and Regulations (LPR)</u> These actions include government authorities, policies or codes that influence the way land and buildings are being developed and built.
- <u>Structure and Infrastructure Project (SIP)</u> These actions involve (1) modifying existing structures and infrastructure to protect them from a hazard, or (2) removing them from a hazard area. This could apply to public or private structures as well as critical facilities and infrastructure. This type of action also includes projects to construct manmade structures to reduce the impact of hazards.
- <u>Natural Systems Protection (NSP)</u> These are actions that minimize damage and losses, and also preserve or restore the functions of natural systems.
- <u>Education and Awareness Programs (EAP)</u> These are actions to inform and educate citizens, elected officials, and property owners about hazards and potential ways to mitigate them. These actions may also include participation in national programs, such as StormReady and Firewise Communities.

Costs:

If an estimated cost is known, please provide or use the following ranges: $Low = \langle \$10,000$ Medium = \$10,000 to \$100,000 $High = \rangle \$100,000$

Low	Possible to fund under existing existing on-going program.	g budget. Project is part of, or can be part of, an
Medium	Could budget for under existin	ng work plan, but would require a
	reapportionment of the budge project would have to be sprea	t or a budget amendment, or the cost of the address of or a budget amendment, or the cost of the
High	Would require an increase in	revenue via an alternative source (i.e., bonds, ment. Existing funding levels are not adequate to
neline:	Short Term = 1 to 5 years	Long-Term= 5 years or greater

Timeline:	Short Term $= 1$ to 5 years	Long-Term= 5 years or grea
	OG = On-going program	DOF = Depending on funding



Municipality(ies):	Action	
Fulton County, Ayr Township, Belfast Township,	Conduct, sponsor, or facilitate grant writing trainings for municipal officials and other relevant personnel.	
Bethel Township, Brush	municipal officials and other relevant personnel.	
Creek Township, Dublin		
Township, Licking Creek		
Township, McConnellsburg		
Borough, Taylor Township,		
Thompson Township, Todd		
Township, Union Township,		
Wells Township		
Action Number:		
FC-18		
Location (address, lat/long)	Countywide	
Mitigation Technique	EAP	
Category		
Hazard(s) Addressed	All	
Priority (High, Medium,	Medium	
Low)		
Estimated Cost	Low	
Potential Funding Streams	State, County	
Timeline	OG	
Lead Agency/Department	County Planning	
Support Agency(ies)/	Municipalities	
Department(s)		
Project Point of Contact		
Name	Mary K. Seville	
Title	Director	
Agency/Department	Fulton County Planning Commission	
Phone	717-485-3717	
E-mail	mkseville@co.fulton.pa.us	

- <u>Local Plans and Regulations (LPR)</u> These actions include government authorities, policies or codes that influence the way land and buildings are being developed and built.
- <u>Structure and Infrastructure Project (SIP)</u> These actions involve (1) modifying existing structures and infrastructure to protect them from a hazard, or (2) removing them from a hazard area. This could apply to public or private structures as well as critical facilities and infrastructure. This type of action also includes projects to construct manmade structures to reduce the impact of hazards.
- <u>Natural Systems Protection (NSP)</u> These are actions that minimize damage and losses, and also preserve or restore the functions of natural systems.
- <u>Education and Awareness Programs (EAP)</u> These are actions to inform and educate citizens, elected officials, and property owners about hazards and potential ways to mitigate them. These actions may also include participation in national programs, such as StormReady and Firewise Communities.

Costs:

If an estimated cost is known, please provide or use the following ranges: $Low = \langle \$10,000$ Medium = \$10,000 to \$100,000 $High = \rangle \$100,000$

Low	Possible to fund under existing existing on-going program.	g budget. Project is part of, or can be part of, an
Medium	Could budget for under existin	ng work plan, but would require a
	reapportionment of the budge project would have to be sprea	t or a budget amendment, or the cost of the address of or a budget amendment, or the cost of the
High	Would require an increase in	revenue via an alternative source (i.e., bonds, ment. Existing funding levels are not adequate to
neline:	Short Term = 1 to 5 years	Long-Term= 5 years or greater

Timeline:	Short Term $= 1$ to 5 years	Long-Term= 5 years or grea
	OG = On-going program	DOF = Depending on funding



Municipality(ies):	Action	
Todd Township	Replace three tiles on Johnstons Drive, in Todd Township, with one squash tile.	
Action Number:		
FC-19		
Location (address, lat/long)	Johnstons Drive	
Mitigation Technique	SIP	
Category		
Hazard(s) Addressed	Transportation Accident	
Priority (High, Medium,	Medium	
Low)		
Estimated Cost	Medium	
Potential Funding Streams	FEMA HMGP and PDM, State, County, Township	
Timeline	Short Term	
Lead Agency/Department	Todd Township	
Support Agency(ies)/	County Planning	
Department (s)		
Project Point of Contact		
Name	Marcie Mellott	
Title	Secretary	
Agency/Department	Todd Township	
Phone	717-987-3812	
E-mail	toddtownship@comcast.net	



- <u>Local Plans and Regulations (LPR)</u> These actions include government authorities, policies or codes that influence the way land and buildings are being developed and built.
- <u>Structure and Infrastructure Project (SIP)</u> These actions involve (1) modifying existing structures and infrastructure to protect them from a hazard, or (2) removing them from a hazard area. This could apply to public or private structures as well as critical facilities and infrastructure. This type of action also includes projects to construct manmade structures to reduce the impact of hazards.
- <u>Natural Systems Protection (NSP)</u> These are actions that minimize damage and losses, and also preserve or restore the functions of natural systems.
- <u>Education and Awareness Programs (EAP)</u> These are actions to inform and educate citizens, elected officials, and property owners about hazards and potential ways to mitigate them. These actions may also include participation in national programs, such as StormReady and Firewise Communities.

Costs:

If an estimated cost is known, please provide or use the following ranges: $Low = \langle \$10,000$ Medium = \$10,000 to \$100,000 $High = \rangle \$100,000$

Low	Possible to fund under existing existing on-going program.	g budget. Project is part of, or can be part of, an
Medium	Could budget for under existin	ng work plan, but would require a
	reapportionment of the budge project would have to be sprea	t or a budget amendment, or the cost of the address of or a budget amendment, or the cost of the
High	Would require an increase in	revenue via an alternative source (i.e., bonds, ment. Existing funding levels are not adequate to
neline:	Short Term = 1 to 5 years	Long-Term= 5 years or greater

Timeline:	Short Term $= 1$ to 5 years	Long-Term= 5 years or grea
	OG = On-going program	DOF = Depending on funding



Municipality(ies):	Action	
Licking Creek Township	Construct a bridge on Creek Road (T-388) in Licking Creek Township over the Creek fording.	
Action Number:		
FC-20		
Location (address, lat/long)	Creek Road by fording	
Mitigation Technique	SIP	
Category		
Hazard(s) Addressed	Transportation Accident	
Priority (High, Medium,	Medium	
<i>Low</i>)		
Estimated Cost	High	
Potential Funding Streams	FEMA HMGP and PDM, State, County, Township	
Timeline	Short Term	
Lead Agency/Department	Licking Creek Township	
Support Agency(ies)/	County Planning	
Department(s)		
Project Point of Contact		
Name	LuAnne Keebaugh	
Title	Secretary/Treasurer	
Agency/Department	Licking Creek Township	
Phone	717-830-3115	
E-mail	Lickingcreek01@frontiernet.net	



- <u>Local Plans and Regulations (LPR)</u> These actions include government authorities, policies or codes that influence the way land and buildings are being developed and built.
- <u>Structure and Infrastructure Project (SIP)</u> These actions involve (1) modifying existing structures and infrastructure to protect them from a hazard, or (2) removing them from a hazard area. This could apply to public or private structures as well as critical facilities and infrastructure. This type of action also includes projects to construct manmade structures to reduce the impact of hazards.
- <u>Natural Systems Protection (NSP)</u> These are actions that minimize damage and losses, and also preserve or restore the functions of natural systems.
- <u>Education and Awareness Programs (EAP)</u> These are actions to inform and educate citizens, elected officials, and property owners about hazards and potential ways to mitigate them. These actions may also include participation in national programs, such as StormReady and Firewise Communities.

Costs:

If an estimated cost is known, please provide or use the following ranges: $Low = \langle \$10,000$ Medium = \$10,000 to \$100,000 $High = \rangle \$100,000$

Low	Possible to fund under existing existing on-going program.	g budget. Project is part of, or can be part of, an
Medium	Could budget for under existin	ng work plan, but would require a
	reapportionment of the budge project would have to be sprea	t or a budget amendment, or the cost of the address of or a budget amendment, or the cost of the
High	Would require an increase in	revenue via an alternative source (i.e., bonds, ment. Existing funding levels are not adequate to
neline:	Short Term = 1 to 5 years	Long-Term= 5 years or greater

Timeline:	Short Term $= 1$ to 5 years	Long-Term= 5 years or grea
	OG = On-going program	DOF = Depending on funding



Municipality(ies):	Action	
Bethel Township	Increase visibility at the intersection of Great Cove Road (US- 522) and Alpine Road in Bethel Township.	
Action Number:		
FC-21		
Location (address, lat/long)	Great Cove Road (US-522) and Alpine Road	
Mitigation Technique Category	SIP	
Hazard(s) Addressed	Transportation Accident	
Priority (High, Medium, Low)	Low	
Estimated Cost	Medium	
Potential Funding Streams	FEMA HMGP and PDM, State, County, Township	
Timeline	Short Term	
Lead Agency/Department	Bethel Township	
Support Agency(ies)/ Department(s)	County Planning	
Project Point of Contact		
Name	Ray Powell	
Title	Chairman	
Agency/Department	Bethel Township	
Phone	717-294-6583	
E-mail	betheltwp@frontiernet.net	



- <u>Local Plans and Regulations (LPR)</u> These actions include government authorities, policies or codes that influence the way land and buildings are being developed and built.
- <u>Structure and Infrastructure Project (SIP)</u> These actions involve (1) modifying existing structures and infrastructure to protect them from a hazard, or (2) removing them from a hazard area. This could apply to public or private structures as well as critical facilities and infrastructure. This type of action also includes projects to construct manmade structures to reduce the impact of hazards.
- <u>Natural Systems Protection (NSP)</u> These are actions that minimize damage and losses, and also preserve or restore the functions of natural systems.
- <u>Education and Awareness Programs (EAP)</u> These are actions to inform and educate citizens, elected officials, and property owners about hazards and potential ways to mitigate them. These actions may also include participation in national programs, such as StormReady and Firewise Communities.

Costs:

If an estimated cost is known, please provide or use the following ranges: $Low = \langle \$10,000$ Medium = \$10,000 to \$100,000 $High = \rangle \$100,000$

Low	Possible to fund under existing existing on-going program.	g budget. Project is part of, or can be part of, an
Medium	Could budget for under existin	ng work plan, but would require a
	reapportionment of the budge project would have to be sprea	t or a budget amendment, or the cost of the address of or a budget amendment, or the cost of the
High	Would require an increase in	revenue via an alternative source (i.e., bonds, ment. Existing funding levels are not adequate to
neline:	Short Term = 1 to 5 years	Long-Term= 5 years or greater

Timeline:	Short Term $= 1$ to 5 years	Long-Term= 5 years or grea
	OG = On-going program	DOF = Depending on funding



Municipality(ies):	Action	
Bethel Township	Increase visibility at the intersection of Great Cove Road (US- 522) and Bethel Church Road in Bethel Township	
Action Number:		
FC-22		
Location (address, lat/long)	Great Cove Road (US-522) and Bethel Church Road	
Mitigation Technique Category	SIP	
Hazard(s) Addressed	Transportation Accident	
Priority (High, Medium, Low)	Low	
Estimated Cost	Medium	
Potential Funding Streams	FEMA HMGP and PDM, State, County, Township	
Timeline	Short Term	
Lead Agency/Department	Bethel Township	
Support Agency(ies)/ Department(s)	County Planning	
Project Point of Contact		
Name	Ray Powell	
Title	Chairman	
Agency/Department	Bethel Township	
Phone	717-294-6583	
E-mail	betheltwp@frontiernet.net	

- <u>Local Plans and Regulations (LPR)</u> These actions include government authorities, policies or codes that influence the way land and buildings are being developed and built.
- <u>Structure and Infrastructure Project (SIP)</u> These actions involve (1) modifying existing structures and infrastructure to protect them from a hazard, or (2) removing them from a hazard area. This could apply to public or private structures as well as critical facilities and infrastructure. This type of action also includes projects to construct manmade structures to reduce the impact of hazards.
- <u>Natural Systems Protection (NSP)</u> These are actions that minimize damage and losses, and also preserve or restore the functions of natural systems.
- <u>Education and Awareness Programs (EAP)</u> These are actions to inform and educate citizens, elected officials, and property owners about hazards and potential ways to mitigate them. These actions may also include participation in national programs, such as StormReady and Firewise Communities.

Costs:

If an estimated cost is known, please provide or use the following ranges: $Low = \langle \$10,000$ Medium = \$10,000 to \$100,000 $High = \rangle \$100,000$

Low	Possible to fund under existing existing on-going program.	g budget. Project is part of, or can be part of, an
Medium	Could budget for under existin	ng work plan, but would require a
	reapportionment of the budge project would have to be sprea	t or a budget amendment, or the cost of the address of or a budget amendment, or the cost of the
High	Would require an increase in	revenue via an alternative source (i.e., bonds, ment. Existing funding levels are not adequate to
neline:	Short Term = 1 to 5 years	Long-Term= 5 years or greater

Timeline:	Short Term $= 1$ to 5 years	Long-Term= 5 years or grea
	OG = On-going program	DOF = Depending on funding



Municipality(ies):	Action	
Bethel Township	Increase visibility at the intersection of State Route 643 and Spring Road in Bethel Township.	
Action Number:		
FC-23		
Location (address, lat/long)	State Route 643 and Spring Rd	
Mitigation Technique	SIP	
Category		
Hazard(s) Addressed	Transportation Accident	
Priority (High, Medium,	Low	
Low)		
Estimated Cost	Medium	
Potential Funding Streams	FEMA HMGP and PDM, State, County, Township	
Timeline	Short Term	
Lead Agency/Department	Bethel Township	
Support Agency(ies)/	County Planning, PennDOT	
Department (s)		
Project Point of Contact		
Name	Ray Powell	
Title	Chairman	
Agency/Department	Bethel Township	
Phone	717-294-6583	
E-mail	betheltwp@frontiernet.net	

- <u>Local Plans and Regulations (LPR)</u> These actions include government authorities, policies or codes that influence the way land and buildings are being developed and built.
- <u>Structure and Infrastructure Project (SIP)</u> These actions involve (1) modifying existing structures and infrastructure to protect them from a hazard, or (2) removing them from a hazard area. This could apply to public or private structures as well as critical facilities and infrastructure. This type of action also includes projects to construct manmade structures to reduce the impact of hazards.
- <u>Natural Systems Protection (NSP)</u> These are actions that minimize damage and losses, and also preserve or restore the functions of natural systems.
- <u>Education and Awareness Programs (EAP)</u> These are actions to inform and educate citizens, elected officials, and property owners about hazards and potential ways to mitigate them. These actions may also include participation in national programs, such as StormReady and Firewise Communities.

Costs:

If an estimated cost is known, please provide or use the following ranges: $Low = \langle \$10,000$ Medium = \$10,000 to \$100,000 $High = \rangle \$100,000$

Low	Possible to fund under existing existing on-going program.	g budget. Project is part of, or can be part of, an
Medium	Could budget for under existin	ng work plan, but would require a
	project would have to be spread	t or a budget amendment, or the cost of the add over multiple years.
High	Would require an increase in revenue via an alternative source (i.e., bonds, grants, fee increases) to implement. Existing funding levels are not adequate to cover the costs of the proposed project.	
neline:	Short Term = 1 to 5 years	Long-Term= 5 years or greater

Timeline:	Short Term $= 1$ to 5 years	Long-Term= 5 years or grea
	OG = On-going program	DOF = Depending on funding



Municipality(ies):	Action	
Bethel Township	Increase visibility at the intersection of Stoney Break Road and Black Oak Road in Bethel Township.	
Action Number:	1	
FC-24		
Location (address, lat/long)	Intersection of Stoney Break Rd and Black Oak Rd	
Mitigation Technique Category	SIP	
Hazard(s) Addressed	Transportation Accident	
Priority (High, Medium, Low)	Low	
Estimated Cost	Medium	
Potential Funding Streams	FEMA HMGP and PDM, State, County, Township	
Timeline	Short Term	
Lead Agency/Department	Bethel Township	
Support Agency(ies)/ Department(s)	County Planning	
Project Point of Contact		
Name	Ray Powell	
Title	Chairman	
Agency/Department	Bethel Township	
Phone	717-294-6583	
E-mail	betheltwp@frontiernet.net	



- <u>Local Plans and Regulations (LPR)</u> These actions include government authorities, policies or codes that influence the way land and buildings are being developed and built.
- <u>Structure and Infrastructure Project (SIP)</u> These actions involve (1) modifying existing structures and infrastructure to protect them from a hazard, or (2) removing them from a hazard area. This could apply to public or private structures as well as critical facilities and infrastructure. This type of action also includes projects to construct manmade structures to reduce the impact of hazards.
- <u>Natural Systems Protection (NSP)</u> These are actions that minimize damage and losses, and also preserve or restore the functions of natural systems.
- <u>Education and Awareness Programs (EAP)</u> These are actions to inform and educate citizens, elected officials, and property owners about hazards and potential ways to mitigate them. These actions may also include participation in national programs, such as StormReady and Firewise Communities.

Costs:

If an estimated cost is known, please provide or use the following ranges: $Low = \langle \$10,000$ Medium = \$10,000 to \$100,000 $High = \rangle \$100,000$

Low	Possible to fund under existing existing on-going program.	g budget. Project is part of, or can be part of, an
Medium	Could budget for under existing work plan, but would require a	
	reapportionment of the budge project would have to be sprea	t or a budget amendment, or the cost of the add over multiple years.
High	Would require an increase in revenue via an alternative source (i.e., bonds, grants, fee increases) to implement. Existing funding levels are not adequate a cover the costs of the proposed project.	
neline:	Short Term = 1 to 5 years	Long-Term= 5 years or greater

Timeline:	Short Term $= 1$ to 5 years	Long-Term= 5 years or grea
	OG = On-going program	DOF = Depending on funding



Municipality(ies):	Action	
Bethel Township	Increase visibility at the intersection of Buck Valley Road and Mays Chapel Road in Bethel Township.	
Action Number:		
FC-25		
Location (address, lat/long)	Intersection of Buck Valley Road and Mays Chapel Road	
Mitigation Technique	SIP	
Category		
Hazard(s) Addressed	Transportation Accident	
Priority (High, Medium,	Low	
Low)		
Estimated Cost	Medium	
Potential Funding Streams	FEMA HMGP and PDM, State, County, Township	
Timeline	Short Term	
Lead Agency/Department	Bethel Township	
Support Agency(ies)/	County Planning	
Department(s)		
Project Point of Contact		
Name	Ray Powell	
Title	Chairman	
Agency/Department	Bethel Township	
Phone	717-294-6583	
E-mail	betheltwp@frontiernet.net	

- <u>Local Plans and Regulations (LPR)</u> These actions include government authorities, policies or codes that influence the way land and buildings are being developed and built.
- <u>Structure and Infrastructure Project (SIP)</u> These actions involve (1) modifying existing structures and infrastructure to protect them from a hazard, or (2) removing them from a hazard area. This could apply to public or private structures as well as critical facilities and infrastructure. This type of action also includes projects to construct manmade structures to reduce the impact of hazards.
- <u>Natural Systems Protection (NSP)</u> These are actions that minimize damage and losses, and also preserve or restore the functions of natural systems.
- <u>Education and Awareness Programs (EAP)</u> These are actions to inform and educate citizens, elected officials, and property owners about hazards and potential ways to mitigate them. These actions may also include participation in national programs, such as StormReady and Firewise Communities.

Costs:

If an estimated cost is known, please provide or use the following ranges: $Low = \langle \$10,000$ Medium = \$10,000 to \$100,000 High = $\rangle \$100,000$

Low	Possible to fund under existing existing on-going program.	g budget. Project is part of, or can be part of, an
Medium	Could budget for under existin	ng work plan, but would require a
	reapportionment of the budge project would have to be sprea	t or a budget amendment, or the cost of the address of or a budget amendment, or the cost of the
High	Would require an increase in	revenue via an alternative source (i.e., bonds, ment. Existing funding levels are not adequate to
neline:	Short Term = 1 to 5 years	Long-Term= 5 years or greater

Timeline:	Short Term $= 1$ to 5 years	Long-Term= 5 years or grea
	OG = On-going program	DOF = Depending on funding



Municipality(ies):	Action	
Fulton County, Ayr	Comply with floodplain ordinance regulations by continuing	
Township, Belfast Township,	to obtain information on existing and proposed new structures	
Bethel Township, Brush	in the areas with the highest relative vulnerability to	
Creek Township, Dublin	determine the best property protection methods. The	
Township, Licking Creek	following information should be obtained:	
Township, McConnellsburg	Lowest-floor elevation	
Borough, Taylor Township,	• Number of stories	
Thompson Township, Todd	• Presence of a basement	
Township, Union Township,	• Market and/or replacement value	
Wells Township		
Action Number:	The County and Fulton County Conservation District will	
FC-26	support municipalities and provide training/education for	
	floodplain managers, as needed.	
	Countywide	
Location (address, lat/long)	Countywide	
Mitigation Technique	EAP, SIP	
Category		
Hazard(s) Addressed	All	
Priority (High, Medium,	Low	
Low)		
Estimated Cost	Medium	
Potential Funding Streams	FEMA HMGP PDM, and FMA; State; County; Municipal	
Timeline	OG	
Lead Agency/Department	County Planning, Municipalities	
Support Agency(ies)/	County EMA/9-1-1, Fulton County Conservation District	
Department (s)		
Project Point of Contact		
Name	Mary K. Seville	
Title	Director	
Agency/Department	Fulton County Planning Commission	
Phone	717-485-3717	
E-mail	mkseville@co.fulton.pa.us	

- <u>Local Plans and Regulations (LPR)</u> These actions include government authorities, policies or codes that influence the way land and buildings are being developed and built.
- <u>Structure and Infrastructure Project (SIP)</u> These actions involve (1) modifying existing structures and infrastructure to protect them from a hazard, or (2) removing them from a hazard area. This could apply to public or private structures as well as critical facilities and infrastructure. This type of action also includes projects to construct manmade structures to reduce the impact of hazards.
- <u>Natural Systems Protection (NSP)</u> These are actions that minimize damage and losses, and also preserve or restore the functions of natural systems.
- <u>Education and Awareness Programs (EAP)</u> These are actions to inform and educate citizens, elected officials, and property owners about hazards and potential ways to mitigate them. These actions may also include participation in national programs, such as StormReady and Firewise Communities.

Costs:

If an estimated cost is known, please provide or use the following ranges: $Low = \langle \$10,000$ Medium = \$10,000 to \$100,000 High = $\rangle \$100,000$

Low	Possible to fund under existing existing on-going program.	g budget. Project is part of, or can be part of, an
Medium	Could budget for under existin	ng work plan, but would require a
	reapportionment of the budge project would have to be sprea	t or a budget amendment, or the cost of the address of or a budget amendment, or the cost of the
High	Would require an increase in	revenue via an alternative source (i.e., bonds, ment. Existing funding levels are not adequate to
neline:	Short Term = 1 to 5 years	Long-Term= 5 years or greater

Timeline:	Short Term $= 1$ to 5 years	Long-Term= 5 years or grea
	OG = On-going program	DOF = Depending on funding



Municipality(ies):	Action
Fulton County, Ayr Township, Belfast Township, Bethel Township, Brush Creek Township, Dublin Township, Licking Creek Township, McConnellsburg Borough, Taylor Township, Thompson Township, Todd Township, Union Township, Wells Township Action Number: FC-27	Comply with floodplain ordinance regulations by continuing to obtain information for all existing and proposed new structures in the 1% chance floodplain to determine the best property protection methods to promote with individual property owners. The County and Fulton County Conservation District will support municipalities and provide training/education for floodplain managers, as needed.
Location (address, lat/long)	Countywide
Mitigation Technique Category	EAP, SIP
Hazard(s) Addressed	Flood
Priority (High, Medium, Low)	Low
Estimated Cost	Medium
Potential Funding Streams	FEMA HMGP, PDM, and FMA; State; County; Municipal
Timeline	OG
Lead Agency/Department	County Planning, Municipalities
Support Agency(ies)/ Department(s)	County EMA/9-1-1, Fulton County Conservation District
Project Point of Contact	
Name	Mary K. Seville
Title	Director
Agency/Department	Fulton County Planning Commission
Phone	717-485-3717
E-mail	mkseville@co.fulton.pa.us

- <u>Local Plans and Regulations (LPR)</u> These actions include government authorities, policies or codes that influence the way land and buildings are being developed and built.
- <u>Structure and Infrastructure Project (SIP)</u> These actions involve (1) modifying existing structures and infrastructure to protect them from a hazard, or (2) removing them from a hazard area. This could apply to public or private structures as well as critical facilities and infrastructure. This type of action also includes projects to construct manmade structures to reduce the impact of hazards.
- <u>Natural Systems Protection (NSP)</u> These are actions that minimize damage and losses, and also preserve or restore the functions of natural systems.
- <u>Education and Awareness Programs (EAP)</u> These are actions to inform and educate citizens, elected officials, and property owners about hazards and potential ways to mitigate them. These actions may also include participation in national programs, such as StormReady and Firewise Communities.

Costs:

If an estimated cost is known, please provide or use the following ranges: $Low = \langle \$10,000$ Medium = \$10,000 to \$100,000 High = $\rangle \$100,000$

Low	Possible to fund under existing existing on-going program.	g budget. Project is part of, or can be part of, an
Medium	Could budget for under existin	ng work plan, but would require a
	reapportionment of the budge project would have to be sprea	t or a budget amendment, or the cost of the address of or a budget amendment, or the cost of the
High	Would require an increase in	revenue via an alternative source (i.e., bonds, ment. Existing funding levels are not adequate to
neline:	Short Term = 1 to 5 years	Long-Term= 5 years or greater

Timeline:	Short Term $= 1$ to 5 years	Long-Term= 5 years or grea
	OG = On-going program	DOF = Depending on funding



Municipality(ies):	Action
Fulton County, Ayr Township, Belfast Township, Bethel Township, Brush Creek Township, Dublin Township, Licking Creek Township, McConnellsburg Borough, Taylor Township, Thompson Township, Todd Township, Union Township, Wells Township Action Number:	Comply with floodplain ordinance and building code regulations by requiring anchor straps and improved roofing shingles on new and existing manufactured homes and residences of the County. The County and Fulton County Conservation District will support municipalities and provide training/education for floodplain managers, as needed.
FC-28	
Location (address, lat/long)	Countywide
Mitigation Technique Category	SIP
Hazard(s) Addressed	All
Priority (High, Medium, Low)	Low
Estimated Cost	Medium
Potential Funding Streams	FEMA HMGP and PDM, State, County, Township
Timeline	Short Term
Lead Agency/Department	County Planning, Municipalities
Support Agency(ies)/ Department(s)	County EMA/9-1-1, Fulton County Conservation District
Project Point of Contact	
Name	Mary K. Seville
Title	Director
Agency/Department	Fulton County Planning Commission
Phone	717-485-3717
E-mail	mkseville@co.fulton.pa.us

- <u>Local Plans and Regulations (LPR)</u> These actions include government authorities, policies or codes that influence the way land and buildings are being developed and built.
- <u>Structure and Infrastructure Project (SIP)</u> These actions involve (1) modifying existing structures and infrastructure to protect them from a hazard, or (2) removing them from a hazard area. This could apply to public or private structures as well as critical facilities and infrastructure. This type of action also includes projects to construct manmade structures to reduce the impact of hazards.
- <u>Natural Systems Protection (NSP)</u> These are actions that minimize damage and losses, and also preserve or restore the functions of natural systems.
- <u>Education and Awareness Programs (EAP)</u> These are actions to inform and educate citizens, elected officials, and property owners about hazards and potential ways to mitigate them. These actions may also include participation in national programs, such as StormReady and Firewise Communities.

Costs:

If an estimated cost is known, please provide or use the following ranges: $Low = \langle \$10,000$ Medium = \$10,000 to \$100,000 High = $\rangle \$100,000$

Low	Possible to fund under existing existing on-going program.	g budget. Project is part of, or can be part of, an
Medium	Could budget for under existin	ng work plan, but would require a
	reapportionment of the budge project would have to be sprea	t or a budget amendment, or the cost of the address of or a budget amendment, or the cost of the
High	Would require an increase in	revenue via an alternative source (i.e., bonds, ment. Existing funding levels are not adequate to
neline:	Short Term = 1 to 5 years	Long-Term= 5 years or greater

Timeline:	Short Term $= 1$ to 5 years	Long-Term= 5 years or grea
	OG = On-going program	DOF = Depending on funding



Municipality(ies):	Action	
Fulton County, Ayr Fulton County, Ayr Township, Belfast Township, Bethel Township, Brush Creek Township, Dublin Township, Licking Creek Township, McConnellsburg Borough, Taylor Township, Thompson Township, Todd Township, Union Township, Wells Township Action Number: FC-29	Establish a Firewise Program in the County, especially around the Meadow Grounds Lake, Cowans Gap State Park, and Breezewood Park. Part of this initiative could include visual development of impacted areas, public service announcements, and educational outreach to farmers, hunters, campers, hikers, school children, and homeowners in the Wildland-Urban Interface.	
Location (address, lat/long)	Countywide, but focused around the Wildland-Urban Interface, along with Meadow Grounds Lake, Cowans Gap State Park, and Breezewood Park	
Mitigation Technique Category	EAP	
Hazard(s) Addressed	Wildfire	
Priority (High, Medium, Low)	Low	
Estimated Cost	Low	
Potential Funding Streams	FEMA HMGP and PDM, State, County, Township	
Timeline	Short Term	
Lead Agency/Department	County Planning	
Support Agency(ies)/ Department(s)	County EMA/9-1-1, Individual response organizations (Fire Departments	
Project Point of Contact		
Name	Mary K. Seville	
Title	Director	
Agency/Department	Fulton County Planning Commission	
Phone Email	717-485-3717	
E-mail	mkseville@co.fulton.pa.us	

- <u>Local Plans and Regulations (LPR)</u> These actions include government authorities, policies or codes that influence the way land and buildings are being developed and built.
- <u>Structure and Infrastructure Project (SIP)</u> These actions involve (1) modifying existing structures and infrastructure to protect them from a hazard, or (2) removing them from a hazard area. This could apply to public or private structures as well as critical facilities and infrastructure. This type of action also includes projects to construct manmade structures to reduce the impact of hazards.
- <u>Natural Systems Protection (NSP)</u> These are actions that minimize damage and losses, and also preserve or restore the functions of natural systems.
- <u>Education and Awareness Programs (EAP)</u> These are actions to inform and educate citizens, elected officials, and property owners about hazards and potential ways to mitigate them. These actions may also include participation in national programs, such as StormReady and Firewise Communities.

Costs:

If an estimated cost is known, please provide or use the following ranges: $Low = \langle \$10,000$ Medium = \$10,000 to \$100,000 High = $\rangle \$100,000$

Low	Possible to fund under existing existing on-going program.	g budget. Project is part of, or can be part of, an
Medium	Could budget for under existin	ng work plan, but would require a
	reapportionment of the budge project would have to be sprea	t or a budget amendment, or the cost of the address of or a budget amendment, or the cost of the
High	Would require an increase in	revenue via an alternative source (i.e., bonds, ment. Existing funding levels are not adequate to
neline:	Short Term = 1 to 5 years	Long-Term= 5 years or greater

Timeline:	Short Term $= 1$ to 5 years	Long-Term= 5 years or grea
	OG = On-going program	DOF = Depending on funding



Municipality(ies):	Action	
Fulton County, Ayr	Identify and apply for funding to enhance the County's radio	
Township, Belfast Township,	system.	
Bethel Township, Brush		
Creek Township, Dublin		
Township, Licking Creek		
Township, McConnellsburg		
Borough, Taylor Township, Thompson Township, Todd		
Township, Union Township,		
Wells Township		
Action Number:		
FC-30		
Location (address, lat/long)	Countywide	
Mitigation Technique	SIP	
Category		
Hazard(s) Addressed	All	
Priority (High, Medium,	Medium	
Low)		
Estimated Cost	Medium	
Potential Funding Streams	FEMA HMGP and PDM, State, County, Township	
Timeline	Short Term	
Lead Agency/Department	County Planning	
Support Agency(ies)/	County EMA/9-1-1	
Department(s)		
Project Point of Contact		
Name	Mary K. Seville	
Title	Director	
Agency/Department	Fulton County Planning Commission	
Phone	717-485-3717	
E-mail	mkseville@co.fulton.pa.us	

- <u>Local Plans and Regulations (LPR)</u> These actions include government authorities, policies or codes that influence the way land and buildings are being developed and built.
- <u>Structure and Infrastructure Project (SIP)</u> These actions involve (1) modifying existing structures and infrastructure to protect them from a hazard, or (2) removing them from a hazard area. This could apply to public or private structures as well as critical facilities and infrastructure. This type of action also includes projects to construct manmade structures to reduce the impact of hazards.
- <u>Natural Systems Protection (NSP)</u> These are actions that minimize damage and losses, and also preserve or restore the functions of natural systems.
- <u>Education and Awareness Programs (EAP)</u> These are actions to inform and educate citizens, elected officials, and property owners about hazards and potential ways to mitigate them. These actions may also include participation in national programs, such as StormReady and Firewise Communities.

Costs:

If an estimated cost is known, please provide or use the following ranges: $Low = \langle \$10,000$ Medium = \$10,000 to \$100,000 High = $\rangle \$100,000$

Low	Possible to fund under existing existing on-going program.	g budget. Project is part of, or can be part of, an
Medium	Could budget for under existin	ng work plan, but would require a
	reapportionment of the budge project would have to be sprea	t or a budget amendment, or the cost of the address of or a budget amendment, or the cost of the
High	Would require an increase in	revenue via an alternative source (i.e., bonds, ment. Existing funding levels are not adequate to
neline:	Short Term = 1 to 5 years	Long-Term= 5 years or greater

Timeline:	Short Term $= 1$ to 5 years	Long-Term= 5 years or grea
	OG = On-going program	DOF = Depending on funding



Municipality(ies):	Action	
Fulton County, Ayr	Identify and apply for funding to upgrade emergency	
Township, Belfast Township,	responders' radio equipment.	
Bethel Township, Brush		
Creek Township, Dublin		
Township, Licking Creek		
Township, McConnellsburg		
Borough, Taylor Township,		
Thompson Township, Todd Township, Union Township,		
Wells Township		
Action Number:		
FC-31		
Location (address, lat/long)	Countywide	
Mitigation Technique	SIP	
Category		
Hazard(s) Addressed	All	
	Low	
Priority (High, Medium, Low)		
,	Mallana	
Estimated Cost	Medium	
Potential Funding Streams	FEMA, State, County, Municipal	
Timeline	Short Term	
Lead Agency/Department	Individual response organizations (fire departments)	
Support Agency(ies)/	N/A	
Department(s)		
Project Point of Contact		
Name	Mary K. Seville	
Title	Director	
Agency/Department	Fulton County Planning Commission	
Phone	717-485-3717	
E-mail	mkseville@co.fulton.pa.us	

- <u>Local Plans and Regulations (LPR)</u> These actions include government authorities, policies or codes that influence the way land and buildings are being developed and built.
- <u>Structure and Infrastructure Project (SIP)</u> These actions involve (1) modifying existing structures and infrastructure to protect them from a hazard, or (2) removing them from a hazard area. This could apply to public or private structures as well as critical facilities and infrastructure. This type of action also includes projects to construct manmade structures to reduce the impact of hazards.
- <u>Natural Systems Protection (NSP)</u> These are actions that minimize damage and losses, and also preserve or restore the functions of natural systems.
- <u>Education and Awareness Programs (EAP)</u> These are actions to inform and educate citizens, elected officials, and property owners about hazards and potential ways to mitigate them. These actions may also include participation in national programs, such as StormReady and Firewise Communities.

Costs:

If an estimated cost is known, please provide or use the following ranges: $Low = \langle \$10,000$ Medium = \$10,000 to \$100,000 $High = \rangle \$100,000$

Low	Possible to fund under existing existing on-going program.	g budget. Project is part of, or can be part of, an
Medium	Could budget for under existin	ng work plan, but would require a
	reapportionment of the budge project would have to be sprea	t or a budget amendment, or the cost of the address of or a budget amendment, or the cost of the
High	Would require an increase in	revenue via an alternative source (i.e., bonds, ment. Existing funding levels are not adequate to
neline:	Short Term = 1 to 5 years	Long-Term= 5 years or greater

Timeline:	Short Term $= 1$ to 5 years	Long-Term= 5 years or grea
	OG = On-going program	DOF = Depending on funding



Municipality(ies):	Action	
Fulton County, Ayr	Install dry hydrant locations along PA-655 to assist the	
Township, Belfast Township,	Needmore Fire Company.	
Bethel Township, Brush		
Creek Township, Dublin		
Township, Licking Creek		
Township, McConnellsburg		
Borough, Taylor Township,		
Thompson Township, Todd		
Township, Union Township,		
Wells Township Action Number:		
FC-32		
Location (address, lat/long)	PA-655	
Location (dadress, tat/tong)		
Mitigation Technique	SIP	
Category		
Hazard(s) Addressed	Wildfire	
Priority (High, Medium,	Low	
Low)		
Estimated Cost	Medium	
Potential Funding Streams	FEMA HMGP and PDM, State, County, Township	
Timeline	Short Term	
Lead Agency/Department	County Planning	
Support Agency(ies)/	Needmore Fire Company, Belfast Township	
Department (s)		
Project Point of Contact		
Name	Mary K. Seville	
Title	Director	
Agency/Department	Fulton County Planning Commission	
Phone	717-485-3717	
E-mail	mkseville@co.fulton.pa.us	

- <u>Local Plans and Regulations (LPR)</u> These actions include government authorities, policies or codes that influence the way land and buildings are being developed and built.
- <u>Structure and Infrastructure Project (SIP)</u> These actions involve (1) modifying existing structures and infrastructure to protect them from a hazard, or (2) removing them from a hazard area. This could apply to public or private structures as well as critical facilities and infrastructure. This type of action also includes projects to construct manmade structures to reduce the impact of hazards.
- <u>Natural Systems Protection (NSP)</u> These are actions that minimize damage and losses, and also preserve or restore the functions of natural systems.
- <u>Education and Awareness Programs (EAP)</u> These are actions to inform and educate citizens, elected officials, and property owners about hazards and potential ways to mitigate them. These actions may also include participation in national programs, such as StormReady and Firewise Communities.

Costs:

If an estimated cost is known, please provide or use the following ranges: $Low = \langle \$10,000$ Medium = \$10,000 to \$100,000 $High = \rangle \$100,000$

Low	Possible to fund under existing existing on-going program.	g budget. Project is part of, or can be part of, an
Medium	Could budget for under existin	ng work plan, but would require a
	reapportionment of the budge project would have to be sprea	t or a budget amendment, or the cost of the address of or a budget amendment, or the cost of the
High	Would require an increase in	revenue via an alternative source (i.e., bonds, ment. Existing funding levels are not adequate to
neline:	Short Term = 1 to 5 years	Long-Term= 5 years or greater

Timeline:	Short Term $= 1$ to 5 years	Long-Term= 5 years or grea
	OG = On-going program	DOF = Depending on funding



Municipality(ies):	Action	
Fulton County, Ayr Township, Belfast Township, Bethel Township, Brush Creek Township, Dublin Township, Licking Creek Township, McConnellsburg Borough, Taylor Township, Thompson Township, Todd Township, Union Township, Wells Township Action Number:	Protect natural wetlands that may absorb floodwaters. The benefits of this action would be described in other collateral developed for related initiatives.	
FC-33		
Location (address, lat/long)	Countywide	
Mitigation Technique Category	NSP	
Hazard(s) Addressed	Flood	
Priority (High, Medium, Low)	Low	
Estimated Cost	Medium	
Potential Funding Streams	FEMA HMGP and PDM, State, County, Township	
Timeline	OG	
Lead Agency/Department	County Planning	
Support Agency(ies)/ Department(s)	Fulton County Conservation District, County EMA/9-1-1	
Project Point of Contact		
Name	Mary K. Seville	
Title	Director	
Agency/Department	Fulton County Planning Commission	
Phone	717-485-3717	
E-mail	mkseville@co.fulton.pa.us	

- <u>Local Plans and Regulations (LPR)</u> These actions include government authorities, policies or codes that influence the way land and buildings are being developed and built.
- <u>Structure and Infrastructure Project (SIP)</u> These actions involve (1) modifying existing structures and infrastructure to protect them from a hazard, or (2) removing them from a hazard area. This could apply to public or private structures as well as critical facilities and infrastructure. This type of action also includes projects to construct manmade structures to reduce the impact of hazards.
- <u>Natural Systems Protection (NSP)</u> These are actions that minimize damage and losses, and also preserve or restore the functions of natural systems.
- <u>Education and Awareness Programs (EAP)</u> These are actions to inform and educate citizens, elected officials, and property owners about hazards and potential ways to mitigate them. These actions may also include participation in national programs, such as StormReady and Firewise Communities.

Costs:

If an estimated cost is known, please provide or use the following ranges: $Low = \langle \$10,000$ Medium = \$10,000 to \$100,000 $High = \rangle \$100,000$

Low	Possible to fund under existing existing on-going program.	g budget. Project is part of, or can be part of, an
Medium	Could budget for under existin	ng work plan, but would require a
	reapportionment of the budge project would have to be sprea	t or a budget amendment, or the cost of the address of or a budget amendment, or the cost of the
High	Would require an increase in	revenue via an alternative source (i.e., bonds, ment. Existing funding levels are not adequate to
neline:	Short Term = 1 to 5 years	Long-Term= 5 years or greater

Timeline:	Short Term $= 1$ to 5 years	Long-Term= 5 years or grea
	OG = On-going program	DOF = Depending on funding



Municipality(ies):	Action
Fulton County, Ayr	Implement programs deemed necessary by the Conservation
Township, Belfast Township,	District.
Bethel Township, Brush	
Creek Township, Dublin	
Township, Licking Creek	
Township, McConnellsburg	
Borough, Taylor Township,	
Thompson Township, Todd	
Township, Union Township,	
Wells Township	
Action Number:	
FC-34	
	Countywide
Location (address, lat/long)	Countywide
Mitigation Technique	NSP
Category	
Hazard(s) Addressed	All
	Low
Priority (High, Medium,	LOW
Low)	
Estimated Cost	Medium
Potential Funding Streams	FEMA HMGP and PDM (Dependent on Program), State,
	County, Municipal
Timeline	OG
Lead Agency/Department	County Planning
Support Agency(ies)/	Fulton County Conservation District, County EMA/9-1-1
Department(s)	
	Project Point of Contact
Name	Mary K. Seville
Title	Director
Agency/Department	Fulton County Planning Commission
Phone	717-485-3717
E-mail	mkseville@co.fulton.pa.us

- <u>Local Plans and Regulations (LPR)</u> These actions include government authorities, policies or codes that influence the way land and buildings are being developed and built.
- <u>Structure and Infrastructure Project (SIP)</u> These actions involve (1) modifying existing structures and infrastructure to protect them from a hazard, or (2) removing them from a hazard area. This could apply to public or private structures as well as critical facilities and infrastructure. This type of action also includes projects to construct manmade structures to reduce the impact of hazards.
- <u>Natural Systems Protection (NSP)</u> These are actions that minimize damage and losses, and also preserve or restore the functions of natural systems.
- <u>Education and Awareness Programs (EAP)</u> These are actions to inform and educate citizens, elected officials, and property owners about hazards and potential ways to mitigate them. These actions may also include participation in national programs, such as StormReady and Firewise Communities.

Costs:

If an estimated cost is known, please provide or use the following ranges: $Low = \langle \$10,000$ Medium = \$10,000 to \$100,000 $High = \rangle \$100,000$

Low	Possible to fund under existing existing on-going program.	g budget. Project is part of, or can be part of, an
Medium	Could budget for under existin	ng work plan, but would require a
	reapportionment of the budge project would have to be sprea	t or a budget amendment, or the cost of the address of or a budget amendment, or the cost of the
High	Would require an increase in	revenue via an alternative source (i.e., bonds, ment. Existing funding levels are not adequate to
neline:	Short Term = 1 to 5 years	Long-Term= 5 years or greater

Timeline:	Short Term $= 1$ to 5 years	Long-Term= 5 years or grea
	OG = On-going program	DOF = Depending on funding



Municipality(ies):	Action	
Fulton County, Ayr Township, Belfast Township, Bethel Township, Brush Creek Township, Dublin Township, Licking Creek Township, McConnellsburg Borough, Taylor Township, Thompson Township, Todd Township, Union Township, Wells Township Action Number: FC-35	Coordinate with the conservation and extension offices to provide education and training to emergency responders, managers, and municipal officials. Topic focuses could include modules from the Emergency Operations Plan, Crisis Communications, volunteer management, and recovery/resilience strategies.	
Location (address, lat/long)	Countywide	
Mitigation Technique Category	NSP, EAP	
Hazard(s) Addressed	All	
Priority (High, Medium, Low)	Low	
Estimated Cost	Low	
Potential Funding Streams	FEMA, State, County, Municipal	
Timeline	OG	
Lead Agency/Department	County Planning	
Support Agency(ies)/ Department(s)	Fulton County Conservation District, County EMA/9-1-1	
Project Point of Contact		
Name	Mary K. Seville	
Title	Director	
Agency/Department	Fulton County Planning Commission	
Phone	717-485-3717	
E-mail	mkseville@co.fulton.pa.us	

- <u>Local Plans and Regulations (LPR)</u> These actions include government authorities, policies or codes that influence the way land and buildings are being developed and built.
- <u>Structure and Infrastructure Project (SIP)</u> These actions involve (1) modifying existing structures and infrastructure to protect them from a hazard, or (2) removing them from a hazard area. This could apply to public or private structures as well as critical facilities and infrastructure. This type of action also includes projects to construct manmade structures to reduce the impact of hazards.
- <u>Natural Systems Protection (NSP)</u> These are actions that minimize damage and losses, and also preserve or restore the functions of natural systems.
- <u>Education and Awareness Programs (EAP)</u> These are actions to inform and educate citizens, elected officials, and property owners about hazards and potential ways to mitigate them. These actions may also include participation in national programs, such as StormReady and Firewise Communities.

Costs:

If an estimated cost is known, please provide or use the following ranges: $Low = \langle \$10,000$ Medium = \$10,000 to \$100,000 $High = \rangle \$100,000$

Low	Possible to fund under existing existing on-going program.	g budget. Project is part of, or can be part of, an
Medium	Could budget for under existin	ng work plan, but would require a
	reapportionment of the budge project would have to be sprea	t or a budget amendment, or the cost of the address of or a budget amendment, or the cost of the
High	Would require an increase in	revenue via an alternative source (i.e., bonds, ment. Existing funding levels are not adequate to
neline:	Short Term = 1 to 5 years	Long-Term= 5 years or greater

Timeline:	Short Term $= 1$ to 5 years	Long-Term= 5 years or grea
	OG = On-going program	DOF = Depending on funding



Municipality(ies):	Action
Fulton County, Ayr Township, Belfast Township, Bethel Township, Brush Creek Township, Dublin Township, Licking Creek Township, McConnellsburg Borough, Taylor Township, Thompson Township, Todd Township, Union Township, Wells Township Action Number: FC-36	Encourage major employers and other facilities to participate in the secondary StormReady programs. Such encouragement could occur through digital and print collateral, personal outreach, and speaking events at local service organizations (e.g., Rotary or Chamber events).
10-50	
Location (address, lat/long)	Countywide
Mitigation Technique Category	EAP, LPR
Hazard(s) Addressed	Flood, Hailstorm, Tornado and Windstorm, Winter Storm
Priority (High, Medium, Low)	Low
Estimated Cost	Low
Potential Funding Streams	FEMA, State, County, Municipal
Timeline	OG
Lead Agency/Department	County Planning
Support Agency(ies)/ Department(s)	County EMA/9-1-1, Municipalities
Project Point of Contact	
Name	Mary K. Seville
Title	Director
Agency/Department	Fulton County Planning Commission
Phone	717-485-3717
E-mail	mkseville@co.fulton.pa.us

- <u>Local Plans and Regulations (LPR)</u> These actions include government authorities, policies or codes that influence the way land and buildings are being developed and built.
- <u>Structure and Infrastructure Project (SIP)</u> These actions involve (1) modifying existing structures and infrastructure to protect them from a hazard, or (2) removing them from a hazard area. This could apply to public or private structures as well as critical facilities and infrastructure. This type of action also includes projects to construct manmade structures to reduce the impact of hazards.
- <u>Natural Systems Protection (NSP)</u> These are actions that minimize damage and losses, and also preserve or restore the functions of natural systems.
- <u>Education and Awareness Programs (EAP)</u> These are actions to inform and educate citizens, elected officials, and property owners about hazards and potential ways to mitigate them. These actions may also include participation in national programs, such as StormReady and Firewise Communities.

Costs:

If an estimated cost is known, please provide or use the following ranges: $Low = \langle \$10,000$ Medium = \$10,000 to \$100,000 $High = \rangle \$100,000$

Low	Possible to fund under existing existing on-going program.	g budget. Project is part of, or can be part of, an
Medium	Could budget for under existin	ng work plan, but would require a
	reapportionment of the budge project would have to be sprea	t or a budget amendment, or the cost of the address of or a budget amendment, or the cost of the
High	Would require an increase in	revenue via an alternative source (i.e., bonds, ment. Existing funding levels are not adequate to
neline:	Short Term = 1 to 5 years	Long-Term= 5 years or greater

Timeline:	Short Term $= 1$ to 5 years	Long-Term= 5 years or grea
	OG = On-going program	DOF = Depending on funding



Municipality(ies):	Action
Fulton County, Ayr Township, Belfast Township, Bethel Township, Brush Creek Township, Dublin	Seek relevant input from all departments during the pre- impact, impact, and post-impact phases of an emergency.
Township, Licking Creek Township, McConnellsburg Borough, Taylor Township, Thompson Township, Todd Township, Union Township,	
Wells Township Action Number:	
FC-37	
Location (address, lat/long)	Countywide
Mitigation Technique Category	EAP, LPR
Hazard(s) Addressed	All
Priority (High, Medium, Low)	Low
Estimated Cost	Low
Potential Funding Streams	County, Municipal
Timeline	OG
Lead Agency/Department	County Planning
Support Agency(ies)/ Department(s)	County EMA/9-1-1, Municipalities
Project Point of Contact	
Name	Mary K. Seville
Title	Director
Agency/Department	Fulton County Planning Commission
Phone E mail	717-485-3717
E-mail	mkseville@co.fulton.pa.us

- <u>Local Plans and Regulations (LPR)</u> These actions include government authorities, policies or codes that influence the way land and buildings are being developed and built.
- <u>Structure and Infrastructure Project (SIP)</u> These actions involve (1) modifying existing structures and infrastructure to protect them from a hazard, or (2) removing them from a hazard area. This could apply to public or private structures as well as critical facilities and infrastructure. This type of action also includes projects to construct manmade structures to reduce the impact of hazards.
- <u>Natural Systems Protection (NSP)</u> These are actions that minimize damage and losses, and also preserve or restore the functions of natural systems.
- <u>Education and Awareness Programs (EAP)</u> These are actions to inform and educate citizens, elected officials, and property owners about hazards and potential ways to mitigate them. These actions may also include participation in national programs, such as StormReady and Firewise Communities.

Costs:

If an estimated cost is known, please provide or use the following ranges: $Low = \langle \$10,000$ Medium = \$10,000 to \$100,000 $High = \rangle \$100,000$

Low	Possible to fund under existing existing on-going program.	g budget. Project is part of, or can be part of, an
Medium	Could budget for under existin	ng work plan, but would require a
	reapportionment of the budge project would have to be sprea	t or a budget amendment, or the cost of the address of or a budget amendment, or the cost of the
High	Would require an increase in	revenue via an alternative source (i.e., bonds, ment. Existing funding levels are not adequate to
neline:	Short Term = 1 to 5 years	Long-Term= 5 years or greater

Timeline:	Short Term $= 1$ to 5 years	Long-Term= 5 years or grea
	OG = On-going program	DOF = Depending on funding



Municipality(ies):	Action
Fulton County, Ayr	Identify and fill gaps in information needed to conduct
Township, Belfast Township,	vulnerability analysis in hazard areas.
Bethel Township, Brush	
Creek Township, Dublin	
Township, Licking Creek	
Township, McConnellsburg	
Borough, Taylor Township,	
Thompson Township, Todd	
Township, Union Township,	
Wells Township	
Action Number:	
FC-38	
	Countywide
Location (address, lat/long)	Countywhee
Mitigation Technique	EAP, LPR
Category	
Hazard(s) Addressed	All
Priority (High, Medium,	Low
Low)	
,	Low
Estimated Cost	
Potential Funding Streams	County, Municipal
Timeline	OG
Lead Agency/Department	County Planning
Support Agency(ies)/	County EMA/9-1-1, Municipalities
Department(s)	
Project Point of Contact	
Name	Mary K. Seville
Title	Director
Agency/Department	Fulton County Planning Commission
Phone	717-485-3717
E-mail	mkseville@co.fulton.pa.us

- <u>Local Plans and Regulations (LPR)</u> These actions include government authorities, policies or codes that influence the way land and buildings are being developed and built.
- <u>Structure and Infrastructure Project (SIP)</u> These actions involve (1) modifying existing structures and infrastructure to protect them from a hazard, or (2) removing them from a hazard area. This could apply to public or private structures as well as critical facilities and infrastructure. This type of action also includes projects to construct manmade structures to reduce the impact of hazards.
- <u>Natural Systems Protection (NSP)</u> These are actions that minimize damage and losses, and also preserve or restore the functions of natural systems.
- <u>Education and Awareness Programs (EAP)</u> These are actions to inform and educate citizens, elected officials, and property owners about hazards and potential ways to mitigate them. These actions may also include participation in national programs, such as StormReady and Firewise Communities.

Costs:

If an estimated cost is known, please provide or use the following ranges: $Low = \langle \$10,000$ Medium = \$10,000 to \$100,000 $High = \rangle \$100,000$

Low	Possible to fund under existing existing on-going program.	g budget. Project is part of, or can be part of, an
Medium	Could budget for under existin	ng work plan, but would require a
	reapportionment of the budge project would have to be sprea	t or a budget amendment, or the cost of the address of or a budget amendment, or the cost of the
High	Would require an increase in	revenue via an alternative source (i.e., bonds, ment. Existing funding levels are not adequate to
neline:	Short Term = 1 to 5 years	Long-Term= 5 years or greater

Timeline:	Short Term $= 1$ to 5 years	Long-Term= 5 years or grea
	OG = On-going program	DOF = Depending on funding



Municipality(ies):	Action
Fulton County, Ayr Township, Belfast Township, Bethel Township, Brush Creek Township, Dublin Township, Licking Creek Township, McConnellsburg Borough, Taylor Township, Thompson Township, Todd Township, Union Township, Wells Township Action Number: FC-39	Evaluate existing road capacity with concern to increased truck and other traffic on local roads, and implement road improvements, as applicable.
Location (address, lat/long)	Countywide (County and municipal roads)
Mitigation Technique Category	SIP
Hazard(s) Addressed	Transportation Accident, Environmental Hazards
Priority (High, Medium, Low)	Medium
Estimated Cost	Low (However, cost of road project maintenance is high)
Potential Funding Streams	County, Municipal (However, federal or state funding needed for road project maintenance and repair work)
Timeline	OG
Lead Agency/Department	County Planning
Support Agency(ies)/ Department(s)	County EMA/9-1-1, Municipalities, PennDOT
	Project Point of Contact
Name	Mary K. Seville
Title	Director
Agency/Department	Fulton County Planning Commission
Phone	717-485-3717
E-mail	mkseville@co.fulton.pa.us



- <u>Local Plans and Regulations (LPR)</u> These actions include government authorities, policies or codes that influence the way land and buildings are being developed and built.
- <u>Structure and Infrastructure Project (SIP)</u> These actions involve (1) modifying existing structures and infrastructure to protect them from a hazard, or (2) removing them from a hazard area. This could apply to public or private structures as well as critical facilities and infrastructure. This type of action also includes projects to construct manmade structures to reduce the impact of hazards.
- <u>Natural Systems Protection (NSP)</u> These are actions that minimize damage and losses, and also preserve or restore the functions of natural systems.
- <u>Education and Awareness Programs (EAP)</u> These are actions to inform and educate citizens, elected officials, and property owners about hazards and potential ways to mitigate them. These actions may also include participation in national programs, such as StormReady and Firewise Communities.

Costs:

If an estimated cost is known, please provide or use the following ranges: $Low = \langle \$10,000$ Medium = \$10,000 to \$100,000 $High = \rangle \$100,000$

Low	Possible to fund under existing existing on-going program.	g budget. Project is part of, or can be part of, an
Medium	Could budget for under existin	ng work plan, but would require a
	reapportionment of the budge project would have to be sprea	t or a budget amendment, or the cost of the address of or a budget amendment, or the cost of the
High	Would require an increase in	revenue via an alternative source (i.e., bonds, ment. Existing funding levels are not adequate to
neline:	Short Term = 1 to 5 years	Long-Term= 5 years or greater

Timeline:	Short Term $= 1$ to 5 years	Long-Term= 5 years or grea
	OG = On-going program	DOF = Depending on funding



Municipality(ies):	Action
Thompson Township	In Thompson Township, upgrade and realign the intersection of Dent Road (T-343) and Timber Ridge Road (S.R. 2005) to
Action Number:	allow for the passage of emergency vehicles.
FC-40	
Location (address, lat/long)	Intersection of Dent Road (T-343) and Timber Ridge Road (S.R. 2005)
Mitigation Technique Category	SIP
Hazard(s) Addressed	Transportation Accident
Priority (High, Medium, Low)	Low
Estimated Cost	Medium
Potential Funding Streams	FEMA HMGP and PDM, State, County, Township
Timeline	Short Term
Lead Agency/Department	Thompson Township
Support Agency(ies)/ Department(s)	County Planning, PennDOT
	Project Point of Contact
Name	Eric Reckner
Title	Coordinator
Agency/Department	Bethel Township
Phone	717-294-3922
E-mail	Cbr189@aol.com



- <u>Local Plans and Regulations (LPR)</u> These actions include government authorities, policies or codes that influence the way land and buildings are being developed and built.
- <u>Structure and Infrastructure Project (SIP)</u> These actions involve (1) modifying existing structures and infrastructure to protect them from a hazard, or (2) removing them from a hazard area. This could apply to public or private structures as well as critical facilities and infrastructure. This type of action also includes projects to construct manmade structures to reduce the impact of hazards.
- <u>Natural Systems Protection (NSP)</u> These are actions that minimize damage and losses, and also preserve or restore the functions of natural systems.
- <u>Education and Awareness Programs (EAP)</u> These are actions to inform and educate citizens, elected officials, and property owners about hazards and potential ways to mitigate them. These actions may also include participation in national programs, such as StormReady and Firewise Communities.

Costs:

If an estimated cost is known, please provide or use the following ranges: $Low = \langle \$10,000$ Medium = \$10,000 to \$100,000 $High = \rangle \$100,000$

Low	Possible to fund under existing existing on-going program.	g budget. Project is part of, or can be part of, an
Medium	Could budget for under existin	ng work plan, but would require a
	reapportionment of the budge project would have to be sprea	t or a budget amendment, or the cost of the address of or a budget amendment, or the cost of the
High	Would require an increase in	revenue via an alternative source (i.e., bonds, ment. Existing funding levels are not adequate to
neline:	Short Term = 1 to 5 years	Long-Term= 5 years or greater

Timeline:	Short Term $= 1$ to 5 years	Long-Term= 5 years or grea
	OG = On-going program	DOF = Depending on funding



Municipality(ies):	Action	
Taylor Township	In Taylor Township, conduct road improvements on Davis Lane (T-423).	
Action Number:		
FC-41		
Location (address, lat/long)	Davis Lane (T-423)	
Mitigation Technique	SIP	
Category		
Hazard(s) Addressed	Transportation Accident	
Priority (High, Medium,	Low	
Low)		
Estimated Cost	Medium	
Potential Funding Streams	FEMA HMGP and PDM, State, County, Township	
Timeline	Short Term	
Lead Agency/Department	Taylor Township	
Support Agency(ies)/	County Planning, PennDOT	
Department (s)		
Project Point of Contact		
Name	Murray Romig	
Title	Roadmaster	
Agency/Department	Union Township	
Phone	814-685-3857	
E-mail	N/A	

- <u>Local Plans and Regulations (LPR)</u> These actions include government authorities, policies or codes that influence the way land and buildings are being developed and built.
- <u>Structure and Infrastructure Project (SIP)</u> These actions involve (1) modifying existing structures and infrastructure to protect them from a hazard, or (2) removing them from a hazard area. This could apply to public or private structures as well as critical facilities and infrastructure. This type of action also includes projects to construct manmade structures to reduce the impact of hazards.
- <u>Natural Systems Protection (NSP)</u> These are actions that minimize damage and losses, and also preserve or restore the functions of natural systems.
- <u>Education and Awareness Programs (EAP)</u> These are actions to inform and educate citizens, elected officials, and property owners about hazards and potential ways to mitigate them. These actions may also include participation in national programs, such as StormReady and Firewise Communities.

Costs:

If an estimated cost is known, please provide or use the following ranges: $Low = \langle \$10,000$ Medium = \$10,000 to \$100,000 $High = \rangle \$100,000$

Low	Possible to fund under existing existing on-going program.	g budget. Project is part of, or can be part of, an
Medium	Could budget for under existin	ng work plan, but would require a
	reapportionment of the budge project would have to be sprea	t or a budget amendment, or the cost of the add over multiple years.
High	Would require an increase in revenue via an alternative source (i.e., bonds, grants, fee increases) to implement. Existing funding levels are not adequate cover the costs of the proposed project.	
neline:	Short Term = 1 to 5 years	Long-Term= 5 years or greater

Timeline:	Short Term $= 1$ to 5 years	Long-Term= 5 years or grea
	OG = On-going program	DOF = Depending on funding



Municipality(ies):	Action		
Taylor Township	In Taylor Township, conduct intersection improvements and cut the bank back at Frick Road and Waterfall Road.		
Action Number:			
FC-42			
Location (address, lat/long)	The intersection of Frick Road and Waterfall Road		
Mitigation Technique	SIP		
Category			
Hazard(s) Addressed	Transportation Accident		
Priority (High, Medium,	Low		
Low)			
Estimated Cost	Medium		
Potential Funding Streams	FEMA HMGP and PDM, State, County, Township		
Timeline	Short Term		
Lead Agency/Department	Taylor Township		
Support Agency(ies)/	County Planning, PennDOT		
Department (s)			
Project Point of Contact			
Name	Murray Romig		
Title	Roadmaster		
Agency/Department	Union Township		
Phone	814-685-3857		
E-mail	N/A		

- <u>Local Plans and Regulations (LPR)</u> These actions include government authorities, policies or codes that influence the way land and buildings are being developed and built.
- <u>Structure and Infrastructure Project (SIP)</u> These actions involve (1) modifying existing structures and infrastructure to protect them from a hazard, or (2) removing them from a hazard area. This could apply to public or private structures as well as critical facilities and infrastructure. This type of action also includes projects to construct manmade structures to reduce the impact of hazards.
- <u>Natural Systems Protection (NSP)</u> These are actions that minimize damage and losses, and also preserve or restore the functions of natural systems.
- <u>Education and Awareness Programs (EAP)</u> These are actions to inform and educate citizens, elected officials, and property owners about hazards and potential ways to mitigate them. These actions may also include participation in national programs, such as StormReady and Firewise Communities.

Costs:

If an estimated cost is known, please provide or use the following ranges: $Low = \langle \$10,000$ Medium = \$10,000 to \$100,000 $High = \rangle \$100,000$

Low	Possible to fund under existing existing on-going program.	g budget. Project is part of, or can be part of, an
Medium	Could budget for under existin	ng work plan, but would require a
	reapportionment of the budge project would have to be sprea	t or a budget amendment, or the cost of the add over multiple years.
High	Would require an increase in revenue via an alternative source (i.e., bonds, grants, fee increases) to implement. Existing funding levels are not adequate cover the costs of the proposed project.	
neline:	Short Term = 1 to 5 years	Long-Term= 5 years or greater

Timeline:	Short Term $= 1$ to 5 years	Long-Term= 5 years or grea
	OG = On-going program	DOF = Depending on funding



Municipality(ies):	Action
Union Township	In Union Township, conduct intersection improvements at Harmonia Road (S.R. 3002) and Lehman Road (T-308).
Action Number:	
FC-43	
Location (address, lat/long)	Intersection of Harmonia Road (S.R. 3002) and Lehman Road (T-308)
Mitigation Technique Category	SIP
Hazard(s) Addressed	Transportation Accident
Priority (High, Medium, Low)	Low
Estimated Cost	Medium
Potential Funding Streams	FEMA HMGP and PDM, State, County, Township
Timeline	Short Term
Lead Agency/Department	Union Township
Support Agency(ies)/ Department(s)	County Planning, PennDOT
	Project Point of Contact
Name	Carolyn M. Wills
Title	Secretary/Treasurer
Agency/Department	Union Township
Phone	717-294-6251
E-mail	Union_township@frontier.com



- <u>Local Plans and Regulations (LPR)</u> These actions include government authorities, policies or codes that influence the way land and buildings are being developed and built.
- <u>Structure and Infrastructure Project (SIP)</u> These actions involve (1) modifying existing structures and infrastructure to protect them from a hazard, or (2) removing them from a hazard area. This could apply to public or private structures as well as critical facilities and infrastructure. This type of action also includes projects to construct manmade structures to reduce the impact of hazards.
- <u>Natural Systems Protection (NSP)</u> These are actions that minimize damage and losses, and also preserve or restore the functions of natural systems.
- <u>Education and Awareness Programs (EAP)</u> These are actions to inform and educate citizens, elected officials, and property owners about hazards and potential ways to mitigate them. These actions may also include participation in national programs, such as StormReady and Firewise Communities.

Costs:

If an estimated cost is known, please provide or use the following ranges: $Low = \langle \$10,000$ Medium = \$10,000 to \$100,000 High = $\rangle \$100,000$

Low	Possible to fund under existing existing on-going program.	g budget. Project is part of, or can be part of, an
Medium	Could budget for under existin	ng work plan, but would require a
	reapportionment of the budge project would have to be sprea	t or a budget amendment, or the cost of the address of or a budget amendment, or the cost of the
High	Would require an increase in	revenue via an alternative source (i.e., bonds, ment. Existing funding levels are not adequate to
neline:	Short Term = 1 to 5 years	Long-Term= 5 years or greater

Timeline:	Short Term $= 1$ to 5 years	Long-Term= 5 years or grea
	OG = On-going program	DOF = Depending on funding



Municipality(ies):	Action
Union Township	In Union Township, conduct intersection improvements at Harmonia Road (S.R. 3002) and Stahle Road (T-314).
Action Number:	
FC-44	
Location (address, lat/long)	Intersection of Harmonia Road (S.R. 3002) and Stahle Road (T-314)
Mitigation Technique Category	SIP
Hazard(s) Addressed	Transportation Accident
Priority (High, Medium, Low)	Low
Estimated Cost	Medium
Potential Funding Streams	FEMA HMGP and PDM, State, County, Township
Timeline	Short Term
Lead Agency/Department	Union Township
Support Agency(ies)/ Department(s)	County Planning, PennDOT
	Project Point of Contact
Name	Carolyn M. Wills
Title	Secretary/Treasurer
Agency/Department	Union Township
Phone	717-294-6251
E-mail	Union_township@frontier.com

- <u>Local Plans and Regulations (LPR)</u> These actions include government authorities, policies or codes that influence the way land and buildings are being developed and built.
- <u>Structure and Infrastructure Project (SIP)</u> These actions involve (1) modifying existing structures and infrastructure to protect them from a hazard, or (2) removing them from a hazard area. This could apply to public or private structures as well as critical facilities and infrastructure. This type of action also includes projects to construct manmade structures to reduce the impact of hazards.
- <u>Natural Systems Protection (NSP)</u> These are actions that minimize damage and losses, and also preserve or restore the functions of natural systems.
- <u>Education and Awareness Programs (EAP)</u> These are actions to inform and educate citizens, elected officials, and property owners about hazards and potential ways to mitigate them. These actions may also include participation in national programs, such as StormReady and Firewise Communities.

Costs:

If an estimated cost is known, please provide or use the following ranges: $Low = \langle \$10,000$ Medium = \$10,000 to \$100,000 High = $\rangle \$100,000$

Low	Possible to fund under existing existing on-going program.	g budget. Project is part of, or can be part of, an
Medium	Could budget for under existin	ng work plan, but would require a
	reapportionment of the budge project would have to be sprea	t or a budget amendment, or the cost of the address of or a budget amendment, or the cost of the
High	Would require an increase in	revenue via an alternative source (i.e., bonds, ment. Existing funding levels are not adequate to
neline:	Short Term = 1 to 5 years	Long-Term= 5 years or greater

Timeline:	Short Term $= 1$ to 5 years	Long-Term= 5 years or grea
	OG = On-going program	DOF = Depending on funding



Municipality(ies):	Action	
Dublin Township	In Dublin Township, conduct intersection improvements at Waterfall Road (S.R. 475) and Battle Ridge Road (T-426).	
Action Number:		
FC-45		
Location (address, lat/long)	The intersection of Frick Road and Battle Ridge Road (T-426)	
Mitigation Technique	SIP	
Category		
Hazard(s) Addressed	Transportation Accident	
Priority (High, Medium,	Low	
Low)		
Estimated Cost	Medium	
Potential Funding Streams	FEMA HMGP and PDM, State, County, Township	
Timeline	Short Term	
Lead Agency/Department	Dublin Township	
Support Agency(ies)/	County Planning, PennDOT	
Department(s)		
Project Point of Contact		
Name	Jeffrey Croft	
Title	Chairman	
Agency/Department	Dublin Township	
Phone	717-491-0676	
E-mail	Jcroft1961@yahoo.com	



- <u>Local Plans and Regulations (LPR)</u> These actions include government authorities, policies or codes that influence the way land and buildings are being developed and built.
- <u>Structure and Infrastructure Project (SIP)</u> These actions involve (1) modifying existing structures and infrastructure to protect them from a hazard, or (2) removing them from a hazard area. This could apply to public or private structures as well as critical facilities and infrastructure. This type of action also includes projects to construct manmade structures to reduce the impact of hazards.
- <u>Natural Systems Protection (NSP)</u> These are actions that minimize damage and losses, and also preserve or restore the functions of natural systems.
- <u>Education and Awareness Programs (EAP)</u> These are actions to inform and educate citizens, elected officials, and property owners about hazards and potential ways to mitigate them. These actions may also include participation in national programs, such as StormReady and Firewise Communities.

Costs:

If an estimated cost is known, please provide or use the following ranges: $Low = \langle \$10,000$ Medium = \$10,000 to \$100,000 High = $\rangle \$100,000$

Low	Possible to fund under existing existing on-going program.	g budget. Project is part of, or can be part of, an
Medium	Could budget for under existin	ng work plan, but would require a
	reapportionment of the budge project would have to be sprea	t or a budget amendment, or the cost of the address of or a budget amendment, or the cost of the
High	Would require an increase in	revenue via an alternative source (i.e., bonds, ment. Existing funding levels are not adequate to
neline:	Short Term = 1 to 5 years	Long-Term= 5 years or greater

Timeline:	Short Term $= 1$ to 5 years	Long-Term= 5 years or grea
	OG = On-going program	DOF = Depending on funding



Municipality(ies):	Action	
Ayr Township	In Ayr Township, identify correction actions on Great Cove Road (S.R. 522) by Whipporwill Lane to alleviate	
Action Number:	transportation accidents and dangerous bus stop conditions to	
FC-46	road curve.	
Location (address, lat/long)	Great Cove Road (S.R. 522) by Whipporwill Lane	
Mitigation Technique Category	SIP	
Hazard(s) Addressed	Transportation Accident	
Priority (High, Medium, Low)	Low	
Estimated Cost	Medium	
Potential Funding Streams	FEMA HMGP and PDM, State, County, Township	
Timeline	Short Term	
Lead Agency/Department	Ayr Township	
Support Agency(ies)/ Department(s)	County Planning, PennDOT	
Project Point of Contact		
Name	Denise Grissinger	
Title	Secretary	
Agency/Department	Ayr Township	
Phone	717-485-4907	
E-mail	drg@pa.net	

- <u>Local Plans and Regulations (LPR)</u> These actions include government authorities, policies or codes that influence the way land and buildings are being developed and built.
- <u>Structure and Infrastructure Project (SIP)</u> These actions involve (1) modifying existing structures and infrastructure to protect them from a hazard, or (2) removing them from a hazard area. This could apply to public or private structures as well as critical facilities and infrastructure. This type of action also includes projects to construct manmade structures to reduce the impact of hazards.
- <u>Natural Systems Protection (NSP)</u> These are actions that minimize damage and losses, and also preserve or restore the functions of natural systems.
- <u>Education and Awareness Programs (EAP)</u> These are actions to inform and educate citizens, elected officials, and property owners about hazards and potential ways to mitigate them. These actions may also include participation in national programs, such as StormReady and Firewise Communities.

Costs:

If an estimated cost is known, please provide or use the following ranges: $Low = \langle \$10,000$ Medium = \$10,000 to \$100,000 High = $\rangle \$100,000$

Low	Possible to fund under existing existing on-going program.	g budget. Project is part of, or can be part of, an
Medium	Could budget for under existin	ng work plan, but would require a
	reapportionment of the budge project would have to be sprea	t or a budget amendment, or the cost of the address of or a budget amendment, or the cost of the
High	Would require an increase in	revenue via an alternative source (i.e., bonds, ment. Existing funding levels are not adequate to
neline:	Short Term = 1 to 5 years	Long-Term= 5 years or greater

Timeline:	Short Term $= 1$ to 5 years	Long-Term= 5 years or grea
	OG = On-going program	DOF = Depending on funding



Municipality(ies):	Action	
Taylor Township	In Taylor Township, identify and coordinate with PennDOT to implement infrastructure improvements to the two state	
Action Number:	bridges along 655 between Waterfall Road and Hustontown.	
FC-47		
Location (address, lat/long)	Two state bridges along 655 between Waterfall Road and Hustontown	
Mitigation Technique Category	SIP	
Hazard(s) Addressed	Transportation Accident, Flood	
Priority (High, Medium, Low)	Low	
Estimated Cost	Medium	
Potential Funding Streams	FEMA HMGP and PDM, State, County, Township	
Timeline	Short Term	
Lead Agency/Department	Taylor Township	
Support Agency(ies)/ Department(s)	County Planning, PennDOT	
Project Point of Contact		
Name	Murray Romig	
Title	Roadmaster	
Agency/Department	Union Township	
Phone	814-685-3857	
E-mail	N/A	

- <u>Local Plans and Regulations (LPR)</u> These actions include government authorities, policies or codes that influence the way land and buildings are being developed and built.
- <u>Structure and Infrastructure Project (SIP)</u> These actions involve (1) modifying existing structures and infrastructure to protect them from a hazard, or (2) removing them from a hazard area. This could apply to public or private structures as well as critical facilities and infrastructure. This type of action also includes projects to construct manmade structures to reduce the impact of hazards.
- <u>Natural Systems Protection (NSP)</u> These are actions that minimize damage and losses, and also preserve or restore the functions of natural systems.
- <u>Education and Awareness Programs (EAP)</u> These are actions to inform and educate citizens, elected officials, and property owners about hazards and potential ways to mitigate them. These actions may also include participation in national programs, such as StormReady and Firewise Communities.

Costs:

If an estimated cost is known, please provide or use the following ranges: $Low = \langle \$10,000$ Medium = \$10,000 to \$100,000 High = $\rangle \$100,000$

Low	Possible to fund under existing existing on-going program.	g budget. Project is part of, or can be part of, an
Medium	Could budget for under existin	ng work plan, but would require a
	reapportionment of the budge project would have to be sprea	t or a budget amendment, or the cost of the address of or a budget amendment, or the cost of the
High		
neline:	Short Term = 1 to 5 years	Long-Term= 5 years or greater

Timeline:	Short Term $= 1$ to 5 years	Long-Term= 5 years or grea
	OG = On-going program	DOF = Depending on funding



Municipality(ies):	Action	
Thompson Township	In Thompson Township, replace the corrugated metal culvert carrying West Orchard Road (T-305) over Ditch Run.	
Action Number:		
FC-48		
Location (address, lat/long)	West Orchard Road (T-305) where it crosses Ditch Run.	
Mitigation Technique	SIP	
Category		
Hazard(s) Addressed	Transportation Accident, Flood	
Priority (High, Medium,	Low	
Low)		
Estimated Cost	Medium	
Potential Funding Streams	FEMA HMGP and PDM, State, County, Township	
Timeline	Short Term	
Lead Agency/Department	Thompson Township	
Support Agency(ies)/	County Planning, PennDOT	
Department (s)		
Project Point of Contact		
Name	Eric Reckner	
Title	Coordinator	
Agency/Department	Bethel Township	
Phone	717-294-3922	
E-mail	Cbr189@aol.com	

- <u>Local Plans and Regulations (LPR)</u> These actions include government authorities, policies or codes that influence the way land and buildings are being developed and built.
- <u>Structure and Infrastructure Project (SIP)</u> These actions involve (1) modifying existing structures and infrastructure to protect them from a hazard, or (2) removing them from a hazard area. This could apply to public or private structures as well as critical facilities and infrastructure. This type of action also includes projects to construct manmade structures to reduce the impact of hazards.
- <u>Natural Systems Protection (NSP)</u> These are actions that minimize damage and losses, and also preserve or restore the functions of natural systems.
- <u>Education and Awareness Programs (EAP)</u> These are actions to inform and educate citizens, elected officials, and property owners about hazards and potential ways to mitigate them. These actions may also include participation in national programs, such as StormReady and Firewise Communities.

Costs:

If an estimated cost is known, please provide or use the following ranges: $Low = \langle \$10,000$ Medium = \$10,000 to \$100,000 High = $\rangle \$100,000$

Low	Possible to fund under existing existing on-going program.	g budget. Project is part of, or can be part of, an
Medium	Could budget for under existin	ng work plan, but would require a
	reapportionment of the budge project would have to be sprea	t or a budget amendment, or the cost of the address of or a budget amendment, or the cost of the
High		
neline:	Short Term = 1 to 5 years	Long-Term= 5 years or greater

Timeline:	Short Term $= 1$ to 5 years	Long-Term= 5 years or grea
	OG = On-going program	DOF = Depending on funding



Municipality(ies):	Action	
Union Township	In Union Township, maintain and upgrade Bridge No. 3 on Zachs Ridge Road (T-330), as needed.	
Action Number:		
FC-49		
Location (address, lat/long)	Intersection of Harmonia Road (S.R. 3002) and Stahle Road (T-314)	
Mitigation Technique Category	SIP	
Hazard(s) Addressed	Transportation Accident, Flood	
Priority (High, Medium, Low)	Low	
Estimated Cost	Medium	
Potential Funding Streams	FEMA HMGP and PDM, State, County, Township	
Timeline	Short Term	
Lead Agency/Department	Union Township	
Support Agency(ies)/ Department(s)	County Planning, PennDOT	
Project Point of Contact		
Name	Carolyn M. Wills	
Title	Secretary/Treasurer	
Agency/Department	Union Township	
Phone	717-294-6251	
E-mail	Union_township@frontier.com	

- <u>Local Plans and Regulations (LPR)</u> These actions include government authorities, policies or codes that influence the way land and buildings are being developed and built.
- <u>Structure and Infrastructure Project (SIP)</u> These actions involve (1) modifying existing structures and infrastructure to protect them from a hazard, or (2) removing them from a hazard area. This could apply to public or private structures as well as critical facilities and infrastructure. This type of action also includes projects to construct manmade structures to reduce the impact of hazards.
- <u>Natural Systems Protection (NSP)</u> These are actions that minimize damage and losses, and also preserve or restore the functions of natural systems.
- <u>Education and Awareness Programs (EAP)</u> These are actions to inform and educate citizens, elected officials, and property owners about hazards and potential ways to mitigate them. These actions may also include participation in national programs, such as StormReady and Firewise Communities.

Costs:

If an estimated cost is known, please provide or use the following ranges: $Low = \langle \$10,000$ Medium = \$10,000 to \$100,000 High = $\rangle \$100,000$

Low	Possible to fund under existing existing on-going program.	g budget. Project is part of, or can be part of, an
Medium	Could budget for under existin	ng work plan, but would require a
	reapportionment of the budge project would have to be sprea	t or a budget amendment, or the cost of the address of or a budget amendment, or the cost of the
High		
neline:	Short Term = 1 to 5 years	Long-Term= 5 years or greater

Timeline:	Short Term $= 1$ to 5 years	Long-Term= 5 years or grea
	OG = On-going program	DOF = Depending on funding

